# **Wisconsin Water Law**

# A Guide to Water Rights and Regulations

Paul G. Kent



## Wisconsin Water Law: A Guide to Water Rights and Regulations

Paul G. Kent

University of Wisconsin-Extension Cooperative Extension University of Wisconsin-Stevens Point

## **Contents**

Foreword, p. vi
Acknowledgments, p. viii
About the author, p. viii

#### Chapter 1

## Water Rights: Definitions, p.1

Classifying Water Resources, p. 1
Natural Streams and Lakes, p. 1
Artificial Streams and Lakes, p. 2
Diffused Surface Water, p. 2
Groundwater, p. 2
Wetlands, p. 3
Navigability, p. 3
Water Boundaries, p.4
Ordinary High Water Mark, p. 4
Meander Lines, p. 5
Bulkhead Lines, p. 5

## Chapter 2

## Public and Private Rights in Surface Waters, p. 9

Public Rights in Surface Waters—the Public Trust Doctrine, p. 9
Development of the Trust Doctrine, p. 9
Scope of the Public Trust, p. 10
Public Access Limitations, p. 10
Private Rights in Surface Waters—Riparian Rights, p. 11
Ownership and Use Rules for Natural and
Artificial Surface Waters, p. 13
Delineating Riparian Lands, p. 14
Changes in Water Boundaries, p. 15
Conveyance of Lake Bed, p. 15

## Chapter 3

#### Regulatory Jurisdiction Over Waters, p. 22

State Regulations, p. 22
Regulatory Authority, p. 22
State Agencies, p. 23
Local Government Regulation, p. 23
Regulatory Authority, p. 23
Types of Local Government, p. 24

Federal Regulations, p. 25
Regulatory Authority, p. 25
Federal Agencies, p. 26
Interstate Compacts and Agreements, p. 26
Native American Authority, p.27

## Chapter 4

## Shoreland and Floodplain Management Issues, p. 34

Agencies Regulating Activities in Shorelands and Floodplains, p. 34 Zoning Restrictions on Shoreland Development, p. 35 Scope of Shoreland Zoning, p. 35 Shoreland Zoning Requirements, p. 36 State Regulation of Shoreland Activities, p. 38 Scope of State Regulations, p. 38 Regulation of Specific Activities, p. 39 Grading on Banks, p. 39 Beach Development, p. 40 Erosion Control and Riprap Placement, p. 40 Boat Shelters and Boathouses, p. 41 Regulation of Floodplain Areas, p. 42 Requirements for Floodplain Zoning, p. 42 Delineation of the Floodplain, p. 43 Floodplain Restrictions, p. 44

## Chapter 5

### Lake and Stream Management Regulations, p. 50

Agencies Regulating Activities in Streams and Lakes, p. 50 Regulations that Apply to the Placement of Structures and Fills in Streams and Lakes, p. 51 General State and Federal Requirements, p.51 Regulation of Specific Structures and Fill Activities Under Chapter 30, p. 53 Piers and Wharfs, p. 53 Pilings and Other Structures, p. 56 Fish and Bird Habitat Structures, p. 56 Water Ski Jumps, p. 57 Fishing Rafts, p. 57 Swimming Rafts, p. 57 Fords and Boat Landings, p. 58 Bridges and Culverts, p. 58 Dredging, Construction and Alteration of Waterways, p. 59 Dredging Requirements, p. 59 Construction and Alteration of Waterways, p. 59

Surface Water Withdrawal, p. 61

Diversions for Irrigation or to Maintain Water Levels, p. 61

Large Scale Diversions, p. 62

Boating Regulations, p. 62

Fish and Aquatic Life Management, p. 63

Regulation of Fishery Resources, p. 63

Aquatic Plant Management, p. 64

# Chapter 6 Dams and Flowages, p. 72

Agencies Regulating Dams, Flowages, and Artificial Ponds, p. 72 Regulations that Apply to the Construction and Operation of Dams, p. 73

General State Law Requirements, p. 73

Special State Provisions for Mill Dams and

Cranberry Dams, p. 74

Federal Law Requirements, p. 75

Public and Private Rights in Flowages, p. 75

Rights of the Dam Owner to Create a Flowage, p. 75

Public and Private Rights to Flowed Lands, p. 76

Removal and Abandonment of Dams, p. 77

Regulatory Restrictions on Dam Removal, p. 77

Private Rights in Maintaining Dams, p. 78

Regulation of Lake Levels, p. 78

#### Chapter 7 Water Drainage, p. 84

Agencies Regulating Water Drainage, p. 84

Private Rights of Drainage, p. 84

Common Law Rights, p. 85

Statutory Rules Governing Drainage, p. 86

Private Drains, p. 86

Road and Railroad Embankments, p. 86

Drainage Obstructions, p. 87

Cranberry Law Provisions, p. 87

Drainage Districts, p. 88

## **Chapter 8**

#### Discharges of Pollutants to Surface Waters, p. 93

Agencies that Regulate Pollutant Discharges to

Surface Waters, p. 93

Regulation of Discharges to Surface Water, p. 94

Persons Required to Obtain a Discharge Permit, p. 94

Discharge Permit Limits, p. 95

WPDES Permit Process, p. 96

Enforcement of Permit Limits, p. 97

Regulation of Discharges to Public Sewers, p. 98
Discharge Permit Limits, p. 98
Operation of a POTW, p.98
Wastewater Treatment Plant Approvals, p. 99
Regulation of Stormwater and Nonpoint Discharges, p. 99
Stormwater Discharge Regulations, p. 99
Regulation of Nonpoint Pollution, p. 101
Common Law Restrictions on Discharges to
Surface Waters, p. 102

#### Chapter 9 Groundwater Law, p. 110

Agencies Regulating Groundwater, p. 110
Groundwater Withdrawal, p. 110
Common Law Restrictions p. 110
Groundwater Withdrawal Regulations, p. 111
Standards that Apply to Groundwater Quality, p. 112
Drinking Water Standards, p. 112
State Groundwater Standards, p. 112
Local Zoning and Wellhead Protection, p. 113
Regulation of Activities to Prevent Contamination, p. 114
Remedies for Contaminated Groundwater, p. 115
Regulatory Responses to Contaminated
Groundwater, p. 115
Well Compensation Program, p. 116

# Chapter 10 Wetland Regulations, p. 122

Agencies Regulating Wetlands, p. 122 Wetland Definitions, p. 123 Federal Regulation Under Section 404, p. 124 Wetlands Regulated Under Section 404, p. 124 Individual and General Permits, p. 124 State Water Quality Certification of Section 404 Permits, p. 126 Federal Regulation of Agricultural Practices in Wetlands, p. 127 Section 404 Provisions, p. 127 Swampbuster Provisions, 128 Local Regulation—Shoreland/Wetland Zoning, p. 129 Scope of Shoreland/Wetland Zoning, p. 129 Implementation of Shoreland/Wetland Zoning Ordinances, p. 129 DNR Review and Approval, p. 131 State Wetland Regulations, p. 131 DNR General Wetlands Policy, p. 131 NR 103—Water Quality Standards for Wetlands, p. 132

#### Chapter 11 Remedies, p. 139

Remedies Available Through Private Lawsuits, p. 139

Property Right Actions, p. 139

Common Law Tort Actions, p. 140

Tort Law Remedies, p. 141

Remedies Available Through Participation in

Permit Proceedings, p. 141

Public Hearings, p. 142

Contested Case Hearing, p. 142

Judicial Review, p. 143

Local Proceedings, p. 144

Enforcement Proceedings, p. 146

#### Index of Key Words, p. 154

#### **Appendices**

Appendix A: Agency Contacts, P. 158

Appendix B: Selected DNR and Extension Publications on

Water Rights and Regulations, p. 165

Appendix C: Bibliography, p. 170

# Table of Wisconsin Regulatory Authorities by Activity, p. 171

Index of Cases, p. 173

Index of Statutes and Regulations, p. 182

## **Foreword**

The definitive work on water law in Wisconsin, *Water-Use Law and Administration in Wisconsin* by Herald Ellis, Jacob Beuscher, Cletis Howard and Jay Peter DeBraal, was published by the University of Wisconsin–Extension in 1970. More abbreviated water law publications have been produced by the Southeast Wisconsin Regional Planning Commission, including *Water Law in Southeastern Wisconsin* in 1965 (revised in 1977), and by the Wisconsin DNR, including the 1971 publication, *A Basic Guide to Water Rights in Wisconsin*. Although these books remain useful references, water law in Wisconsin has been substantially modified and expanded since they were published. Thus, a new compendium of water laws was greatly needed. This volume is not a comprehensive treatise on water law, but it is intended to provide an updated overview of state statutes, administrative rules, and case law on water rights and water regulations.

This book aims to help the user understand the intent and content of water laws in Wisconsin, and procedures and requirements related to their application and administration. As such, it covers common law doctrines, state statutes and rules. For those interested in a more in-depth analysis, extensive footnotes to cases, statutes and other materials are provided with each chapter. The final section of the book provides tables and other reference material.

This book is intended for use by UW–Extension staff, zoning and planning officials, land conservation department and Natural Resource Conservation Service staff, Department of Natural Resources and other state agency water specialists, regional planning staff, municipal officials and advisory staff, as well as lake property owners, business owners, and environmental consultants. Other potential users include legislators, attorneys and staff of statewide non-profit organizations.

An advisory group was formed in 1992 to provide advice on this book's content, format, production, pricing and distribution. Donald Last, a UW–Extension specialist and professor at UW–Stevens Point served as coordinator of the project. Selected advisory committee members also reviewed draft chapters of the book. Members of the advisory group included:

Don Last (Chair) UW–Extension at

**UW-Stevens Point** 

Jim Arts Cooperatives Development

Services

Mike Cain Wisconsin Department of

Natural Resources

Gordon Chesters UW–Madison Water

Resources Center

Mike Dresen UW-Extension lake

management specialist

Kathleen Falk Wisconsin Public Intervenor

Richard Lehmann Attorney at law

Pat Malone Trempealeau County

community resource development agent

Marc Schultz LaCrosse County community

resource development agent

Mark Schumacher Waushara County zoning

administrator

Sherry Steffel Wisconsin Department of

Agriculture, Trade and Consumer Protection

Bruce Webendorfer UW-Extension

**Environmental Resources** 

Center editor

Others consulted before or during production of the book were:

Kurt Bauer, Southeastern Wisconsin Regional Planning Commission; Jerry Chasteen, West Central Regional Planning Commission; Tom Dawson, Wisconsin Public Intervenor; Dennis Fisher, Attorney at Law; Alan Haney, UW–Stevens Point College of Natural Resources; Tom Harnisch, Attorney at Law; Art Harrington, Attorney at Law; Lowell Klessig, UW-Extension; Jim Kurtz, Wisconsin DNR; Bill Lane, Dane County Regional Planning Commission; Bill Lontz, UW–Extension; Scott Minter, UW–Madison Law School; William O'Connor, Attorney at Law; Robin Shepard, UW–Extension; Dave Sprehn, UWEX Community, Natural Resource and Economic Development assistant program leader; and Pat Walsh, UWEX Community, Natural Resource and Economic Development program leader.

#### Disclaimer

Water law, like other areas of environmental law, is a complex and rapidly changing field. This book is not intended to be a substitute for legal advice with respect to the application of any of the rules, regulations or cases discussed in this volume. The author, editors and publisher make no representation or warranty, express or implied, as to the completeness or correctness of the information in this publication and assume no liability of any kind whatsoever resulting from the use of or reliance upon the contents of this book.

## **Acknowledgments**

Funding for this project was provided by the University of Wisconsin–Extension with the assistance of Ayse Somersan, Dean of Cooperative Extension, University of Wisconsin–Extension.

The author and publishers gratefully acknowledge the support and advice provided by the advisory group during this project.

The author wishes to note the continued assistance and guidance provided by Don Last, the chair of the project. The author also gratefully acknowledges the assistance of the staff at Dewitt, Ross & Stevens including Ann Green, Kristin Huotari and Stuart Rosenberg who assisted in research and cite checking, and Judi Boughton, Claudia Butz, Martha Novak and Marjorie Staack who spent many hours in typing, proofreading and document production. The author also wishes to thank his wife, Peggy, and his sons, Christopher and Michael, to whom this volume is dedicated and who provided support and understanding during the many hours spent in its preparation.

## **About the Author**

Paul G. Kentis a 1981 graduate of the University of Wisconsin–Madison Law School. He also holds a public policy and administration master's degree in environmental policy from the University of Wisconsin–Madison. Mr. Kent is a shareholder with the Madison law firm, Dewitt, Ross & Stevens, S.C., where his practice focuses on environmental law issues for businesses, trade associations and local governments. He has co-taught the environmental law course at the UW–Madison Law School since 1989 with Wisconsin Public Intervenor Tom Dawson and has argued cases in state and federal courts, including the Wisconsin and United States Supreme Courts.

#### **CHAPTER 1**

## Water Rights: Definitions

The rules governing water rights vary depending upon the type of water resource. This chapter will answer basic questions about water classification, navigability and water boundaries.

## **Classifying Water Resources**

There are a variety of ways to classify water resources. From a legal perspective, the most common classification scheme involves four basic categories:<sup>1</sup>

- Natural streams and lakes
- Artificial streams and lakes
- Diffused surface water
- Groundwater

Each of these categories and the place of wetlands in this scheme will be described in the following sections.

Other water classifications exist for special purposes. DNR regulations classify surface waters into five water quality categories to regulate discharge of pollutants. These classifications are discussed in Chapter 8. Certain waters are also classified by the type of fishery resource they support.<sup>2</sup>

### Natural Streams and Lakes

A natural stream is a watercourse which has a direction of flow or current. The key characteristics of a watercourse are a defined bed and bank and a regular flow of water.<sup>3</sup>

A watercourse is distinct from diffused surface water which has no bed or bank and is present only on an intermittent basis. A natural watercourse is also distinct from an artificial watercourse such as a ditch or canal. While there are legal distinctions between streams and lakes, there are none between streams, creeks and rivers.

Natural lakes are less well defined under Wisconsin law. Generally, lakes are reasonably permanent bodies of water which, unlike streams, are substantially at rest.<sup>5</sup> Lakes with an inlet and outlet are also considered watercourses, but there is no legal significance between a watercourse lake and a non-watercourse lake.<sup>6</sup> Moreover, the size of the waterbody does not determine its status as a lake, and at this time, there is no legal distinction between lakes and ponds.<sup>7</sup>

The most significant legal distinction between streams and lakes is that the state owns the title to all natural lake beds, while landowners adjacent to streams own the streambeds. (See Chapter 2.) Natural lakes and streams are also classified into navigable and non-navigable waters, which are discussed below.

#### Artificial Streams and Lakes

Artificial streams include drainage ditches and canals. Artificial lakes include flowages and dug ponds. However, a natural stream does not become an artificial body of water by dredging or enlarging the original streambed or by damming the stream to create a flowage.

The law recognizes a distinction between natural and artificial streams and lakes. The most significant distinction is that public rights in artificial streams and lakes may be limited unless the artificial waterbody is connected to a natural stream or lake. (See Chapter 2.)<sup>8</sup>

### **Diffused Surface Water**

Diffused surface waters are waters from natural sources such as precipitation, melting snow or floods which are spread over the ground instead of being confined to a watercourse. Typically, these are waters temporarily contained in depressions or valleys before they evaporate or inflitrate.

If areas which receive diffused surface water do not drain, the area may become a wetland. Diffused surface water and drainage is discussed in Chapter 7; wetlands in Chapter 10.

## Groundwater

Groundwater is the water contained in the ground below the water table. Historically, the law distinguished between underground streams and percolating groundwater. <sup>10</sup> These historical distinctions are not relevant today. <sup>11</sup>

While groundwater is integrally connected to surface water through the hydrogeological system, there are significant legal distinctions between the rights associated with groundwater use and surface water use. (See Chapter 9.)

## Wetlands

Wetlands present a special case. Wetlands are areas where water is at or near the surface with sufficient frequency to support vegetation adapted to saturated soils. Federal and state definitions of wetlands are discussed in Chapter 10.

There are a variety of types of wetlands. Some wetland areas are located near streams or lakes. A wetland area might even be classified as a lake. <sup>13</sup> Other wetland areas are isolated from streams or lakes and arise as a result of diffused surface water or local soil conditions.

Floating bogs are distinct from wetlands. Floating bogs are masses of vegetation which float on surface waters. They are not land and do not prevent the waters on which they float from being considered navigable. When they disintegrate, they may deposit material on the bed that can accumulate over time to form additional shoreland. 15

## **Navigability**

Whether a natural stream or lake is considered navigable has a significant impact on public and private rights. <sup>16</sup> As noted in Chapter 2, the public has greater rights in navigable waters.

Historically, the test of navigability required commercial navigation or the use of waterways to float logs to sawmills.<sup>17</sup> In 1911, the Legislature enacted a statutory definition which considered streams and lakes navigable if they are "navigable in fact for any purpose."<sup>18</sup> The current version of this law is found in Wis. Stat. §30.10 and provides in relevant part:

#### 30.10. Declarations of navigability

- (1) **Lakes.** All lakes wholly or partly within this state which are navigable in fact are declared to be navigable and public waters, and all persons have the same rights therein and thereto as they have in and to any other navigable or public waters.
- (2) Streams. Except as provided under sub. (4)(c), all streams, sloughs, bayous and marsh outlets, which are navigable in fact for any purpose whatsoever, are declared navigable to the extent that no dam, bridge or other obstruction shall be made in or over the same without the permission of the state.

Based on this definition, courts have held that streams are "navigable in fact" if it is possible to float a canoe or small recreational craft at sometime during the year. <sup>19</sup> All that is necessary for a stream to be considered navigable is that it have regularly recurring periods when it is navigable, or that it have navigable periods lasting long enough to be conducive to recreational use. <sup>20</sup>

It should be noted that this definition of navigability is considerably broader than the federal definition. Federal law relies more heavily on historic use of the waterbody for commercial navigation.<sup>21</sup>

However, navigability does not by itself create or enhance public rights in other types of water such as artificial streams and lakes, diffused surface water and wetlands. For example, occasional ponding of diffused surface water does not create public rights in such waters. <sup>22</sup> Similarly, if a person can demonstrate that a lake is artificially created, public rights may be limited regardless of navigability. <sup>23</sup>

## **Water Boundaries**

A number of terms are used to define the limits of streams and lakes. These are significant because they determine the extent of public and private rights with respect to those waterbodies.

## **Ordinary High Water Mark**

The ordinary high water mark ("OHWM") delineates the boundary or lateral extent of a natural stream or lake. Areas below the OHWM are considered a part of the streambed or lake bed. Areas above the OHWM are considered land.

The OHWM is the point on the bank or shore where the water, by its presence, wave action or flow, leaves a distinct mark on the shore or bank.<sup>24</sup> This mark may be indicated by erosion, destruction of vegetation, changes from aquatic to terrestrial vegetation, or other characteristics. The OHWM is not the same as the average water level or the water's edge.

Where it is difficult to ascertain the OHWM at one site, it can be determined at other places on the shore and transferred by survey to the area in question. For example, in *State v. Trudeau* the DNR determined the OHWM based on a point one-half mile from the subject site where there was a protected point with a clear erosion line free from excessive wave action.<sup>25</sup>

The OHWM is not affected by the erection of an artificial barrier such as a road with culverts. If the water in its natural condition would flow into an area, the OHWM extends to the elevation consistent with the OHWM determination for that stream or lake. <sup>26</sup>

Some other terms are less commonly used to delineate the extent of a body of water. Some cases and legal descriptions use the term "ordinary low water mark." That point is defined as the level at which the water usually stands when free from disturbing causes.<sup>27</sup> The term "high water mark" is used to delineate shoreland zoning jurisdiction for glacial pothole lakes.<sup>28</sup>

### Meander Lines

A meander line is a survey line. Meander lines were established not as legal boundaries, but to approximate the amount of land included in the original government survey. Thus, when a property deed includes land which borders a stream or lake, the stream or lake usually serves as the actual property boundary—not the meander line.<sup>29</sup> This rule applies unless there is a gross error in the original survey which results in substantial additional acreage between the meander line and the stream or lake. In such a case the meander line can be considered the boundary.<sup>30</sup>

## **Bulkhead Lines**

A bulkhead line is a water boundary established by a municipal ordinance in accordance with Wis. Stat. §30.11 which approximates the OHWM. In essence, a bulkhead line is a legislatively established OHWM. While a bulkhead line must conform as nearly as practicable to the actual OHWM, it may vary somewhat.<sup>32</sup>

To establish a bulkhead line a municipality must indicate the current OHWM and proposed bulkhead line on a map submitted to DNR for approval. Once approved, owners of land abutting the water, known as riparians, may *fill* up to the bulkhead line without DNR permits.<sup>33</sup> However, other activities such as dredging between the bulkhead line and original OHWM may require separate permits.<sup>34</sup>

## **Notes**

<sup>1</sup> The classification of water into natural watercourses, artificial watercourses, diffused surface water and groundwater has been used by H. Ellis, J. Beuschler, C. Howard, J. DeBraal, *Water-Use Law and Administration in Wisconsin*, Department of Law, University of Wisconsin Extension (1970), pp. 12-13; *Water Law in Southeastern Wisconsin*, Southeastern Wisconsin Regional Planning Commission, Technical Report 2 (1977), pp. 3-4; and R. Sherrar, *A Basic Guide to Water Rights in Wisconsin*, Wisconsin Department of Natural Resources, Pub. 1302-71 (1971), pp. 17-18.

 $^2$  The most common classifications include Class I and Class II Trout Streams, cold water fisheries and warm water fisheries. See Wis. Admin. Code  $\S NR$  1.02 and NR 102.04.

<sup>3</sup> In *Hoyt v. City of Hudson*, 27 Wis. 656 (1871), the Court defined the term "watercourse" as follows:

The term "watercourse" is well defined. There must be a stream usually flowing in a particular direction, though it need not flow continually. It may sometimes be dry. It must flow in a definite channel, having a bed, sides or banks, and usually discharge itself into some other stream or body of water.

<sup>4</sup> See, *Lessard v. Stram*, 62 Wis. 112, 22 N.W. 284 (1885) in which the court concluded intermittent flows did not constitute a watercourse. This case must, however, be read in the context of the more recent cases on navigability discussed below.

<sup>5</sup> Ne-pee-nauk Club v. Wilson, 96 Wis. 290, 291, 71 N.W. 661 (1897); see also, Restatement of Torts 2d, §842.

<sup>6</sup> Historically, lakes were only considered watercourses if a stream originated or flowed through them. See, *Ne-pee-nauk Club v. Wilson*, supra, describing distinctions between lakes and watercourses.

<sup>7</sup> See, H. Ellis, et al., supra. at 44; *Illinois Steel Co. v. Bilot*, 109 Wis. 418, 84 N.W. 855 (1901); *Baker v. Voss*, 217 Wis. 415, 259 N.W. 413 (1935).

<sup>8</sup> *Mayer v. Grueber*, 29 Wis. 2d 168, 138 N.W.2d 197 (1965); *Klingeisen v. DNR*, 163 Wis. 2d 921, 472 N.W.2d 603 (Ct. App. 1991).

<sup>9</sup> In *Thomson v. Public Service Commission*, 241 Wis. 243, 247-48, 5 N.W.2d 769 (1942), the court cited with approval the following definition of diffused surface waters:

The term "surface waters" is defined in Restatement, Torts, p. 333, §846, as follows:

"The term 'surface waters,'... comprehends waters from rains, springs or melting snow which lie or flow on the surface of the earth but which do not form part of a watercourse or lake."

See also, *Village of Menomonee Falls v. DNR*, 140 Wis. 2d 579, 412 N.W.2d 505 (Ct. App. 1987), where the court held that flooded backyards and street gutters cannot be declared navigable waters, and *Getka v. Lader*, 71 Wis. 2d 237, 246, 238 N.W.2d 87 (1976), where the court held that the laws of diffused surface water apply unless there is a standing or permanent body of water.

19 DeGayner, supra.; *Village of Menomonee Falls v. DNR*, 140 Wis. 2d at 585-86.

20 <sub>Id</sub>

<sup>&</sup>lt;sup>10</sup> See, Huber v. Merkel, 117 Wis. 355, 94 N.W. 354 (1903).

<sup>&</sup>lt;sup>11</sup> State v. Michels Pipeline Construction, Inc., 63 Wis. 2d 278, 217 N.W.2d 339 (1974).

<sup>&</sup>lt;sup>12</sup> Wis. Stat. §23.32(1).

<sup>&</sup>lt;sup>13</sup> In *Houslet v. Natural Resources Department*, 110 Wis. 2d 280, 286, 329 N.W.2d 219 (Ct. App. 1982), the court held that the definition of a lake and wetland was not mutually exclusive and that wetlands could exist below the ordinary high water mark of a lake.

<sup>&</sup>lt;sup>14</sup> State v. Lamping, 36 Wis. 2d 328, 342, 153 N.W.2d 23 (1967); Attorney General ex rel. Becker v. Bay Boom Wild Rice & Fur Farm, 172 Wis. 363, 370, 178 N.W. 569 (1920).

<sup>&</sup>lt;sup>15</sup> See discussion of accretion in Chapter 2.

<sup>&</sup>lt;sup>16</sup> Village of Menomonee Falls v. DNR, 140 Wis. 2d at 593.

<sup>17</sup> Olsen v. Merrill, 42 Wis. 203, 212 (1877).

<sup>&</sup>lt;sup>18</sup> 1911 Wis. Laws ch. 652. This definition has been applied to both streams and lakes. *DeGayner & Co., Inc. v. DNR*, 70 Wis. 2d 936, 236 N.W.2d 217 (1975); *State v. Bleck*, 114 Wis. 2d 454, 459, 338 N.W.2d 492 (1983).

<sup>&</sup>lt;sup>21</sup> See 33 C.F.R. §329.4.

<sup>22</sup> Village of Menomonee Falls v. DNR, 140 Wis. 2d at 593.

 $^{23}$  *State v. Bleck,* supra. The burden of proof is on the person claiming that the waterbody is artificial.

<sup>24</sup> State v. Trudeau, 139 Wis. 2d 91, 408 N.W.2d 337 (1987); State v. McFarren, 62 Wis. 2d 492, 498, 215 N.W.2d 459 (1974); Diana Shooting Club v. Husting, 156 Wis. 261, 145 N.W. 816 (1914); see also Wis. Admin. Code §115.03(6).

<sup>25</sup> State v. Trudeau, 139 Wis. 2d at 106-07. An invalid OHWM determination can give rise to a "takings" claim. *Zinn v. State*, 112 Wis. 2d 417, 334 N.W.2d 67 (1983).

<sup>26</sup> Id.

27 State v. McFarren, 62 Wis. 2d at 498 citing Slauson v. Goodrich Transportation Co., 94 Wis. 642, 645, 69 N.W. 990 (1897).

<sup>28</sup> Wis. Stat. §59.971(1)(a).

<sup>29</sup> Perpignani v. Vonasek, 139 Wis. 2d 695, 702, 408 N.W.2d 1 (1987); Weaver v. Knudson, 23 Wis. 2d 426, 127 N.W.2d 217 (1964).

30 Brothertown Realty Corp. v. Reedal, 200 Wis. 465, 227 N.W. 390 (1929). But see Comm'n of Board of Public Land v. Thiel, 82 Wis. 2d 276, 262 N.W.2d 522 (1978), where the court did not apply this exception even though the meander line grossly overstated the size of the lot.

31 State v. McFarren, 62 Wis. 2d at 497-98, Wis. Stat. §30.11(3).

<sup>32</sup> Originally, Wis. Stat. §30.11 used the term "shoreline" rather than bulkhead line. For a further discussion of the history and use of those terms, see 49 OAG 126 (1960); 63 OAG 446 (1974); *Town of Ashwaubenon v. Public Service Commission*, 22 Wis. 2d 38, 126 NW.2d 567 (1964) and *State v. McFarren*, supra.

<sup>33</sup> Wis. Stat. §30.11(4); *State v. McFarren*, 62 Wis. 2d at 504; 63 OAG, 446, 450-51 (1974).

34 63 OAG 446, 450 (1974).

#### **CHAPTER 2**

# Public and Private Rights in Surface Waters

Common law and constitutional principles establish basic public and private rights in surface waters, including rights of ownership, access and use. This chapter reviews these basic principles. These rights have evolved over time and reflect the many public and private uses of water in Wisconsin.<sup>1</sup>

## Public Rights in Surface Waters the Public Trust Doctrine

Public rights generally stem from constitutional grants of authority. The Wisconsin Constitution provides the state with direct authority over navigable waters through the public trust doctrine. The public trust doctrine provides that the state holds all natural navigable waters in trust for the public. This doctrine is discussed below.

Treaties and federal and state constitutions also provide governments with the general authority to enact laws and regulations, including laws governing water rights. Chapter 3 reviews the general authority of federal, state, local and tribal governments and their agencies to enact water laws and regulations. Specific surface water regulations are discussed in Chapters 4–8.

## Development of the Trust Doctrine

The trust doctrine has its origins in Roman law, English common law, the Northwest Ordinance of 1787 and the Wisconsin Constitution.<sup>2</sup> Historically, the public trust doctrine was used to protect the right of commercial navigation on waters in the state. Over the years, the use of the public trust doctrine has expanded from its historical roots to protect other public rights. These now include:

- Commercial and recreational navigation
- Fishing and hunting
- Swimming
- Enjoyment of natural scenic beauty
- Other recreational enjoyment on water or ice

Today the public trust is important in at least three respects.<sup>3</sup> First, it is a specific constitutional grant of authority to the state to regulate navigable waters. The trust requires action "not only to preserve the trust but to promote it."<sup>4</sup>Second, it establishes public rights of use which the state cannot unreasonably compromise.<sup>5</sup> Third, it defines state property rights in navigable waters.

## Scope of the Public Trust

The scope of the public trust doctrine extends to the ordinary high water mark (OHWM) of all natural navigable waterbodies.<sup>6</sup> It does not apply to diffused surface water, groundwater or wetlands located above the OHWM. Similarly, the public trust does not apply to artificial navigable waters unless they are "directly and inseparably connected with natural navigable waters." Nevertheless, because of the importance of public trust, the courts have used the public trust doctrine as a justification for regulation of shoreland and wetland areas adjacent to natural navigable waters on the theory that such regulation is necessary to protect public trust waters.<sup>8</sup>

The trust doctrine not only extends to all natural navigable waters, but to "the beds underlying navigable waters." However, this aspect of the trust is qualified because riparian owners hold title to streambeds to the center of the stream. Thus, the state has unqualified title only to lake beds. For streams, the public trust primarily relates to the water, not the streambed.

## **Public Access Limitations**

As noted above, the public trust is designed to provide broad public access to and use of navigable waters for fishing, swimming, boating and other recreational uses. <sup>12</sup> However, it does not guarantee access to all navigable waters nor does it afford the public a right to use the banks of navigable waters. Contrary to popular belief, there is no general right of public access along navigable stream banks and lakeshores.

In *Doemel v. Jantz*, the Wisconsin Supreme Court held that persons who own the land adjacent to a stream or lake, known as riparians, have "the exclusive privileges of the shore for purposes of access to his land and water." The court concluded that public rights extend only to the water's edge and that walking on the shoreland between the ordinary high and low water marks constitutes a trespass. One common characterization of this test is: "If your feet are wet you are not trespassing."

Thus, public rights expand during periods of high water to the full extent of the waterbody and contract during periods of low waters. <sup>14</sup> There is a corresponding obligation on the riparian not to restrict public access by erecting fences or placing obstructions to navigation below the OHWM without a permit. <sup>15</sup>

To help facilitate access to streams or lakes which otherwise would not have a public access point, the Department of Natural Resources and many municipalities using state funds have acquired public access areas on many streams and lakes.<sup>16</sup> The state also promotes public access by requiring that public access be provided when land abutting navigable streams or lakes is subdivided<sup>17</sup> and by reserving the right to stock fish in lakes without adequate public access.<sup>18</sup>

Just as there are limitations on public access to navigable waters, there are also limitations on the use of stream- and lake beds. Because a riparian owns the bed of navigable streams, the Court in *Munninghoff v. Wisconsin Conservation Comm'n*, held that a member of the public who placed float traps anchored to the bottom of a navigable stream could be prosecuted for trespass.<sup>19</sup> Similarly, because lake beds are owned by the state, use of the lake bed requires a permit.<sup>20</sup>

## Private Rights in Surface Waters— Riparian Rights

The doctrine of riparian rights governs the private use of natural surface watercourses by riparian owners. The riparian rights doctrine provides that owners of lands abutting a natural stream or lake have an equal right with other such riparian owners to the reasonable use of the water.

Riparian rights stem from the ownership of land adjacent to the water. <sup>21</sup> This doctrine was summarized by the Wisconsin Supreme Court: <sup>22</sup>

The established rule of the common law was that every riparian owner of stream or lakeshore property had an equal right to the use of it for all reasonable and beneficial purposes, and it was this rule that early became the law in Wisconsin.

Riparian rights encompass a bundle of rights which include the following:

- The right to direct or consume water for domestic, agricultural or industrial purposes.<sup>23</sup>
- The right of access to water for boating, swimming and recreation, including exclusive use of shoreland to the water's edge.<sup>24</sup>
- The right of trapping and "fruits" of the streambeds.<sup>25</sup>
- The right to construct piers and similar structures.<sup>26</sup>
- The right to additions of shoreland from natural processes—also known as accretions.<sup>27</sup>

Riparian rights are subject to two major restrictions. The first is a common law restriction of reasonable use. In general, whether a particular use is reasonable is a question of fact which must be resolved on a case-by-case basis. Whether a use is reasonable will depend largely on the impacts it has on other riparians and the public.<sup>28</sup>

Second, riparian rights are subject to the paramount rights of the public under the public trust doctrine and federal, state or local regulations. These regulations may condition the use of riparian rights upon obtaining a permit, or they may restrict or prohibit certain activities. These regulations are discussed in chapters 4–8.

In addition to these restrictions on riparian rights, the Legislature has recently restricted the conveyance of riparian rights by an easement. An easement is a limited interest in land to use the land for a specified purpose which is distinct from ownership.<sup>29</sup> Riparian easements were used by developers and others to provide access to the water to specified non-riparians, often for the purpose of using a pier or beach area.<sup>30</sup> However, such an easement did not make the easement holder a "riparian owner." As a result, the holder of a riparian easement could not obtain permits for activities which could only be granted to riparian owners.<sup>31</sup>

The enactment of Wis. Stat. §30.133 further curtailed the rights to grant riparian easements.<sup>32</sup> Since April 9, 1994, (the effective date of Wis. Stat. §30.133) no owner of riparian land may give any riparian right to another by way of an easement except for the following cases:

- Easements which grant the right to cross the land to gain access to navigable waters. (This does not include the right to place structures or material in the navigable waters.)
- Riparian land located within the boundary of a hydroelectric project licensed or exempted by the federal government.
- Wharfs or piers placed in navigable waters by nonriparians under Wis. Stat. §30.131 pursuant to an easement recorded before December 31, 1986 or conveyance of such easement with the riparian land.<sup>33</sup>

# Ownership and Use Rules for Natural and Artificial Surface Waters

The rules of ownership for surface waters and their beds depends on the type of body of water under consideration. *All* of these ownership rights are subject to reasonable state or local regulations. Ownership rights include the following:

- Natural streams—A riparian owner owns the bed to the thread or geographic center of the stream unless limited by deed.<sup>34</sup> This is true regardless of navigability. However, the public trust over the water extends to the waters in navigable streams.<sup>35</sup> Thus, the riparian owner has exclusive rights to water only in non-navigable streams.
- Modified natural streams—Natural streams that are dredged, enlarged or dammed retain the same rules of streambed ownership as other natural streams. Thus, creating a flowage from a natural stream does *not* convert the bed from a streambed to a lake bed.<sup>36</sup> Private ownership is retained.

If a navigable stream has been expanded, the public right to use the water is automatically increased to the edge of the water.<sup>37</sup> If a non-navigable stream has been converted into a navigable stream or flowage, exclusive use by the riparian may be lost if public use has continued over an extended time or if it is directly and inseparably connected with a natural navigable water.<sup>38</sup> However, by statute, farm drainage ditches are not considered navigable unless the ditches were navigable streams before ditching.<sup>39</sup>

- **Artificial streams**—The bed of an artificial stream such as a canal or ditch is owned by the riparian. The riparian also has exclusive rights to the water unless the stream is navigable *and* is directly and inseparably connected with a natural navigable water. <sup>40</sup> In such a case the public trust extends over the artificial stream, even though bed ownership is retained by the riparian.
- Natural lakes—A riparian owner on a natural lake owns only to the OHWM<sup>41</sup> and land below the OHWM is lake bed owned by the state.<sup>42</sup> The public trust also extends over all of the water of natural lakes.
- Modified or "raised" lakes—A natural lake which has been artificially raised presents a hybrid situation. The state retains ownership of the original lake bed and the riparians retain ownership of the land under the expanded portion of the lake. <sup>43</sup> The public, however, has immediate rights to the expanded area of water. <sup>44</sup>
- Artificial lakes—The bed of an artificial lake or pond created by means other than modifying a natural stream or natural lake is owned by the riparian subject only to any deed restrictions. <sup>45</sup> The public trust does not apply to such lakes and thus a riparian has exclusive rights of use of the water. <sup>46</sup> An exception applies if the lake or pond is within 500 feet of or connected to a navigable water. In such a case, a Wis. Stat. §30.19 permit may be required which would designate the lake or pond a public water.

## **Delineating Riparian Lands**

To qualify as riparian land, the land must adjoin a stream or a lake.<sup>47</sup> The boundary of riparian land at the waterbody depends not only on the type of water discussed above, but also on the deed granting title. In some cases, the title may extend only to the OHWM of a stream, in which case riparian rights would still exist, but the owner would not have ownership of the streambed.<sup>48</sup> However, if title does not extend to OHWM, riparian rights may belong to the adjoining parcel.<sup>49</sup> Thus, whether riparian rights exist for a particular parcel requires a review of the property's title.

The extent to which land can be considered riparian as one moves away from the waterbody has not been definitively ruled on by the Wisconsin courts. Generally, the test used by DNR is the "chain of title" test. This test confines riparian land to that which has been under an uninterrupted line of ownership from the government patent.<sup>50</sup> Under this test if a riparian property is divided into smaller parcels, only the parcels which continue to abut water are considered riparian property. Thus, riparian rights can be lost for those parcels which no longer abut the water.<sup>51</sup>

## Changes in Water Boundaries

Over time, the boundaries of waterbodies may change. While changes are most common with streams, lake bed areas may also change over extended periods of time. The land created or lost with the change of boundaries is subject to a special set of common law doctrines known as "accretion and reliction."

Accretion is the process whereby land is created in a waterbody by soil that is gradually deposited through natural causes. Reliction is the process whereby land is created when water permanently recedes or withdraws from a lake or river. <sup>52</sup> Under the common law rule, a riparian is entitled to the land created by accretion or reliction.

Creating land in a waterbody by artificial means such as fill is highly regulated. (See Chapter 5.) Historically, however, fewer restrictions existed. Where such fill has already occurred, the courts have applied the rule of accretion to artificial fill provided that the fill was not made by the claiming owner who benefited by it.<sup>53</sup>

A different rule applies where land was created by a sudden change such as a flash flood. Sudden changes are referred to as avulsions. The rule in such cases is that the avulsion does not change the original ownership lines.<sup>54</sup>

## Conveyance of Lake Bed

As noted above, the State of Wisconsin is the owner of the title to natural lake beds below the OHWM.<sup>55</sup> If the land is lower than the OHWM, the area is part of the adjacent lake bed. Because ownership of lake beds is part of the state's public trust over navigable waters, the state cannot grant or convey lake bed lands in a manner inconsistent with the public trust.<sup>56</sup>

Nevertheless, lake bed areas can pass from state ownership in two unique circumstances. The Legislature can authorize a lake bed grant through special legislation. Historically, lake bed grants were authorized if the lake bed area was used for a public purpose.<sup>57</sup>

The process for obtaining a lake bed grant was modified in 1989, when the Legislature required that a DNR report be prepared prior to legislative approval of the grants.<sup>58</sup> Based upon its findings, the DNR must conclude whether the proposed lake bed grant legislation is consistent with the state's mission to protect and enhance the public trust.<sup>59</sup>

In addition to a lake bed grant, the state's title to lake beds can also be lost through the common law doctrines of accretion and reliction described above. For example, in *W.H. Pugh Coal Co. v. State*, the Wisconsin Court of Appeals held that Pugh Coal was entitled to land which had been created by filling portions of Lake Michigan by persons other than the benefited and claiming owner.<sup>60</sup> The court concluded that the fact that the state holds the lake bed in public trust was not sufficient to prevent granting accretions of land to a riparian owner.<sup>61</sup> However, because this rule applies only to natural or artificial accretions created by persons other than the benefitted and claiming owner, this rule would not allow the current riparian owner to gain title by filling in a lake bed. Of course, any placement of fill or structures on a lake bed requires permits. (See Chapter5.)

Subsequent courts have clarified that the doctrine of accretion applies only where accreted land is above the OHWM. Accretions which remain at an elevation below the OHWM would be considered part of the state lake bed area.<sup>62</sup>

## **Notes**

<sup>1</sup>For an excellent historic review of Wisconsin's water resources and their uses, *see*, M. Bogue, "Exploring Wisconsin's Waterways," *Wisconsin Blue Book 1989-1990*, pp. 101-279.

<sup>2</sup> See H. Ellis, *et al.*, *Water-Use Law and Administration in Wisconsin*, Department of Law, University Wisconsin–Extension (1970), §9.03 for a detailed analysis of the historical development of the trust doctrine. The trust doctrine language in the Wisconsin Constitution provides in part:

[T]he river Mississippi and the navigable waters leading into the Mississippi and St. Lawrence, and the carrying places between the same, shall be common highways and forever free, as well to the inhabitants of the state as to the citizens of the United States without any tax, impost or duty therefore. Wis. Const. Art. IX §1.

<sup>&</sup>lt;sup>3</sup> For a recent review of the public trust doctrine *see*, J. Quick, "The Public Trust Doctrine In Wisconsin," 1 Wis. Envtl L.J. 105 (1994).

<sup>&</sup>lt;sup>4</sup> *City of Milwaukee v. State,* 193 Wis. 423, 449, 214 N.W. 820 (1927). This not only provides a basis for regulation, but also for appropriation of funds for water projects.

<sup>&</sup>lt;sup>5</sup> Muench v. PSC, 261 Wis. 492, 507-08, 53 N.W.2d 514 (1952).

<sup>6</sup> State v. Trudeau, 139 Wis. 2d 91, 408 N.W.2d 337 (1987).

 $<sup>^7</sup>$  Klingeisen v. DNR, 163 Wis. 2d 921, 472, 442 N.W.2d 603 (Ct. of App. 1991).

<sup>&</sup>lt;sup>8</sup> *Just v. Marinette County*, 56 Wis. 2d 7, 201 N.W.2d 761 (1972).

<sup>&</sup>lt;sup>9</sup> *Muench v. PSC*, 261 Wis. at 515-16.

 $<sup>^{10}</sup>$  As discussed later in this chapter, a riparian's title to land can be limited by deed to the OHWM. Absent such a restriction, however, title extends to the center or "thread" of the streambed.

<sup>&</sup>lt;sup>11</sup> Of course, the state can and does regulate activities on streambeds such as the placement of structures or the removal of materials under the state's police power. (See Chapters 3–5.)

- 12 Muench v. PSC, 261 Wis. at 508; Willow River Club v. Wade, 100 Wis. 86, 76 N.W. 273 (1898); Diana Shooting Club v. Husting, 156 Wis. 261, 145 N.W. 816 (1914).
- 13 Doemel v. Jantz, 180 Wis. 225, 234, 193 N.W.393 (1923).
- <sup>14</sup>Doemel v. Jantz, 180 Wis. at 234.
- 15 See Wis. Stat. §30.15.
- 16 See Wis. Stat. §23.09(10).
- 17 Wis. Stat. §236.16(3).
- <sup>18</sup> 68 Op. Atty Gen'l 233 (1979).
- 19 *Munninghoff v. Wisconsin Conservation Comm'n*, 255 Wis. 252, 259-60, 38 N.W.2d 712 (1949). This case was cited with approval by the Court in *Lac Courte Oreilles Band of Indians v. Wisconsin*, 740 F. Supp. 1400 (W.D. Wis. 1990) in the context of defining the rights of Native American tribes to trap on privately owned stream beds.
- $^{20}$  State v. Bleck, 114 Wis. 2d 454, 388 N.W.2d 492 (1983). Conveyance of lake bed land is discussed later in this chapter.
- <sup>21</sup> Hermansen v. City of Lake Geneva, 272 Wis. 293, 75 N.W.2d 439 (1956).
- <sup>22</sup> State ex rel. Chain O'Lakes Protective Ass'n v. Moses. 53 Wis. 2d 579, 582, 193 N.W.2d 708 (1972).
- 23 Munninghoff v. Wisconsin Conservation Commission, 255 Wis. at 259; State v. Bleck, 114 Wis. 2d at 466; Coldwell v. Sanderson, 69 Wis. 52, 28 N.W. 232 (1886).
- <sup>24</sup> See, Doemel v. Jantz and discussion in Section 2.1.
- <sup>25</sup> Munninghoff v. Wisconsin Conservation Comm'n, supra.
- 26 Doemel v. Jantz, supra; State v. Bleck, supra; Northern Pine Land Co. v. Bigelow, 84 Wis. 157, 54 N.W. 496 (1893); Priewe v. Wisconsin State Land & Improvement Co., 93 Wis. 534, 67 N.W. 918 (1896).
- <sup>27</sup> See discussion of accretions later in this chapter.
- <sup>28</sup> State ex rel. Chain O'Lakes Protective Ass'n v. Moses, 53 Wis. 2d at 582. This doctrine has essentially replaced the older "natural flow"

doctrine which gave to each riparian the right to the natural flow of the watercourse without diminution or alteration.

- <sup>29</sup> *Hunter v. McDonald*, 78 Wis. 2d 338, 344, 254 N.W.2d 282 (1977); *Colson v. Salzman*, 272 Wis. 397, 401, 75 N.W.2d 421 (1956). Common uses of easements include utility easements to allow the placement and maintenance of a utility lines and access easements to allow a landlocked property owner to have access to a road. An easement usually "runs with the land" which means it stays in effect even if the owner of the land sells the land to a third party.
- $^{30}$  In *Stoesser v. Shore Drive Partnership*, 172 Wis. 2d 660, 494 N.W.2d 204 (1993), the Wisconsin Supreme Court held that riparian rights could be conveyed by an easement to a non-riparian.
- <sup>31</sup> Cassidy v. Dept of Natural Resources, 132 Wis. 2d 153, 390 N.W.2d 81 (Ct. App. 1986). The only exception to this rule was a statutory exception created by 1989 Wis. Act 217 which allowed certain piers and wharfs to be placed by non-riparians under easements recorded before December31, 1986. Wis. Stat. §30.131.
- 32 1993 Wis. Act 167, creating Wis. Stat. §30.133. Act 167 overruled *Stoesser v. Shore Drive Partnership, supra*. However, even under *Stoesser*, a conveyance of a riparian easement was not sufficient to classify the easement holder as a riparian owner for purposes of obtaining permits for piers and other permits under Wis. Stat. ch. 30.
- <sup>33</sup> However, since easements "run with the land," any riparian easement recorded before the effective date of Wis. Stat. §30.133 should be binding on subsequent conveyances of riparian land encumbered by an easement.
- 34 Mayer v. Grueber, 29 Wis. 2d 168, 138 N.W.2d 197 (1965); Munninghoff v. Wis. Conservation Comm'n, supra.
- 35 Muench v. PSC, supra.
- <sup>36</sup> Haase v. Kingston Coop Creamery Ass'n, 212 Wis. 585, 586-87, 250 N.W. 444 (1933).
- <sup>37</sup> Klingeisen v. DNR, 163 Wis. 2d at 927.
- $^{38}$  Klingeisen v. DNR, 163 Wis. 2d at 928; citing Haase v. Kingston Coop. Creamery Ass'n.
- <sup>39</sup> Wis. State Sec. 30.10(4)(c). Thus, a non-navigable farm drainage ditch which is enlarged and would otherwise be considered navigable, is exempt from DNR jurisdiction under this exception.

- <sup>40</sup> Klingeisen v. DNR, 163 Wis. 2d at 929.
- <sup>41</sup> *Mayer v. Grueber*, 29 Wis. 2d at 173.
- 42 State v. Trudeau, supra; Cassidy v. Dep't of Natural Resources, 132 Wis. 2d at 158.
- 43 H. Ellis, et al., §§3.10c and 10.03; but see, Mendota Club v. Anderson, 101 Wis. 479, 78 N.W. 185 (1899) which suggests that depending on the language of the deed, title may be limited to the OHWM of the raised lake level.
- 44 Haase v. Kingston Coop Leasing Ass'n, 212 Wis. at 587.
- <sup>45</sup> Mayer v. Grueber, supra.
- 46 Id.
- <sup>47</sup> *Stoesser v. Shore Drive Partnership*, 172 Wis. 2d at 665. Historically, only land which adjoined a stream was considered riparian. Land which adjoined a lake was considered littoral. Today, Wisconsin cases do not distinguish between riparian rights and littoral rights. Both are referred to as riparian rights. *See*, *Mayer v. Grueber*, 29 Wis. 2d at 174.
- 48 See, Priewe v. Wisconsin State Land & Improvement Co., 93 Wis. 534, 67 N.W. 918 (1896).
- $^{49}$  For example, a description in the deed which described land "to the west bank of the mill pond" was held not to include riparian rights. *Allen v. Weber*, 80 Wis. 531, 50 N.W. 514 (1891).
- <sup>50</sup> R. Sherrar, *A Basic Guide to Water Rights in Wisconsin* at 22, H. Ellis, *et al.*, *Water-Use Law and Administration in Wisconsin* at 16-17. Both rely on Public Service Commission and DNR interpretations under the irrigation permit, Wis. Stat. §30.18.
- 51 Some commentators have also referred to a "watershed test." The "watershed" test would restrict riparian land to the lands abutting waters which lie within a single watershed. Under this test, a property would only be considered riparian to the extent it drains into the body of water that creates the riparian right. *See* R. Sherrar; H. Ellis, et al. This test is not currently used by the DNR.
- <sup>52</sup> Heise v. Village of Pewaukee, 92 Wis. 2d 333, 336, 285 N.W.2d 859 (1979).

## $^{59}$ The DNR must base its conclusion on:

- Whether opportunities for public trust purpose uses upon completion of the project outweigh any loss of current public trust uses.
- Whether public access will be afforded to all residents of the state on completion of the project.
- Whether the public trust purposes of the proposed conveyance are sufficiently narrow to permit only the specified purpose.
- Whether the management by the grantee conforms with a public trust purpose.
- Whether the lake bed area and proposed public trust user will be controlled or supervised by a governmental unit.
- $\bullet$  Whether any commercial uses are minor and incidental to free public trust purpose use.

<sup>&</sup>lt;sup>53</sup> DeSimone v. Kramer, 77 Wis. 2d 188, 252 N.W.2d 653 (1977).

<sup>&</sup>lt;sup>54</sup> Baldwin v. Anderson, 40 Wis. 2d 33, 161 N.W.2d 553 (1968).

<sup>&</sup>lt;sup>55</sup> *State v. Trudeau*, 139 Wis. 2d at 101; *State v. McFarren*, 62 Wis. 2d 492, 215 N.W.2d 459 (1974).

<sup>56</sup> Priewe v. Wisconsin Land & Improvement Co., supra, Illinois Steel Co. v. Bilot, 109 Wis. 418, 425, 84 N.W. 855 (1901).

<sup>&</sup>lt;sup>57</sup> For example, the court approved the filling of part of Lake Wingra by the City of Madison to improve the Vilas Park beach area and access to the park. *State v. PSC*, 275 Wis. 112, 81 N.W.2d 71 (1957).

<sup>&</sup>lt;sup>58</sup> Wis. Stat. §13.097.

<sup>&</sup>lt;sup>60</sup> W.H. Pugh Coal Co. v. State, 105 Wis. 2d 123, 312 N.W.2d 856 (Ct. App. 1981); see also, DeSimone v. Kramer, supra.

<sup>61</sup> W.H. Pugh Coal Co. v. State, 105 Wis. 2d at 129.

<sup>62</sup> State v. Trudeau, supra.

#### **CHAPTER 3**

## Regulatory Jurisdiction Over Waters

Private and public rights to waters were described in Chapter 2. In addition to these basic rights, however, various governmental units have authority to impose regulations which restrict private rights and implement public interests in the waters. In many cases, more than one governmental body has jurisdiction.

This chapter outlines the constitutional or statutory authority for regulations from different units of government and the administrative agencies which implement the regulations. Subsequent chapters focus on specific regulations.

## **State Regulations**

## Regulatory Authority

The trust doctrine is not the sole basis for state regulatory authority. The state has general police powers to establish regulations which promote public health, safety and welfare.<sup>1</sup>

The police power has been defined as the inherent power of the government to regulate the use of property and the conduct of business. In general, to be a valid exercise of police power, the regulation must have a reasonable and rational relationship to a proper legislative purpose. 3

The exercise of police power is also subject to constitutional restraints such as due process and equal protection. One of the most significant constitutional restraints found in both the United States and Wisconsin constitutions protects against the taking of property without compensation. Where the exercise of the police power causes a great loss in the property's value, the restriction can be treated as a taking, although this is extremely rare. <sup>5</sup>

Laws and regulations designed to prevent pollution and to protect state waters from degradation have been held to be valid police power regulations. The state's police power enables it to regulate any state water regardless of whether it is subject to the public trust doctrine, including nonnavigable surface water and groundwater.

In addition to the police power, the state also has the right of eminent domain which allows it to acquire private property as long as fair compensation is provided.<sup>8</sup>

## State Agencies

In exercising its constitutional authority, the Wisconsin Legislature has enacted a number of statutes regulating activities in and near state waters including surface water, diffused surface water, groundwater and wetlands. The Wisconsin Legislature has charged the Wisconsin Department of Natural Resources (DNR) to be the principal agency for protecting water quality in the State of Wisconsin. Wis. Stat. §144.025(1) provides in relevant part as follows:

(1) **Statement of policy and purpose.** The department of natural resources shall serve as the central unit of state government to protect, maintain and improve the quality and management of the waters of the state, ground and surface, public and private ... .

The DNR is also the agency delegated by the United States Environmental Protection Agency (EPA) to administer the provisions of the federal Clean Water Act.

While the DNR is the primary state agency for regulating state waters, it is not the only one with jurisdiction over waters. The Department of Agriculture, Trade & Consumer Protection has been given more authority over control of surface water drainage in rural areas and regulation over drainage districts. The Department of Industry, Labor & Human Relations has jurisdiction over certain construction site erosion control measures designed to protect water quality and set standards for private sewage disposal systems which can affect surface and groundwater. The Department of Health and Social Services helps set groundwater standards. The Department of Health and Social Services helps set groundwater standards.

## **Local Government Regulation**

## Regulatory Authority

The authority of local units of government to regulate activities in and near waters comes from two sources. The first source of authority comes directly from the Wisconsin Constitution and is known as the Home Rule Amendment. The Home Rule Amendment, contained in Wis. Const. art. XI, §3(1) grants to cities and villages the power to regulate matters of local concern. However, the courts have confined the application of the Home Rule Amendment to matters of local affairs. Generally, public rights in the navigable waters of the state are considered matters of statewide rather than local concern. Thus, at least regarding

navigable waters, the Home Rule Amendment does not give cities and villages the right to enact regulations without specific statutory authorization.

The second source of authority for local governments is statutory authority from the Legislature. Local governments are created by the Legislature and have powers defined by it.<sup>14</sup>

When local government authority is derived from the Legislature, it is limited in several respects. Local governments can exercise only those authorities that have been granted to them.<sup>15</sup> Statutory grants of authority to local governments may be general or specific. General powers are included in the statutes creating the local unit of government. Specific powers are often granted to local governments in the context of a specific state regulation. For example, the role of local governments in regulating boating is specified in Wis. Stat. ch. 30. Similarly, local governments are given authority to enact regulations with respect to surface waters under Wis. Stat. §144.26 as part of their shoreland zoning authority.<sup>16</sup>

Local government authority is also limited by the principle that state law is supreme over local law. This means that local government must comply with state laws. For example, when the Legislature requires a permit to undertake activities in a stream, local governments must apply for the permit. Similarly, a local ordinance cannot conflict with state legislation. For example, the Wisconsin Supreme Court held that the City of Madison did not have the authority to prohibit a chemical treatment of Madison area lakes when the DNR had specifically authorized such treatment. The supremacy of state law also means that the Legislature may completely withdraw or "preempt" the power of a local government to act in a certain area.

## Types of Local Government

There are four types of local governments with general jurisdiction—counties, villages, cities and towns. Villages and cities are incorporated municipalities which possess general police and zoning powers. <sup>20</sup> Town government exists in unincorporated areas of the state. While town authority is limited, towns can exercise zoning authority in accordance with various statutory provisions. <sup>21</sup> Similarly, counties also have certain limited zoning authority. <sup>22</sup>

In addition to these general purpose local governments, the Legislature has also created a number of special purpose districts that have authority over specific water-related issues in a local area. They include the following:

- Inland lake protection and rehabilitation districts organized pursuant to Wis. Stat. ch. 33 which are designed to receive funds and implement programs to improve local lake watershed areas.
- Sewage districts under ch. 66 and town sanitary districts under ch. 60 which can provide sewer and related services.
- Municipal water utilities created under ch. 66 which can provide local public water supplies.
- Farm drainage districts organized under Wis. Stat. ch. 88 which allow for the construction, operation and maintenance of drainage ditches and associated structures.

These and other special purpose districts will be discussed at greater length in the context of particular water management issues.

## Federal Regulations

## Regulatory Authority

Federal regulatory authority over water stems from several provisions of the United States Constitution. Clearly, the most important constitutional provision is the commerce clause which provides that, "the Congress shall have the power ... to regulate commerce with foreign nations, and among the several states, and with Indian tribes." Early Supreme Court rulings held that the word "commerce" included navigation. Currently, federal jurisdiction over waters under the commerce clause extends to any waters which could have an impact on interstate commerce regardless of navigability.

The federal government also has jurisdiction over waters under the general welfare clause.<sup>26</sup> Beginning in the 1930s, this clause was used as the basis for federal involvement in major water projects such as the Tennessee Valley Authority, Norris and Wilson dam projects and the Central Valley Project in California.<sup>27</sup> Moreover, like the states, the federal government has the authority of eminent domain, subject to the fifth amendment protection that property cannot be taken without just compensation.

Some federal treaties also give the federal government authority over surface waters. The bilateral Great Lakes Water Quality Agreement between the United States and Canada was signed in 1978 and amended by the Protocol of 1987. Under this agreement, the federal government requires lakewide management plans and remedial action plans to clean up contaminated Great Lakes sites. The federal government also requires preservation of waterbodies used by migratory birds such as waterfowl in accordance with treaties with other nations. <sup>29</sup>

### Federal Agencies

Congress has exercised its constitutional authority to create a number of regulatory programs which are administered by federal agencies. The U.S. Environmental Protection Agency is the lead agency in charge of protecting water quality. EPA regulates water discharges to surface water as well as drinking water standards for public water supplies.<sup>30</sup> The U.S. Army Corps of Engineers, however, retains jurisdiction over the placement of fill and structures in certain waters subject to review by EPA.<sup>31</sup>

Other federal agencies also regulate certain aspects of water resources. Those activities include the Federal Emergency Management Agency with respect to floodplain management, the Bureau of Land Management with respect to waters on federal lands, the Natural Resources Conservation Service and the U.S. Fish and Wildlife Service play roles with respect to maintaining surface water quality in conjunction with the efforts of EPA and the Corps of Engineers.

### **Interstate Compacts and Agreements**

The United States Constitution also provides that states can enter into agreements or compacts with other states.<sup>32</sup> Wisconsin has done so with respect to certain waters that border the state.

One of the oldest compacts is the Great Lakes Basin Compact which has been approved by the Legislatures of Illinois, Indiana, Michigan, Minnesota, New York, Ohio, Pennsylvania and Wisconsin.<sup>33</sup> The Great Lakes Basin Compact set up the Great Lakes Commission which has the authority to undertake research and make recommendations on water use and development in the Great Lakes.

A separate organization, the Great Lakes Protection Fund, was established by the Council of Great Lakes Governors in 1989 to finance projects to protect and clean up Great Lakes waters.<sup>34</sup> Participating states include Illinois, Michigan, Minnesota, New York, Ohio, Pennsylvania and Wisconsin.

Three other multi-state organizations address common issues associated with the Mississippi and St. Croix Rivers. The Minnesota-Wisconsin Boundary Area Compact created a Boundary Area Commission and advisory committees to study and make recommendations concerning the protection of water quality for waters that border the two states.<sup>35</sup>

The Upper Mississippi River Basin Association is a non-profit organization comprised of the states of Illinois, Iowa, Minnesota, Missouri and Wisconsin.<sup>36</sup> It sponsors studies and planning initiatives for the basin water and related land resources.

The Lower St. Croix Management Commission was created by a cooperative agreement between Wisconsin, Minnesota and the National Park Service in 1973. The Commission coordinates planning, land acquisition, development and management of locally administered land use regulations for the Lower St. Croix National Scenic Riverway.

### **Native American Authority**

Extensive settlement of Wisconsin by European immigrants began to occur in the early to mid-19th century. At that time, several bands of the Chippewa Indians occupied what is now the northern half of the state. The north central area of Wisconsin was ceded by the Chippewa Indians in the Treaty of 1837. The northern portion of the state bordering Lake Superior and what is now Upper Michigan was ceded in the Treaty of 1842.<sup>37</sup> These treaties were followed by the Treaty of 1854 which established reservation areas. Other treaties addressed tracts of land in northeastern Wisconsin with other tribes.<sup>38</sup>

The treaties with the Chippewa established Indian reservations within the ceded territories, and also allowed the tribes to exercise certain off-reservation treaty rights. Article V of the Treaty of 1837 provided in part:

The privilege of hunting, fishing and gathering the wild rice, upon the lands, the rivers and the lakes included in the territory ceded, is guaranteed to the Indians, during the pleasure of the President of the United States.

These off-reservation rights, often referred to as "usufructuary rights," remained dormant for many years. Beginning with the case of *United States v. Bouchard*, 464 F.Supp. 1316 (W.D. Wis. 1978) the federal courts began to recognize these rights. In subsequent cases, the courts have held that the Indian tribes could exercise off reservation hunting and fishing rights throughout the ceded territories with respect to public lands. These rights do not extend to private lands.<sup>39</sup>

While these cases have primarily involved the scope of such rights on public lands, in one case, the federal court has applied the same rule to waters. <sup>40</sup> The Court concluded that because riparians owned the streambeds, those lands are private lands. Thus, at least for purposes of hunting and trapping on streambeds, usufructuary rights did not apply to streams in private ownership. The tribes would, however, have rights where there was public ownership of the lake bed or streambed and of the water itself. <sup>41</sup>

Where off reservation rights applied, the harvestable natural resources in such areas are to be apportioned equally between the Indian and non-Indian populations. In addition, management of the resources in the ceded territories on public lands must accommodate appropriate regulation by the DNR as well as regulation by the tribe.

### **Notes**

<sup>1</sup> State v. Interstate Blood Bank, Inc., 65 Wis. 2d 482, 490, 222 N.W.2d 912 (1974); Chicago & N.W. Ry. v. La Follette, 43 Wis. 2d 631, 643-45, 169 N.W.2d 441 (1969) citing Nebbia v. New York, 291 U.S. 502, 524 (1934); Kahn v. McCormack, 99 Wis. 2d 382, 384-85, 299 N.W.2d 279 (Ct. App. 1980); Flambeau River L. Co. v. Railroad Comm., 204 Wis. 524, 236 N.W. 671 (1931).

2 *Id*.

<sup>3</sup> Noranda Exploration, Inc. v. Ostrom, 113 Wis. 2d 612, 626-27, 335 N.W.2d 596 (1983); State v. Interstate Blood Bank, supra; Kahn v. McCormack, supra.

<sup>4</sup> U.S. Const. Amend. V, Wis. Const. art. I, §13.

<sup>5</sup> See, Lucas v. South Carolina Coastal Council, 505 U.S. \_\_, 120 L.Ed. 2d 798 (1992); *M&I Marshall Bank v. Somers*, 141 Wis. 2d 271, 414 N.W.2d 824 (1987); *Just v. Marinette County*, 56 Wis. 2d 7, 201 N.W.2d 761 (1972), all of which discuss takings issues.

<sup>6</sup> In Wisconsin's Environmental Decade, Inc. v. DNR, 85 Wis. 2d 518, 533, 271 N.W.2d 69 (1978) the court noted that "Preventing pollution and protecting the quality of the waters of the state are valid police-power concerns, as well as being a part of the state's affirmative duty under the 'public trust' doctrine." Accord: Just v. Marinette County, 56 Wis. 2d at 18, citing State ex rel. Martin v. City of Juneau, 238 Wis. 564, 300 N.W. 187 (1941); State ex rel. LaFollette v. Reuter, 33 Wis. 2d 384, 147 N.W.2d 304 (1967).

 $^{7}$  For example, Wis. Stat. ch. 147 regulates discharges to any waters of the state including groundwater.

<sup>8</sup> Article I, §13 of the Wisconsin Constitution provides that "the property of no person shall be taken for public use without just compensation thereof."

<sup>9</sup> See, Wis. Stat. chs. 30, 31 and 144 which regulate activities in and near surface waters, ch. 88 which regulates drainage districts, Wis. Stat. ch. 147 which regulates discharges to surface waters, and ch. 160 which regulates groundwater.

<sup>10</sup> See Chapter 7 on Surface Water Drainage.

<sup>11</sup> See Chapter 9 on Groundwater.

12 The Home Rule Amendment, Wis. Const. art. XI, §3(1) provides: "Cities and villages organized pursuant to state law may determine their local affairs in government, subject only to this constitution and to such enactments of the legislature of statewide concern as with uniformity shall affect every city or village. The method of such determination shall be prescribed by the legislature."

13 Muench v. PSC, 261 Wis. 492, 515g-515h, 53 N.W.2d 514 (1952); Wisconsin's Environmental Decade, Inc. v. DNR, supra.

14 As a result, local governments are frequently referred to as creatures of the state. This is true for counties, *Dane County v. HSS Department*, 79 Wis. 2d 323, 329, 255 N.W.2d 539 (1977); cities and villages, *Schroeder v. City of Clintonville*, 90 Wis. 2d 457, 280 N.W.2d 166 (1979), *City of Mequon v. Lake Estates Co.*, 52 Wis. 2d 765, 190 N.W.2d 912 (1971) and towns, *Haug v. Wallace Lake Sanitary District*, 130 Wis. 2d 347, 387 N.W.2d 133 (Ct. App. 1986).

<sup>15</sup> In *City of Madison v. Tolzmann*, 7 Wis. 2d 570, 97 N.W.2d 513 (1959), the Supreme Court held that Wis. Stat. §62.11(5) which granted cities the general power of management and control over navigable water did not authorize the City of Madison to license the boats using a lake within its boundaries. On the other hand, in *Menzer v. Village of Elkhart Lake*, 51 Wis. 2d 70, 186 N.W.2d 290 (1971), the court held that a municipal ordinance prohibiting the use of power boats on certain days was a proper exercise of the City's specific authority granted under Wis. Stat. §30.77.

<sup>16</sup> Wis. Stat. §144.26(1) provides as follows:

(1) To aid in the fulfillment of the state's role as trustee of its navigable waters and to promote public health, safety, convenience and general welfare, it is declared to be in the public interest to make studies, establish policies, make plans and authorize municipal shoreland zoning regulations for the efficient use, conservation, development and protection of this state's water resources. The regulations shall relate to lands under, abutting or lying close to navigable waters. The purposes of the regulations shall be to further the maintenance of safe and healthful conditions; prevent and control water pollution; protect spawning grounds, fish and aquatic life; control building sites, placement of structure and land uses and reserve shore cover and natural beauty.

<sup>17</sup> In *Village of Menomonee Falls v. DNR*, 140 Wis. 2d 579, 412 N.W.2d 505 (Ct. App. 1987), the court held that the Village of Menomonee Falls

did not have the ability to undertake the channelization of a navigable stream without the requisite permits from the DNR under Wis. Stat. ch. 30. In *City of New Lisbon v. Harebo*, 224 Wis. 66, 271 N.W. 659 (1937), the court held that the city must obtain a permit to construct a dam before condemning land to acquire the dam site.

18 Wisconsin's Environmental Decade, Inc. v. DNR, supra. On the other hand, in other cases the courts have found that the state and local regulations for the same resource could coexist. In State v. Village of Lake Delton, 93 Wis. 2d 78, 286 N.W.2d 622 (Ct. App. 1979), the court held that an ordinance zoning a small area of the lake for the exclusive use of a water ski exhibition was not inconsistent with the statutes regulating boating.

<sup>19</sup> For example, the Wisconsin Legislature has withdrawn the authority of local governments to enact independent pesticide regulations. *See*, 1993 Wis. Act, ch. 116.

<sup>20</sup> Wis. Stat. ch. 61 governs villages; Wis. Stat. ch. 62 governs cities. General police powers are granted in Wis. Stat. §§61.35 and 62.23(7).

21 Wis. Stat. ch. 60 governs towns. Towns have the authority to adopt village powers under Wis. Stat. §60.10(2)(c) and 60.22(3). These powers include village zoning authority of Wis. Stat. §61.35. Even so, there may be the need for approval of such zoning ordinances by the county under Wis. Stat. §60.62 if the county has a zoning ordinance.

24 Gibbons v. Ogden, 9 Wheat 1 (1824). The power to regulate navigation was soon held to comprehend the control of navigable waters. See, Gilman v. City of Philadelphia, 70 U.S. 713 (1865). For a general discussion of the development of federal water law, see, Sherrar, A Basic Guide to Water Rights in Wisconsin, Wisconsin Department of Natural Resources, Pub. 1302-71 (1971), pp. 6-10; Ellis, et al., Water-Use Law and Administration in Wisconsin, Department of Law, University Extension (1970), pp. 472-523; and F. W. Laurent, The Growth of Water-Resources Law Under the American Federal System, University of Wisconsin Water Resources Center, June 1980.

<sup>25</sup> Thus, in *Hoffman Homes, Inc. v. Administrator, USEPA*, 999 F.2d 256 (7th Cir. 1993), the Court upheld U.S. Army Corps. of Engineers regulations asserting jurisdiction over isolated wetlands used by migratory birds.

<sup>&</sup>lt;sup>22</sup> Wis. Stat. Sec. 59.97 et. seq.

<sup>&</sup>lt;sup>23</sup> U. S. Const. art. I, §8.

- 31 Section 404 of the Federal Water Pollution control Act, 33 U.S.C. §1344, Rivers and Harbor Act of 1899, 30 Stat. 1151, 33 U.S.C. §403.
- <sup>32</sup> U. S. Const. art. I, §10 requires consent of Congress to enter into compacts. However, the requirement for consent has been held to apply only to those compacts which increase political power and not to research or advisory compacts. *Virginia v. Tennessee*, 148 U.S. 537 (1893). This consent has not been required for the water compacts described in this chapter. For additional discussion, *see*, Ellis, *supra* at 524-541.
- <sup>33</sup> The Wisconsin Great Lakes Compact Commission is authorized under Wis. Stat. §14.78. Wisconsin first authorized participation in the Commission in 1955 Wis. Law ch. 275 shortly after it was created to replace the Deep Waterways Commission which promoted the St. Lawrence Seaway project.
- <sup>34</sup> Wisconsin authorized participation in 1989 Wis. Laws Act 31, codified at Wis. Stat. §14.84.
- <sup>35</sup> The Compact and Commission were established in 1965 Wis. Laws ch. 274. Authorization for the Commission is contained in Wis. Stat. §14.82.
- <sup>36</sup> The association was created by executive order of the governors of the participating states.
- <sup>37</sup> See, R. N. Satz, "Chippewa Treaty Rights: The Reserved Rights of Wisconsin's Chippewa Indians in Historical Perspective," 79 Wis. Academy of Science Arts and Letters Transactions (1979).
- <sup>38</sup> See for example, *Sokaogon Chippewa Community v. Exxon Corp.*, 2 F. 3d 219 (7th Cir 1993) discussing alleged treaty rights of the Sokaogon

<sup>&</sup>lt;sup>26</sup> U.S. Const. art. I, Section 8.

<sup>27</sup> See, United States v. Butler, 297 U.S. 1 (1936); United States v. Gerlach Live Stock Company, 339 U.S. 725 (1950).

<sup>28 33</sup> U.S.C. §1268(c)(3,4).

<sup>&</sup>lt;sup>29</sup> See, 6 U.S.C. §715.

<sup>&</sup>lt;sup>30</sup> Federal Water Pollution Control Act, Pub. L. 92-500, codified as amended at 33 U.S.C. §1251, *et seq.* Safe drinking Water Act, Pub. L. 93-523 codified as amended at 42 U.S.C. §300f, *et seq.* 

Chippewa. Litigation concerning the scope of the Menomonee Treaty rights was filed in January 1995.

<sup>&</sup>lt;sup>39</sup> In *Lac Courte Oreilles Band v. Voight*, 700 F.2d. 341 (7th Cir. 1983), the Court concluded, "The exercise of the LCO's rights is limited to those portions of the ceded lands that are not privately owned."

 $<sup>^{40}</sup>$  Lac Courte Oreilles Band of Indians v. Wisconsin, 740 F.Supp. 1400 (W.D. Wis. 1990).

<sup>41</sup> The Court concluded, "that, with respect to trapping only, private owned stream beds, river bottoms and overflowed lands are private lands within the meaning of LCO I, until such time as the Wisconsin courts should find that the owners cannot exclude members of the public from trapping in these areas." Id. at 1426.

#### **CHAPTER 4**

# **Shoreland and Floodplain Management Issues**

This chapter addresses the regulation of activities that take place primarily *above* the OHWM of lakes and streams, including shorelands and floodplains. Chapter 5 deals with the regulation of activities which take place primarily *below* the OHWM of lakes and streams. Wetland regulations are discussed in Chapter 10.

### Agencies Regulating Activities in Shorelands and Floodplains

Development activities in shorelands and floodplains are primarily regulated by state and local governments. The state directly regulates grading along the banks of navigable waters, lateral ditches and waterway enlargements.

The state also mandates the enactment of certain local zoning restrictions for shorelands, floodplains, and wetlands within shorelands. Local governments must enact zoning regulations which are at least as restrictive as minimum standards established by DNR rules. If the local unit of government does not enact such an ordinance, the DNR has the authority to adopt an ordinance which the local government must administer. Local governments may enact additional shoreland or floodplain zoning restrictions provided they do not conflict with state requirements.<sup>1</sup>

Federal regulations primarily govern development activities in navigable waters and wetlands rather than shorelands. However, the federal government also sets certain nationwide floodplain zoning standards which qualify states to participate in the National Flood Insurance Program.

## **Zoning Restrictions on Shoreland Development**

### Scope of Shoreland Zoning

The state requires that counties enact regulations for shorelands in unincorporated areas.<sup>2</sup> While cities and villages are not required to adopt shoreland zoning, such areas within cities and villages may be subject to shoreland zoning in one of three cases. First, cities and villages are required to adopt shoreland-wetland zoning. These requirements are discussed in Chapter 10. Second, cities and villages which annex unincorporated land subject to shoreland zoning must continue such zoning in effect.<sup>3</sup> Finally, cities or villages may voluntarily enact their own shoreland zoning requirements.<sup>4</sup>

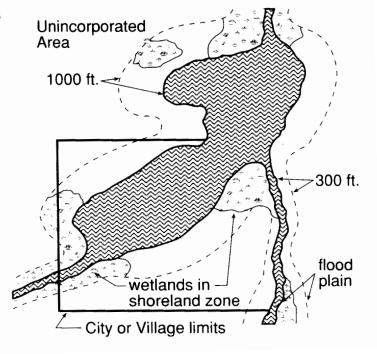
The following lands are considered shorelands for purposes of shoreland zoning:

- Land within 1,000 feet of the OHWM of a navigable lake, pond or flowage
- Land within 300 feet from the OHWM of a navigable river or stream, or lands to the landward side of the floodplain (within the floodplain) whichever distance is greater. <sup>5</sup> See Figure 4-1.

Figure 4-1.

### Wetland zoning usually applies to wetlands that are:

- Five acres or larger in size.
- In the shoreland zone—within 1,000 feet of a lake pond or flowage or within 300 feet or the floodplain of a stream, whichever is greater.



The area below the OHWM and the edge of the lake or stream is exposed stream or lake bed. Development activities in these areas require state permits (See Chapter 5), but are not subject to state mandated zoning. However, local governments may choose to extend shoreland zoning to areas below the OHWM.<sup>6</sup>

### Shoreland Zoning Requirements

The DNR rules for shoreland areas, Wis. Admin. Code ch. NR 115, contain a number of restrictions on shoreland development.<sup>7</sup> The key requirements are as follows:

- Minimum lot sizes. Lots served by a public sanitary sewer must have a minimum average width of 65 feet and a minimum area of 10,000 square feet. Lots not served by a public sanitary sewer must have a minimum average width of 100 feet and a minimum area of 20,000 square feet. Counties apply various formulas to determine minimum average width. The larger requirement for unsewered lots reflects in part the need for adequate land for septic facilities.
- Building setbacks. Unless an existing development pattern exists, a setback of 75 feet from the OHWM is required for all buildings and structures except piers, boat hoists and boathouses. Thus, decks and other structures are not permitted in this part of the shoreland. Requirements for piers and boathouses are established by the state and may be supplemented by local governments. These requirements are described below.
- Cutting restrictions on trees and shrubs. Generally, in the strip of land extending inland 35 feet from the OHWM, clear-cutting of trees and shrubs must not occur more than 30 feet in any 100 feet of width. In shoreland areas beyond 35 feet, trees and shrubs can be cut only in accordance with sound forestry and soil conservation practices.
- Filling, grading, lagooning, dredging, ditching and excavating. These activities are permitted only in accordance with the applicable state permits under Wis. Stat. ch. 30, county shoreland wetland zoning requirements and county approvals to ensure such activities are done in a manner designed to minimize erosion, sedimentation and impairment of fish and wildlife habitat.

Figure 4-2 shows a sample lot design sufficient to conform to the minimum standards for an unsewered lot. If the lot were sewered it could be approximately half of the size shown.

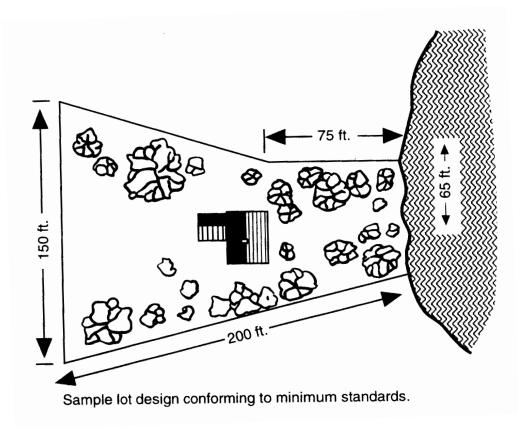


Figure 4-2.

NR 115 specifically allows for the continuation of a lawful existing use of a building, structure or property which predated the shoreland ordinance even if the structure does not conform to the provisions of the ordinance. Such structures are considered a legal nonconforming use. The county may prohibit the alteration, addition or repair of such a structure if the cost over the life of the building exceeds 50 percent of the equalized assessed value of the building. Similarly, the discontinuation of a non-conforming use for 12 months results in the loss of the property's legal nonconforming use status.

In addition to these restrictions on shoreland development, counties are required to adopt two other programs for shorelands. First, each county must review any land divisions in shoreland areas which create three or more parcels or building sites of five acres each or less within a five year period. Among other things, these subdivisions abutting navigable lakes or streams must meet statutory requirements for providing public access. 10

Second, each county must adopt sanitary regulations to protect health and preserve and enhance water quality. Where a public sewer is not available, the private sewage disposal must conform to a county private sewage system ordinance. Where public water is not available, private wells must conform to state private well construction standards.<sup>11</sup>

Shoreland zoning is administered by the county. However, the DNR retains continuing authority to object to any amendment to the zoning ordinance which does not comply with DNR standards. <sup>12</sup> In addition, the DNR has the authority to review decisions granting special exceptions (conditional uses), variances, and appeals. DNR may appeal these local zoning decisions to the Board of Adjustment or Circuit Court. <sup>13</sup>

A party who wants to contest such a zoning decision must follow the same procedure as in other zoning decisions. <sup>14</sup> Depending on the type of decision and local procedures, review may be to the Board of Adjustment or to Circuit Court through writ of certiorari. <sup>15</sup>

## State Regulation of Shoreland Activities

### Scope of State Regulations

In addition to state mandated local zoning, the DNR directly regulates various activities in and near navigable waters under Wis. Stat. ch. 30. These regulations can restrict certain shoreland development activities above and below the OHWM. They may also be augmented by local regulations.

Among the shoreland development activities that are subject to ch. 30 permits are the following:

- Grading or removing topsoil of more than 10,000 square feet from the banks of streams or lakes
- Beach development
- Erosion control and placement of riprap or sea walls
- Construction and maintenance of boat shelters and maintenance of boathouses

Other Chapter 30 permits for activities primarily below the OHWM are discussed in Chapter 5.

Each Chapter 30 permit has specific requirements. Most, however, require that the applicant demonstrate that the activity will not materially impair navigation or be detrimental to the public interest or public rights. <sup>16</sup> The public interest test is similar to the interests protected by the trust doctrine. Thus, the courts have held that consideration of water pollution, natural scenic beauty and the impacts on aquatic life habitat are relevant factors in determining the public interest, but economic interests are not. <sup>17</sup>

Many chapter 30 permits can be granted only to "riparian owners." Riparian rights cannot be conveyed by easement except for a limited right of access. <sup>18</sup> Such a right does not entitle a non-riparian to obtain a ch. 30 permit. <sup>19</sup>

The general procedure for obtaining a Chapter 30 permit requires that the DNR either schedule a hearing or provide notice that it will proceed without one unless a specific request for a hearing is made. Any person may obtain a hearing upon the filing of a substantive written objection. Such a hearing is a formal proceeding in which evidence is taken and a decision is issued by an independent hearing examiner based on the record. Simplified procedures are available in many cases which allow for the issuance of an individual permit without public notice or hearing. 12

The DNR can also authorize certain activities under a "general permit." A general permit is an authorization to proceed with an activity under the terms and conditions specified by administrative rule, rather than site specific terms and conditions. No notice or hearing is required for such permits.

General permits are currently available for the placement of riprap, the development of fords (drive through stream crossings) and construction or enlargement of waterways. To be eligible for a general permit the project must meet design criteria specified by rule.<sup>23</sup> Even if a project falls under a general permit category, the DNR may require an individual permit if the project has the potential to injure public rights or interests.<sup>24</sup>

### Regulation of Specific Activities

### Grading on Banks

Wis. Stat. §30.19(1)(c) requires a permit for the grading or removal of topsoil of more than 10,000 square feet from the banks of any navigable stream or lake. The term "bank" is broadly defined to include any area where water can drain "without complete interruption into the waterway." Thus, the bank can include areas which are not immediately adjacent to the OHWM.

Such permits can be granted upon notice and hearing if the following criteria are met:

- The project will not injure public rights or interests, including fish and game habitat
- The project will not cause environmental pollution
- No material injury to the rights of any riparian owners on any body of water will be affected.

A permit under §30.19 is not needed for construction and repair of public highways, any agricultural uses of land and certain activities in Milwaukee County.

If grading is done below the OHWM, a permit for removal of materials from the bed of a navigable water may be required under Wis. Stat. §30.20. (See Chapter 5.)

### Beach Development

A riparian owner may obtain a permit under Wis. Stat. §30.12(3) to place materials on the lake bed adjacent to the owner's property for the purpose of improving recreational use. <sup>26</sup> This includes placing sand or similar material on the bed of a lake to develop a beach.

This authorization does not, however, allow a person to place fill below the OHWM to create additional upland areas and convert them to private use. This permit can be obtained without a public hearing upon a showing that the deposit will not materially impair navigation or be detrimental to the public interest.

### Erosion Control and Riprap Placement

A riparian owner may obtain a permit under Wis. Stat. §30.12(3) to place a riprap (loose assemblage of broken stones) or similar material on the bed or bank of a stream or lake to protect the bank and adjacent land from erosion.<sup>27</sup> This permit can also be obtained without a public hearing upon a showing that the deposit will not materially have an impact on navigation or be detrimental to the public interest.

Alternatively, a riparian may also place riprap according to the terms of a general permit if the project meets certain site criteria and design standards.<sup>28</sup> These standards specify the materials to be used and the total area, thickness, length and slope of riprap placement. Notwithstanding the general permit authorization, it has been the practice of DNR to require an individual permit to place riprap.

### Boat Shelters and Boathouses

Boat shelters and boathouses are subject to extensive but different types of regulation. A boat shelter is defined as a structure in navigable waters designed and constructed for the purpose of providing cover for watercraft. A boat shelter may have a roof, but *no* walls or sides.<sup>29</sup> A boathouse has one or more walls or sides.<sup>30</sup> Boathouses located above the OHWM are sometimes referred to as dry boathouses; boathouses below the OHWM are called wet boathouses.

The requirements for the design and maintenance of boat *shelters* is established by DNR rules.<sup>31</sup> These rules distinguish seasonal boat shelters (those removed each year between December 1 and April 1) from permanent boat shelters. Seasonal boat shelters do not require a permit, but they must comply with DNR location and design standards.<sup>32</sup>

Permanent boat shelters require a permit and must comply with additional location and design standards. The statute not only allows DNR to adopt rules, it also allows municipal government to enact ordinances governing architectural and aesthetic features of boat shelters.<sup>33</sup> Permits are not available for boat shelters constructed after May 3, 1988 if the property also contains a boathouse.<sup>34</sup>

Both temporary and permanent boat shelters must meet minimum general standards to ensure that they:

- Are placed and maintained by riparians
- Do not interfere with public rights or have an unreasonable adverse affect on aquatic habitat
- Do not interfere with rights of other riparians
- Allow the free movement of water underneath
- Comply with municipal ordinances

Boathouses are subject to an entirely different set of regulations. The most significant regulation is the prohibition of the construction of any boathouse below the OHWM or the conversion of such a boathouse for permanent or temporary human habitation after December 16, 1979.<sup>35</sup> The DNR has jurisdiction over boathouses on artificial navigable channels if the channels are connected to natural navigable bodies of water.<sup>36</sup>

The maintenance of existing wet boathouses is treated as a nonconforming use. Maintenance and repair must not exceed 50 percent of the current valuation.<sup>37</sup> For any repairs over 10 percent of the current value, the owner must obtain certification from DNR that the costs do not exceed 50 percent.<sup>38</sup> The DNR can order the removal of existing boathouses that are in disrepair.<sup>39</sup>

### Regulation of Floodplain Areas

### Requirements for Floodplain Zoning

Independent of shoreland zoning requirements, the state requires that cities and villages as well as counties enact floodplain zoning requirements. 40 The process for creating floodplain zoning ordinances is similar to the shoreland zoning program. The DNR has adopted a rule which provides certain minimum standards. Counties, cities and villages must adopt ordinances which conform to those standards. 41

To facilitate this process, DNR has developed model ordinances and provides assistance to municipalities. <sup>42</sup> DNR must also review and approve proposed ordinances and amendments. If the local government fails to adopt a conforming ordinance, DNR may enact an ordinance which the local government must administer. <sup>43</sup>

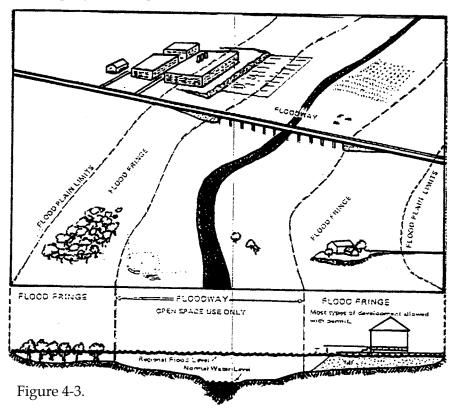
The state floodplain requirements are designed to protect human life, health and to minimize property damage and economic losses. Implementing these requirements is necessary to ensure that municipalities and their residents will be eligible for flood insurance through the National Flood Insurance Program (NFIP). Floodplain management and zoning is required to be eligible for the NFIP. In NFIP.

The availability of flood insurance is critical because flood insurance is required by lenders to obtain a mortgage. This requirement applies to any federal loans such as Small Business Administration, Veteran's Administration and Farmer's Home Administration loans, and to any loans from a federally insured, regulated or supervised lending institution. If a community does not participate in the NFIP, it will not only be denied flood insurance, but also federal disaster relief. Aid in flood prone areas will also be denied.<sup>47</sup>

### Delineation of the Floodplain

Each municipality is required to delineate the entire floodplain on a floodplain zoning map. <sup>48</sup> The 100-year-flood is the national standard for protection, and is known as the "regional flood" in Wisconsin. <sup>49</sup> The 100-year-flood means that it is a flood with a one percent chance of occurring in any given year. Thus, over the life of a typical 30-year mortgage, there is a 26 percent chance of such a flood occurring. <sup>50</sup>

To determine the regional or 100-year-flood area, different mapping techniques are used. Hydrologic and hydraulic analyses and computer models provide the most detailed means of delineating a floodplain area. However, approximate mapping methods may also be used. These techniques include the data from soil maps, actual high water profiles, aerial photographs of previous floods and other available historic information. The DNR, the federal Natural Resources Conservation Service (NRCS), the Federal Emergency Management Agency (FEMA) and private engineering consultants can provide technical assistance in developing such maps.



Each floodplain zoning map must delineate two separate areas—a floodway and a flood fringe. For areas adjacent to Lake Superior or Lake Michigan, coastal floodplains must also be delineated. The floodway is the channel of the river or stream and those adjoining portions of the floodplain required to carry the regional flood discharge. The flood fringe is that portion of the floodplain outside of the floodway which is covered by water during the regional flood. The flood fringe is generally associated with standing, rather than flowing water. Figure 4-3 illustrates the floodplain and associated floodway and flood fringe areas.

### Floodplain Restrictions

Development in a floodplain is restricted in the floodway and flood fringe based on the projected flood hazards.

Floodway areas must be able to convey flowing waters during floods. As a result, most uses are prohibited and other uses are permitted only if development standards are met.<sup>55</sup> In general, the standards prohibit:

- Development which will cause an obstruction to flood flows, an increase in regional flood discharge, or an adverse effect on existing drainage courses or facilities.
- Structures in, on or over floodways if the structure is designed for human habitation, associated with high flood damage potential or is not associated with permanent open space uses.

In addition, the following development uses are prohibited:

- Storing materials that are buoyant, flammable, explosive or injurious to human, animal, plant, fish or aquatic life
- Uses which are not in harmony with or detrimental to uses permitted in adjoining districts
- Any private or public sewage system
- Any private or public well for human consumption
- Any solid or hazardous waste facility
- Any wastewater treatment pond or facility
- Any sanitary sewer or water line except those used to service existing developments or proposed developments outside of the floodway

A few limited uses are allowed if a permit is granted.<sup>56</sup> Generally, to obtain such a permit, the use must be an open space use and have relatively low flood damage potential such as agriculture, recreation, parking lots, storage yards and certain sand and gravel operations. A number of specific permitted uses are also delineated.

Development is restricted in flood fringe areas, but the restrictions are less onerous.<sup>57</sup> The basic requirements for flood fringe areas are to ensure that the activities in the flood fringe will not obstruct flood flows or increase the regional flood discharge.

For most construction in the flood fringe, the development must be protected to meet the flood protection elevation (FPE). This elevation is the regional flood elevation (RFE) plus two feet. Structures in the floodplain can be floodproofed to the flood protection elevation by building on fill.<sup>58</sup> Special requirements apply to specific uses in flood fringe areas for residences, commercial, manufacturing and other uses.

Nonconforming uses and buildings *may* be continued unless there are modifications exceeding 50 percent of its present equalized assessed value or if the use is discontinued for 12 consecutive months.<sup>59</sup> In addition, any modifications made to a nonconforming use must be granted by permit, special exception, conditional use or variance. To obtain such approval the applicant must meet certain minimum criteria including certification that the building has been floodproofed according to state standards.<sup>60</sup>

Floodproofing means using a variety of techniques to lessen the effects of a flood on a structure. These techniques can include anchoring structures, reinforcing walls and floors, installing cutoff valves on sewer lines, and other measures.<sup>61</sup> Floodproofing measures must be certified by a registered professional engineer or architect before a permit is issued.

### **Notes**

<sup>1</sup> For example, a county cannot prohibit uses specifically permitted in shoreland wetlands. See, Wis. Admin. Code §NR 115.05(2)(c) for a list of uses which counties "shall permit" within shoreland wetland zones.

<sup>2</sup> Wis. Stat. §59.971; Wis. Admin. Code ch. NR 115. This requirement has been upheld by the Courts in *Town of Salem v. Kenosha County*, 57 Wis. 2d 432, 434, 204 N.W.2d 467 (1973); and *Just v. Marinette County*, 56 Wis. 2d 7, 201 N.W.2d 761 (1972).

<sup>3</sup> Wis. Stat. §59.971(7). Existing county zoning continues in effect unless the city or village adopts an ordinance which complies with state standards and is at least as restrictive as the existing county ordinance.

<sup>4</sup> Towns which have zoning authority can also adopt their own shoreland zoning provided it is not inconsistent with county zoning for the area. Existing town zoning ordinances which are more restrictive than county ordinances may remain in effect as to the more stringent requirements. *See*, Wis. Stat. §59.971(2).

<sup>5</sup> Wis. Stat. §59.971(1); Wis. Admin. Code §NR 115.03(8). The exception to these rules is that the distance from glacial pothole lakes is measured from the high water mark, not the ordinary high water mark.

<sup>6</sup> Local governments have authority to regulate certain lands "under, abutting or lying close to navigable waters." Wis. Stat. §144.26(1). This would include lands below the ordinary high water mark.

<sup>7</sup> Wis. Admin. Code §NR 115.05(3)(a)-(d). For additional historical background on shoreland zoning, *see*, H. Ellis, *et al. Water-Use Law and Administration in Wisconsin*, Department of Law, University of Wisconsin–Extension (1970), pp. 410–419.

<sup>8</sup> Wis. Admin. Code §NR 115.05(3)(e). These provisions parallel the general nonforming use provisions in Wis. Stat. §59.97(10).

<sup>9</sup> Wis. Admin. Code §NR 115.05(4).

<sup>10</sup> Wis. Stat. §§236.16(3), (4).

<sup>11</sup> Wis. Admin. Code §NR 115.05(5).

12 Wis. Admin. Code §NR 115.06(2)(c).

13 Wis. Admin. Code §NR 115.06(4). For a general discussion of shoreland zoning amendments and variances, *see*, C. Whipple, "Zoning Variance or Amendments Notice to Department of Natural Resources Under Shoreland Zoning and Navigable Water Protection Acts," 57 Marquette L. Rev. 25 (1973).

<sup>14</sup> Wis. Stat. §59.97(5).

15 Wis. Stat. §§59.99(4), (10). *See, Town of Hudson v. Board of Adjustment*, 158 Wis. 2d 263, 461 N.W.2d 827 (Ct. App. 1990).

<sup>16</sup> Wis. Stat. §§30.12(3)(b), structures or fill material; 30.13(1)(a) piers and wharfs; and 30.19(4) enlargement of public waters.

17 Reuter v. Dep't of Natural Resources, 43 Wis. 2d 272, 168 N.W.2d 860 (1969); Claflin v. Dep't of Natural Resources, 58 Wis. 2d 182, 206 N.W.2d 392 (1973); Wisconsin's Envt'l Decade, Inc. v. DNR, 115 Wis. 2d 381, 340 NW2d 722 (1983). The DNR has broad discretion in applying the public interest test and may consider fill's cumulative impacts in a navigable water. Hixon v. Public Service Comm., 32 Wis. 2d 608, 146 N.W.2d 577 (1966).

 $^{18}$  1993 Wis. Act 167, creating Wis. Stat. §30.133. *See* discussion in Chapter 2, note 30.

<sup>19</sup> In this respect, Wis. Stat. §30.133 is consistent with the holdings in *Stoesser v. Shore Drive Partnership*, 172 Wis. 2d 660, 669-70, 494 N.W.2d 204 (1993); *Cassidy v. Dept. of Natural Resources*, 132 Wis. 2d 153, 161, 390 N.W.2d 81 (Ct. App. 1986); and *de Nava v. DNR*, 140 Wis. 2d 213, 409 N.W. 2d 151 (Ct. App. 1989).

<sup>20</sup> Wis. Stat. §30.02.

21 Wis. Stat. §30.12(3).

<sup>22</sup> Wis. Stat. §30.206.

23 Wis. Admin. Code  $\mbox{SNR}$  322.04.

<sup>24</sup> Wis. Admin. Code §NR 322.08(6).

<sup>25</sup> Wis. Admin. Code §NR 340.02(2).

<sup>26</sup> Wis. Stat. §30.12(3)(a)1.

27 Wis. Stat. §30.12(3)(a)3.

- <sup>28</sup> Wis. Admin. Code §NR 322.05.
- <sup>29</sup> Wis. Stat. §30.01(1c).
- 30 Wis. Stat. §30.01(1d).
- 31 Wis. Admin. Code ch. NR 326.
- <sup>32</sup> Wis. Admin. Code §NR 326.055(3).
- <sup>33</sup> Wis. Stat. §30.12(3)(c). In *Claflin v. DNR, supra,* the court affirmed the use of aesthetic standards in denying a permit for a boathouse.
- <sup>34</sup> Wis. Stat. §30.12(3)(a)6.
- $^{35}$  Wis. Stat. §30.121(2), Wis. Admin. Code §NR 325.09.
- <sup>36</sup> Klingeisen v. DNR, 163 Wis. 2d 921, 472 N.W.2d 603 (Ct. App. 1991).
- $^{37}$  An exception in Wis. Admin. Code §NR 325.065 for structures damaged by violent wind, vandalism or fire was declared invalid and contrary to legislative intent in *Oneida County v. Converse*, 180 Wis. 2d 120, 508 N.W.2d 416 (1993).
- 38 Wis. Admin. Code §NR 325.06.
- <sup>39</sup> Wis. Stat. §30.121(4); Wis. Admin. Code §§NR 325.11, NR 325.12.
- 40 Wis. Stat. §87.30 and Wis. Admin. Code ch. 116. For a detailed guide to floodplain management, *see, Floodplain/Shoreland Management: A Guide for Local Zoning Officials,* Wisconsin Department of Natural Resources, Pub. No. WZ-210-Rev 88.
- <sup>41</sup> These regulations have been upheld by the courts on numerous occasions. *See, State v. Trudeau*, 139 Wis. 2d 91, 408 N.W.2d 337 (1987); *State v. Ozaukee County Board of Adjustment*, 152 Wis. 2d 552, 449 N.W.2d 47 (Ct. App. 1989).
- 42 Wis. Admin. Code §NR 116.22(1).
- 43 Wis. Admin. Code §NR 116.22(4), Wis. Stat. §87.30(2).
- 44 Wis. Admin. Code §NR 116.01(1).
- $^{45}$  The National Flood Insurance Act, Pub. L. 90-448, is codified as amended at 42 U.S.C. §4001, *et seq.* For history of the Wisconsin

floodplain program, see, Water Law in Southeastern Wisconsin, Southeastern Wisconsin Regional Planning Commission, Technical Report 2 (1977), pp. 54-58 and H. Ellis, et al., supra, pp. 410-419.

46 42 U.S.C. §4022 of National Flood Insurance Act provides: "After December 31, 1971, no new flood insurance coverage shall be provided under this chapter in any area (or subdivision thereof) unless an appropriate public body shall have adopted adequate land use and control measures (with effective enforcement provisions) which the Secretary finds are consistent with the comprehensive criteria for land management and use under section 4102 of this title."

```
47 42 U.S.C. §4012a.
```

 $51~\mathrm{Wis}.$  Admin. Code §NR 116.07 establishes standards for hydrologic and hydraulic studies.

<sup>52</sup> Wis. Admin. Code §NR 116.09(2).

<sup>53</sup> Wis. Admin. Code §NR 116.09(1).

<sup>54</sup> Wis. Admin. Code §NR 116.03(22).

<sup>55</sup> Wis. Admin. Code §NR 116.12(1).

<sup>56</sup> Wis. Admin. Code §NR 116.12(2).

<sup>57</sup> Wis. Admin. Code §NR 116.13.

<sup>58</sup> Wis. Admin. Code §NR 116.13(2).

59 Wis. Admin. Code NR 116.15117 (1). Unlike shoreland zoning, Wis. Admin. Code RR115.05(3)(e), permitting nonconforming uses is not mandatory.

 $^{60}$  Floodproofing standards are contained in Wis. Admin. Code §NR 116.16.

61 Wis. Admin. Code §NR 116.16(2).

<sup>48</sup> Wis. Admin. Code §NR 116.09.

<sup>&</sup>lt;sup>49</sup> Wis. Admin. Code §NR 116.03(41).

<sup>50 &</sup>lt;sub>Id</sub>

#### **CHAPTER 5**

### Lake and Stream Management Regulations

This chapter discusses the regulations that apply to activities taking place below the ordinary high water mark *in* natural streams and lakes. It reviews structures and fill activities, dredging and channelization activities, surface water withdrawal or diversion, boating regulations, and fish and aquatic life management regulations.

Activities which take place on shorelands and floodplains are discussed in Chapter 4. Issues relating to dams and flowages, water drainage and discharge are addressed subsequently.

### Agencies Regulating Activities in Streams and Lakes

While each level of government has some ability to regulate activities in lakes and streams, the state acts in accordance with its public trust authority with primary regulatory responsibility. The federal government retains certain jurisdiction over navigable waterbodies under federal standards, but its activities are usually coordinated with the state's regulatory activities.

Local governments also have general authority to regulate activities in streams and lakes. However, unlike shoreland and floodplain zoning where the state has mandated local regulations, local regulation of activities in lakes and streams is often specifically limited by state statute. For example, local governments cannot enact boating regulations except where they meet certain specified standards described below. <sup>2</sup>

In addition to regulations enacted by general purpose local governments, the Wisconsin Legislature has also authorized the creation of special purpose districts known as Public Inland Lake Protection and Rehabilitation Districts. These districts can be created according to Wis. Stat. ch. 33 for the purpose of undertaking programs to protect and rehabilitate lakes.

A municipality may establish such a district if it encompasses all of the lake frontage within its boundaries. Otherwise, a county board may establish such a district provided that any portion of the district within a city or village has been approved by the city council or village board.<sup>3</sup>

The district is governed by a board of commissioners established by statute and subject to the powers and directives of the annual or a special meeting. Each such district may borrow money or levy special assessments and special charges for the purpose of carrying out district protection and rehabilitation projects. Districts may enact and enforce ordinances relating to certain boating regulations. Districts may assume the powers of town sanitary districts.

The DNR and other state agencies such as the UW-Extension provide technical support and assistance.<sup>8</sup> Financial assistance is also available under guidelines established by the DNR.<sup>9</sup>

### Regulations that Apply to the Placement of Structures and Fills in Streams and Lakes

### General State and Federal Requirements

The state regulates various activities in and near navigable waters under Wis. Stat. ch. 30. An overview of these permit requirements and procedures was given in Chapter 4.

Among the activities that could occur in lakes and streams subject to ch. 30 permits are the placement of the following structures:

- Piers and wharfs
- Pilings
- Fish cribs and other habitat improvement structures
- Water ski jumps and related structures
- Swimming rafts
- Fishing rafts
- Fords
- Bridges and culverts

The federal government also has jurisdiction over the placement of structures or fill in navigable waters. One of the oldest federal regulations of the nation's waters is the Rivers and Harbors Act of 1899. 10 Section 10 of the Act, much like ch. 30 in Wisconsin, is designed to prevent obstructions to navigable waters. It regulates the placement of structures and dredge and fill activities in navigable waters. However, unlike ch. 30 jurisdiction, jurisdiction under §10 is restricted to a limited definition of navigable waters. The federal definition applies only to those waters which are or have been used to transport interstate or foreign commerce.

Federal permits are issued by the U.S. Army Corps of Engineers (COE) subject to criteria which focus on navigational concerns. <sup>11</sup> The COE's §10 program and Wisconsin's ch. 30 programs have been coordinated although they are legally separate. <sup>12</sup>

In addition to permits under §10 of the Rivers and Harbors Act, the COE also issues permits under §404 of the Clean Water Act for the discharge of materials into navigable waters. The term "navigable waters" is defined much more broadly for purposes of §404 of the Clean Water Act to include all "waters of the United States." Under the broad definition of waters of the United States, COE jurisdiction includes wetlands "adjacent" to navigable waters, artificially created wetlands and waters or wetlands isolated from navigable waters. Isolated wetlands include those that could be used by migratory birds.

While the scope of the waters covered by §404 is broader than §10, the scope of the activities is narrower. Section 404 only addresses discharges of dredge and fill materials. Discharges include the addition or redeposition of fill materials or materials from mechanized landclearing, ditching, channelization and other excavation. However, other activities such as draining are not covered under §404 unless there is discharge associated with such activities. However, other activities associated with such activities.

In many cases where a §404 permit is required, the DNR may also require a permit under Wis. Stat. ch. 30. Here, too, the DNR attempts to coordinate its efforts with the COE with respect to these permits.<sup>20</sup>

## Regulation of Specific Structures and Fill Activities under Chapter 30

Piers and Wharfs

A pier is defined as any structure extending into navigable waters from the shore with water on both sides, built or maintained for providing a berth for watercraft or loading or unloading watercraft.<sup>21</sup> A wharf is similar except that it is parallel to and connected with the shore throughout its length.<sup>22</sup>

Historically riparian rights included a general right to construct a pier to navigable depth. <sup>23</sup> That right is subject to state and local restrictions. Local governments may establish a pierhead line. <sup>24</sup> A pierhead line is the maximum length of piers allowed in a waterbody unless a permit is granted, or it is a use which existed before the pierhead line was established. <sup>25</sup> A pierhead line may be established by a municipality in accordance with the same procedures used to establish a bulkhead line, and is subject to DNR approval. <sup>26</sup> Unless specifically authorized, piers which extend beyond a pierhead line are unlawful obstructions which can be removed by the municipality. <sup>27</sup>

Certain piers may be constructed without state permits. A riparian may construct a pier or wharf *without* a state permit under Wis. Stat. §30.12 if all of the following conditions are met:<sup>28</sup>

- It does not interfere with public rights.
- It does not interfere with the rights of other riparians.
- It is constructed to allow the free movement of water underneath.
- It does not extend beyond any pierhead line established by a municipality.
- It does not violate a local ordinance.

Non-riparians may place a pier or a wharf in a navigable water only if the pier or wharf meets the above requirements and the non-riparian holds an easement that was recorded before December 31, 1986 and meets certain other statutory criteria.<sup>29</sup>

If a pier or wharf does not meet these requirements, it requires a permit under Wis. Stat. §30.12(2). <sup>30</sup> A permit under this section requires a public notice and hearing. Such permits are not available to non-riparians. <sup>31</sup> A permit will be granted if the pier does not materially obstruct navigation, reduce the effective flood flow capacity of a stream and is not detrimental to the public interest.

In implementing this section, the DNR has indicated by rule that §30.12 permits will not be granted for piers extending beyo nd the line of navigation or the length of the boat using the pier, unless a need can be demonstrated that a greater depth is required.<sup>32</sup> The line of navigation is the 3-foot depth contour or the contour required by the draft of the craft using the pier based on the normal summertime low levels of the waterway (see figure 5.1).

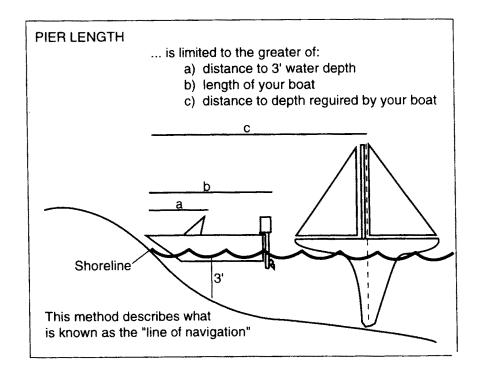


Figure 5-1.

There is no set rule in Wisconsin for establishing riparian space of shoreline properties, but several methods have been devised to apportion access to the line of navigation.<sup>33</sup> The most common are referred to as the "extended property line" method and the "coterminous riparian rights line" method.<sup>34</sup>

The extended property line method simply extends the lot lines from the upland to the line of navigation. This method is usually used where the shoreline is relatively straight and the property lines are at right angles to the shore.<sup>35</sup>

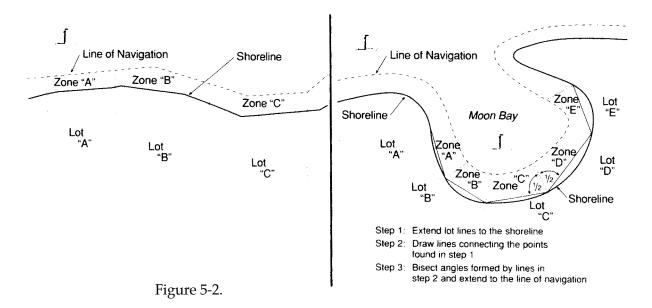
The coterminous riparian rights line method is usually used where the property lines themselves do not meet the shore at right angles and involves two steps. <sup>36</sup> First, for each lot, a line (known as a chord) is drawn to connect the points where the lot lines meet the OHWM. Then, the angle formed by adjacent chords is divided in two (bisected). The lines which bisect the angles are the coterminous riparian rights lines. <sup>37</sup> Where the shoreline itself is fairly straight, the lines are drawn at right angles to the shoreline. Thus, this method is sometimes known as the "right angle" method.

These methods are illustrated below.

#### RIPARIAN ZONES

### ... By Extension of Lot Lines

### ... By Coterminous Riparian Rights Lines



The line of navigation on the waterward side and the apportionment of access between adjacent riparians defines an area known as a "riparian's zone" or "zone of influence." This zone describes the area where a riparian may place a pier or structure if other applicable standards are met.

Protecting the rights of other riparians is important in any permit decision on piers. The density and location of piers on crowded lakes can have an impact on other riparians.<sup>38</sup> The DNR has developed a pier policy document which addresses pier length, width, placement and other factors.<sup>39</sup> While this document is not an administrative rule and is not enforceable as such, it represents current DNR policy and serves as guidance for pier decisions.

### Pilings and Other Structures

A riparian owner can apply for a permit to drive a piling into a bed of a navigable water adjacent to the owner's property for the purpose of deflecting ice, protecting existing structures or providing a pivot point for watercraft.<sup>40</sup>

A riparian can also apply for a permit to install intake structures on the bed of a navigable water for the purpose of facilitating withdrawal of water for fire and emergency use.<sup>41</sup>

These permits may be obtained without a public hearing upon a showing that the structure will not materially impair navigation or harm the public interest.

### Fish and Bird Habitat Structures

A riparian owner may obtain a permit under Wis. Stat. §30.12(3) for the placement of a fish crib, spawning reef, wing deflector or similar device on the bed of a navigable water for the purpose of improving fish habitat.<sup>42</sup>

Such a permit may be obtained without a public hearing upon a showing that such a structure will not materially obstruct navigation or be detrimental to the public interest.

A riparian owner may place a bird nesting platform, wood duck house or similar structure on the bed of a navigable water to improve wildlife habitat without a permit if the structure conforms to rules promulgated by DNR and 10 days advance notice is given to DNR.<sup>43</sup>

### Water Ski Jumps

Ski jumps and other structures anchored to the bed of a navigable water require a permit under Wis. Stat. §30.12(2). <sup>44</sup> Such a structure can be permitted upon application by a riparian owner and a public hearing. The permit may be granted upon a demonstration that the structure will not materially obstruct navigation, reduce effective flood flow capacity or be detrimental to the public interest.

### Fishing Rafts

Wis. Stat. §30.126, governs the use of fishing rafts. Generally, a fishing raft is defined as a raft or float used for fishing which is not normally used for navigation and is normally retained in place by means of a permanent attachment (such as poles or cables) to the shore or bed of the waterway. <sup>45</sup> In general, the statutes prohibit the use of fishing rafts except for certain locations in Wisconsin including portions of the Mississippi and Wolf Rivers. <sup>46</sup> Special state and local regulations govern the use of such fishing rafts. <sup>47</sup>

### **Swimming Rafts**

Swimming rafts would normally be subject to the same requirements as ski jumps and other structures noted above. However, Wis. Stat. §30.13(1m) allows the use of certain swimming rafts without a permit. This section provides that a riparian may place a swimming raft in a navigable waterway for swimming and diving without a permit under §30.12 under the following conditions:

- It does not interfere with public rights and navigable waters.
- It does not interfere with rights of other riparian proprietors.
- It is placed within 200 feet of shore.

If these conditions cannot be met, a person can still seek an individual permit under §30.12(2).

### Fords and Boat Landings

A riparian owner may obtain a permit under Wis. Stat. §30.12(3) to construct a ford to cross a navigable stream. This permit can be obtained without a public hearing upon a showing that the ford will not materially impact navigation or be detrimental to the public interest. The ford may consist of crushed rock or gravel, reinforced concrete planks, adequately secured timbers or similar materials placed on the bed of a navigable stream for the purpose of developing a water crossing. An equal amount of material must be removed from the streambed to preserve the stream's hydraulic capacity. A similar permit is available for the purpose of building a boat landing.

Alternatively, a riparian owner can seek authorization for a ford under the DNR's general permit authority if the project meets certain design criteria established by rule.<sup>50</sup> These regulations specify the width of the ford, the slope, thickness, and other locational and design requirements. If a ford cannot meet those provisions, an applicant can apply for an individual permit under §30.12(3).

### **Bridges and Culverts**

The construction of bridges is regulated under Wis. Stat. §30.123. <sup>51</sup> By statutory definition, the term bridge includes culverts. No person may construct or maintain a bridge in, on or over navigable waters unless a permit under §30.123 has been issued. This permit can be obtained upon evidence of permission from the riparian owner and a demonstration that the bridge will not be an obstruction to navigation, adversely affect the flood flow capacity of the stream, or be detrimental to the public interest.

On receipt of a complete application, the DNR follows the general Chapter 30 public notice and hearing provisions. However, no notice or hearing is required for bridges that cross navigable waters less than 35 feet wide. Regulations governing design standards for bridges are also established by rule.<sup>52</sup>

These requirements are primarily applicable to private bridges. Municipalities which construct highway bridges are governed by standards developed under Wis. Stat. §84.01(23). Department of Transportation (DOT) activities which would otherwise require a permit under §30.12 have a qualified exemption under §30.12(4) which establishes a liaison procedure through which environmental issues and floodplain zoning are resolved.

## Dredging, Construction and Alteration of Waterways

### **Dredging Requirements**

The removal of material from the beds of a stream or lake requires a permit or contract under Wis. Stat. §30.20. This requirement applies regardless of whether the lake or stream is navigable.<sup>53</sup>

Contracts for removal apply to any removal of material from the bed of a natural navigable lake or from the bed of an outlying water of the state.<sup>54</sup> A contract is used even where the removal of material is not for resale. In essence it functions like a permit, but has an additional potential purpose of requiring the permittee to pay the state for extracted materials, because the state owns the lakebed.<sup>55</sup>

A more traditional permit mechanism applies for the removal of material from the bed of streams.<sup>56</sup> Where a permit is required, the only standard is that the permit be consistent with the public interest in the water involved.

Even though this section applies to nonnavigable as well as navigable waterbodies, an exception is provided for the removal of material from the bed of a farm drainage ditch which was not navigable before ditching. However, the general exemption for farm drainage ditches would not apply if there is a long-term adverse effect on cold water fishery resources or fish spawning beds or nursery areas.<sup>57</sup>

## Construction and Alteration of Waterways

Several sections govern work which creates or alters waterways. The rules which apply depend on whether the waterway affected is natural or artificial and on the nature of the work proposed.<sup>58</sup>

Any work to change or straighten a *natural* navigable stream requires a permit under Wis. Stat. §30.195. This section provides that the DNR shall grant a permit to the owner of land to change the course of or straighten a navigable stream if such a change will improve the economic or aesthetic value of the owner's land, and will not adversely affect the flood flow capacity of the stream, be detrimental to public rights or be detrimental to the rights of other riparians located on the stream. The permit may be granted on the DNR's own motion after its investigation or after a public notice and hearing.

Wis. Stat. §30.19(1)(a) requires a permit for the construction, dredging or enlargement of an *artificial* waterway, canal, channel, ditch, lagoon or pond where the purpose is ultimate connection with an existing navigable stream or lake *or* where any part of the *artificial* waterway is located within 500 feet of the OHWM of an existing navigable stream or lake.<sup>59</sup> These projects are often generically referred to as "enlargements," but can include the creation of dug ponds as well as constructing a channel or ditch. A permit under this section can be issued without a hearing.

This subsection does not apply to dredging in *natural* waters because such activities are governed by Wis. Stat. §30.20. <sup>60</sup> In addition, this section does not authorize the connection of a channel or ditch to a drainage district ditch. <sup>61</sup>

Wis. Stat. §30.19(1)(b) provides that the actual connection of a *natural or* artificial waterway with an existing navigable water also requires a permit. Such a permit can be issued only after notice and opportunity for a hearing.

Section 30.19 does not apply to agricultural uses of land, certain lakes or streams in Milwaukee County, or work to maintain the original dimensions of an enlargement authorized under this section.

The DNR can issue a §30.19 permit if it finds:

- The project will not injure public rights or interests including fish and game habitat.
- The project will not cause environmental pollution.
- Any enlargement conforms to the requirement of laws for sanitation and for the platting of land (including provisions requiring public access).
- No material injury to the rights of any riparian owners on any body of water affected will result.

The DNR must provide that all artificial waterways constructed under this section which are connected to navigable waterways be deemed to be public waterways. The DNR can also impose other conditions it finds necessary to protect public rights and interests.<sup>62</sup>

Under general common law principles, the bed of any such artificially created waterway remains with the owner of the land. However, once an artificial navigable waterway is connected to a natural navigable water, the public has access to the water for all public trust uses.<sup>63</sup>

### **Surface Water Withdrawal**

In a water abundant climate such as Wisconsin, normal water withdrawal is usually not a concern. One of the basic rights of a riparian is the right to the reasonable use of water including withdrawal for consumptive purposes. <sup>64</sup> However, the withdrawal of surface water is subject to regulation by DNR in two circumstances: diversions for irrigation or to maintain water levels and large scale diversions. Water diversions for other purposes do not require a permit. <sup>65</sup>

## Diversions for Irrigation or to Maintain Water Levels

Wis. Stat. §30.18(2)(a) requires a permit for water diversion for two types of activities:<sup>66</sup>

- Diversion of water from a stream if the diversion is for the purpose of maintaining or restoring the normal level of a navigable lake or the normal flow of a navigable stream.
- Diversion of water from a stream if the diversion is for the purpose of agriculture or irrigation (including watering plants or grass).

The permits required for diversions from streams apply to nonnavigable as well as navigable waters.<sup>67</sup> However, the cranberry law exempts cranberry bogs from regulation under §30.18. <sup>68</sup>

If a permit is required, an application must be submitted to the DNR specifying the location of the diversion and riparian status of land to which the water is to be diverted, the means by which the water will be diverted, the amount to be diverted, the period when the diversion will occur, plans, maps and other information. For diversions of water from streams for agriculture or irrigation, statements of consent must be obtained from all riparian owners who are making beneficial use of the water to be diverted.

Upon receipt of a completed application, the DNR will follow the standard Chapter 30 notice and hearing requirements except that notice must also be sent to persons upon whose land water diversion structures will be located and to downstream towns, villages and cities.<sup>71</sup>

The DNR shall issue a permit for diversion from streams if the DNR concludes that the proposed diversion will not injure any public rights in navigable waters and that the diverted water is surplus water or, if it is not surplus water, all riparians who may be adversely affected by the diversion have consented.<sup>72</sup>

The DNR also has independent authority to raise water levels in any navigable lake or stream for conservation purposes.<sup>73</sup> If any lands are damaged by raising water levels and the DNR cannot acquire rights to flood such lands by agreement with the owner, it can acquire such rights by condemnation.<sup>74</sup>

# Large Scale Diversions

Large scale diversions of water from a lake or stream resulting in a water loss averaging 2,000,000 gallons per day in any 30 day period above the person's authorized base level of water loss require a permit under Wis. Stat. §30.18(2)(b). 75

Approval for large scale diversions from streams or lakes must meet the standards under Wis. Stat. §144.026. <sup>76</sup> If a large scale diversion involves activities regulated under Wis. Stat. §30.18(2)(a), discussed above, those standards must also be met. Additional restrictions apply to a new or increased diversion of 5,000,000 gallons per day in any 30-day period from the Great Lakes basin to another water basin.<sup>77</sup>

Permits contain reporting requirements and other conditions on water use.<sup>78</sup> Any plans for canals or structures are subject to separate approval by the DNR applying appropriate statutory standards.<sup>79</sup>

# **Boating Regulations**

Subchapter V of Wis. Stat. ch. 30 provides for extensive state regulation of boating activities. These regulations include boat registration and title, regulation of boating equipment, regulation of boating conduct and operation and numerous other items. The DNR has, pursuant to this authority, enacted rules governing boat regulation and registration requirements.<sup>80</sup>

Local regulation of boating is specifically limited by statute.<sup>81</sup> In general, a town, village, city or public inland lake district may enact ordinances which are in strict conformity with state statutes and rules.<sup>82</sup> It may also adopt additional local regulations on waters within its jurisdiction if the regulation is not contrary to or inconsistent with state laws and if it relates to the equipment, use or operation of boats. Any such regulation relating to lakes can only be valid if all towns, cities and villages having jurisdiction on the lake have enacted an identical local regulation. Counties may adopt local regulations on any river or stream within its jurisdiction.<sup>83</sup> Local regulations pertaining to equipment use or operation of boats are subject to advisory review by the DNR.<sup>84</sup>

Specific provisions address DNR supervision of municipal mooring and designated mooring area ordinances.<sup>85</sup> Other provisions address local regulation of seaplances, water safety patrols and icebound waters.<sup>86</sup>

# Fish and Aquatic Life Management

## Regulation of Fishery Resources

The DNR is charged with the management of fishery resources in Wisconsin. Its stated goal is to provide opportunities for the optimum use and enjoyment of Wisconsin's aquatic resources both sport and commercial.<sup>87</sup> The Legislature has given the DNR broad authority in this area. Among the key components of the DNR's regulatory and management programs are:

- regulation of private fishing through issuance of licenses, restrictions on methods, times of harvest, size and quantity of fish taken, 88
- regulation of commercial fishing,89
- establishment of fish refuges and protection of endangered aquatic species, 90
- propagation of fish through state fish hatcheries.<sup>91</sup>

While the state has taken a preeminent role in the management of the fishery resource, there are specific provisions that allow private fish management subject to state permit. However, absent a permit granted pursuant to these sections, the stocking or introduction of fish is prohibited. In particular, individuals may undertake the following activities:

- Remove, destroy or introduce fish in a lake under a private management permit if the person or persons applying for the permit own all of the land bordering the navigable lake. 92
- Construct and operate a fish hatchery under a private fish hatchery license. 93
- Stock or introduce fish or spawn as allowed by a permit.<sup>94</sup>
- In addition to these rights, municipalities may also establish municipal fish hatcheries under §29.536.

# **Aquatic Plant Management**

The DNR is authorized under several sections to control aquatic nuisances through the use of aquatic herbicides or other means. Recent DNR educational and management efforts have centered on the control of watershed sources of nutrients that promote nuisance aquatic plant growth, the protection of native aquatic plants and the prevention of Eurasian water milfoil.<sup>95</sup>

The DNR has general authority to supervise chemical treatment of waters for the suppression of algae, aquatic weeds, swimmer's itch and other nuisance producing plants and organisms. <sup>96</sup> Local units of government may not prohibit the application of such chemicals where they have been authorized by DNR. <sup>97</sup>

The cutting of weeds in navigable waters and not removing such weeds is deemed a nuisance and subject to enforcement by DNR. 98 Moreover, the state has the authority in certain areas to cut aquatic vegetation without removing the vegetation for the purpose of providing waterfowl nesting, brood and migration habitat. 99

## **Notes**

The placement of certain structures such as bridges, dams, and causeways is regulated under 33 U.S.C. §401, Section 9 of the Rivers and

<sup>&</sup>lt;sup>1</sup> Wis. Stat. §144.26.

<sup>&</sup>lt;sup>2</sup> See Chapter 3 for a discussion of local jurisdictional issues.

<sup>&</sup>lt;sup>3</sup> Wis. Stat. §§33.23, 33.24.

<sup>&</sup>lt;sup>4</sup> Wis. Stat. §§33.28-33.305.

<sup>&</sup>lt;sup>5</sup> Wis. Stat. §§33.31, 33.32.

<sup>&</sup>lt;sup>6</sup> Wis. Stat. §§30.77(3), 30.78, 30.81, 66.119, 66.12, as amended by 1993 Wis. Act 167.

<sup>&</sup>lt;sup>7</sup> Wis. Stat. §33.22(3) as amended by 1993 Wis. Act 167. Town sanitary district powers are specified in Wis. Stat. §60.77 and include the powers to contract, issue rules or orders, administer the private sewage system program if authorized, construct and maintain sewer and water supply systems and provide for chemical or mechanical treatment of waters for specified purposes.

<sup>&</sup>lt;sup>8</sup> Wis. Stat. §§33.03, 33.11.

<sup>&</sup>lt;sup>9</sup> Wis. Stat. §33.16. The administration of projects involving state technical and financial aid is governed by Wis. Admin. Code ch. NR 60. Regulations governing Lake Management Planning Grants and Lake Protection Grants are contained in Wis. Admin. Code. chs. NR 119 and 191, respectively.

 $<sup>^{10}</sup>$  The Rivers and Harbors Act of 1899, 30 Stat. 1151 (codified as amended at 33 U.S.C. §403).

<sup>&</sup>lt;sup>11</sup> 33 C.F.R. pt. 322.

<sup>12</sup> The COE and DNR have developed a general permit which effectively delegates to DNR primary authority to issue permits which fall under joint jurisdiction of the COE and DNR. This covers permits under §10 of the Rivers and Harbors Act and §404 of the Clean Water Act. *See*, "Coordination Agreement Between the St. Paul District Corps. of Engineers and the State of Wisconsin Department of Natural Resources, General Permit Number GP-001-WI," April 4, 1984. The latest version of the permit was issued February 11, 1994.

Harbors Act. Under this section, activities in waters located entirely in Wisconsin can be permitted by DNR without a federal permit provided the plans for such structures are submitted and approved by COE or the Department of Transportation.

```
13 33 U.S.C. §1344.
```

- <sup>14</sup> *United States v. Riverside Bayview Homes*, 474 U.S. 121, 88 L. Ed. 2d 419, 106 S. Ct. 455 (1985).
- <sup>15</sup> Swanson v. United States, 789 F.2d 1368 (9th Cir. 1986).
- <sup>16</sup> Hoffman Homes, Inc. v. Administrator, USEPA, 999 F.2d 256 (7th Cir. 1993); State of Utah By & Through Div. of Parks v. Marsh, 740 F.2d 799 (10th Cir. 1984).
- <sup>17</sup> 33 C.F.R. §328.3; 51 Fed. Reg. 41217 (Nov. 13, 1986).
- $^{18}$  33 C.F.R. §323.2(d) as amended at 58 Fed. Reg. 45035; the so-called Tulloch rule.
- 19 Issues associated with discharges to wetlands are discussed in Chapter 10. For a discussion of the extent to which §404 of the Clean Water Act applies to activities such as draining, see, *Save Our Community v. U.S. Environmental Protection Agency*, 971 F.2d 1155 (5th Cir. 1992).
- <sup>20</sup> See note 12.
- <sup>21</sup> Wis. Stat. §30.01(5).
- <sup>22</sup> Wis. Stat. §30.01(8).
- <sup>23</sup> Northern Pine Land Co. v. Bigelow, 84 Wis. 157, 54 N.W. 496 (1893); McCarthy v. Murphy, 119 Wis. 159, 96 N.W. 531 (1903).
- 24 Wis. Stat. §30.13(3).
- <sup>25</sup> Wis. Stat. §30.13(4)(c).
- $26~\rm Wis.$  Stat. §30.13(3). Bulkhead lines may be established under Wis. Stat. §30.11. See discussion in Chapter 1.
- <sup>27</sup> Wis. Stat. §§30.13(4), (5).
- <sup>28</sup> Wis. Stat. §30.13(1).

- 29 Wis. Stat. §30.131. This section was applied in *Godfrey Co. v. Lopardo*, 164 Wis. 2d 352, 474 N.W.2d 786 (Ct. App. 1991). This section is exempted from the provision in 1993 Wis. Act 167, Wis. Stat. §30.133, prohibiting certain riparian easements.
- <sup>30</sup> Wis. Admin. Code §NR 326.05. Solid piers may be permitted only on certain waters such as the Great Lakes, Mississippi, portions of the Fox River and Lake Winnebago. Wis. Admin. Code §NR 326.04(3)(a).
- 31 Holders of riparian easements cannot apply for such permits. *Stoesser v. Shore Drive Partnership*, 172 Wis. 2d 660, 670, 494 N.W.2d 204 (1993); *Cassidy v. Dep't of Natural Resources*, 132 Wis. 2d 153, 161, 390 N.W.2d 81 (Ct. App. 1986).
- <sup>32</sup> Wis. Admin. Code §NR 326.04(1).
- <sup>33</sup> These methods are outlined in Wis. Admin. Code §NR 326.07 and discussed in *Borsellino v. Kole*, 168 Wis. 2d 611, 484 N.W.2d 564 (Ct. App. 1992) and *Nosek v. Stryker*, 103 Wis. 2d 633, 309 N.W.2d 868 (Ct. App. 1981).
- <sup>34</sup> Other methods including the apportionment of the line of navigation method has been applied to equitably allocate shorelines on irregular parcels. Wis. Admin. Code §NR 326.07(2)(a); *Thomas v. Ashland, Siskiwit & Iron River Logging Railway,* 122 Wis. 519, 524, 100 N.W. 993 (1904).
- <sup>35</sup> This method was illustrated in *Nosek*, 103 Wis. 2d at 635, and *Rondesvedt v. Running*, 19 Wis. 2d 614, 121 N.W.2d 1 (1963). This method can, however, be used even when the property lines are not at right angles. *Borsellino*, 168 Wis. 2d at 617-18.
- 36 This method was applied in *Nosek*, 103 Wis. 2d at 636. Variations on this method referred to as the Knitter method or colonial method are codified in Wis. Admin. Code §NR 326.07(2)(b). *See*, *Borsellino*, 168 Wis. 2d at 615 and *Godfrey*, 164 Wis. 2d at 359 for additional applications of this method.
- <sup>37</sup> Wis. Admin. Code §NR 326.07(2)(b).
- $^{38}$  Issues concerning management of water uses discussed in J. Kusler, "Carrying Capacity Controls for Recreational Water Uses,"1973 Wis. L. Rev. 1.
- <sup>39</sup> Pier Planner, WDNR WZ-017-93.
- 40 Wis. Stat. §30.12(3)(a)8.

- $^{41}$  Such structures are referred to as dry fire hydrants and are authorized by Wis. Stat. §30.12(3)(a)7.
- 42 Wis. Stat. §30.12(3)(a)2.
- 43 Wis. Stat. Sec.30.12(3)(a)2m, and 30.12(3)(bn).
- $^{44}$  This specific issue was addressed in the case of *State v. Bleck,* 114 Wis. 2d 454, 338 N.W.2d 492 (1983), in which case the court held that a ski jump was a structure subject to the requirements of §30.12 even though it was a temporary structure.
- <sup>45</sup> Wis. Stat. §30.01(1p).
- <sup>46</sup> Wis. Stat. §30.126.
- 47 Wis. Admin. Code ch. NR 324.
- <sup>48</sup> Wis. Stat. §30.12(3)(a)4.
- 49 Wis. Stat. §30.12(3)(a)5.
- <sup>50</sup> Wis. Admin. Code §NR 322.06.
- <sup>51</sup> Wis. Stat. Sec. 30.01(1g).
- <sup>52</sup> Wis. Admin. Code ch. NR 320.
- <sup>53</sup> State v. Dwyer, 91 Wis. 2d 440, 283 N.W.2d 448 (Ct. App. 1979).
- 54 An outlying water means Lake Superior, Lake Michigan, Green Bay, Sturgeon Bay, Sawyer's Harbor and the Fox River from its mouth up to the dam at De Pere. Wis. Stat. §§30.01(4r), 29.01(11).
- <sup>55</sup> Wis. Admin. Code ch. NR 346 establishes dredging contract fees, while NR 347 establishes sediment sampling, monitoring and disposal evidence for dredging projects. *See also, Angelo v. Railroad Commission*, 194 Wis. 543, 217 N.W. 570 (1928).
- $^{56}$  Wis. Stat. §30.20(1). Wis. Admin. Code ch. NR 340 contains permit application procedures and requirements for removal of materials from navigable waters.
- <sup>57</sup> Wis. Stat. §30.20(1)(c).

- 60 R. W. Docks and Slips v. Department of Natural Resources, 145 Wis. 2d 854, 429 N.W.2d 86 (Ct. App. 1988).
- 61 See, Wis. Stat. §88.31 discussed in Chapter 7.
- 62 Wis. Stat. §30.19(4) and (5).
- $^{63}$  Klingeisen v. DNR, 163 Wis. 2d 921, 927, 472 N.W.2d 603 (Ct. App. 1991). This rule is codified in Wis. Stat. §30.19(5). See discussion in Chapter 2.
- 64 State ex rel. Chain O'Lakes v. Moses, 53 Wis. 2d 579, 582, 193 N.W.2d 708 (1972); Omernick v. Department of Natural Resources, 71 Wis. 2d 370, 373, 238 N.W.2d 114 (1976). For additional discussion of water diversion issues, see, G. Waite, "Beneficial Use of Water in a Riparian Jurisdiction," 1969 Wis. L. Rev. 864; Wisconsin Water Diversion Law: A Study of Administrative Law, 1959 Wis. L. Rev. 279.
- <sup>65</sup> Large scale withdrawal of groundwater requires a high capacity well permit under Wis. Stat. §144.025(2)(e). Groundwater withdrawal is discussed in Chapter 9.
- 66 Wis. Stat. §30.18(2).
- 67 Omernick v. State, 64 Wis. 2d 6, 13, 218 N.W.2d 734 (1974).
- <sup>68</sup> Wis. Stat. §94.26; *State v. Zawistowski*, 95 Wis. 2d 250, 290 N.W.2d 303 (1980).
- 69 Wis. Stat. §30.18(3)(a)1.
- 70 Wis. Stat. §30.18(3)(a)3.
- 71 Wis. Stat. §30.18(4).
- 72 Wis. Stat. §30.18(5).
- 73 Wis. Stat. §30.18(8).
- 74 Id.

<sup>&</sup>lt;sup>58</sup> See, Wis. Admin. Code ch. NR 340 for permit requirements that apply to permits under Wis. Stat. §§30.19, 30.195 and 30.20.

<sup>&</sup>lt;sup>59</sup> Wis. Stat. §§30.19(1)(a) and (b).

```
^{75} "Authorized base level of water loss" is defined in Wis. Stat. \$144.026(1)(b).
```

- 77 Wis. Stat. §144.026(5)(b).
- <sup>78</sup> Wis. Stat. §30.18(6).
- <sup>79</sup> Wis. Stat. §30.18(7).
- <sup>80</sup> Wis. Admin. Code ch. NR 5. For a general discussion of management of boating and related water uses, *see*, J. Kusler, "Carrying Capacity Controls for Recreation Water Uses," 1973 Wis. L. Rev. 1; R. Cutler, "Boating Regulations: State as Trustee of Navigable Waters," 1965 Wis. L. Rev. 311.
- 81 Wis. Stat. §30.77.
- 82 Wis. Stat. §30.77(3).
- 83 Wis. Stat. §30.77(3)(b).
- 84 Wis. Stat. §§30.77(2) and (3).
- 85 Wis. Stat. Sec. 30.772 and 30.773.
- <sup>86</sup> Wis. Stat. Sec. 30.78, 30.79 and 30.81.
- 87 Wis. Admin. Code §NR 1.01.
- $^{\mbox{\footnotesize 88}}$  Wis. Admin. Code chs. NR 20-23, Wis. Stat. §§29.14-29.174.
- 89 Wis. Stat. §29.33; Wis. Admin. Code ch. NR 25.
- <sup>90</sup> Wis. Stat. §29.415.
- <sup>91</sup> Wis. Stat. §29.51.
- <sup>92</sup> Wis. Stat. §29.513.
- 93 Wis. Stat. §29.52.
- <sup>94</sup> Wis. Stat. §29.535.

 $<sup>^{76}</sup>$  Regulations implementing Wis. Stat. §144.026 are contained in Wis. Admin. Code ch. NR 142.

96 Wis. Stat. §144.025(2)(i); Wis. Admin. Code §NR 107.02. Restrictions on the use of certain "limited use pesticides" on land and water are set forth in Wis. Admin. Code ch. NR 80. The Department of Agriculture Trade and Consumer Protection is however the primary agency responsible for pesticide regulation. *See*, Wis. Stat. §94.69 and Wis. Admin. Code ch. Ag 29.

97 *Wisconsin's Envtl. Decade v. DNR*, 85 Wis. 2d 518, 271 N.W.2d 69 (1978), wherein the court found that the City of Madison could not restrict the use of aquatic herbicides in Lake Mendota when those herbicides were authorized under this section by DNR.

<sup>&</sup>lt;sup>95</sup> See, Wis. Admin. Code §NR 107.01.

<sup>98</sup> Wis. Stat. §30.125. See also, Wis. Stat. §§66.955-66.97.

 $<sup>^{99}</sup>$  Wis. Stat.  $\S 30.124(1) (a).$  The cutting of wild rice is limited under Wis. Stat.  $\S 29.34.$ 

### **CHAPTER 6**

# Dams and Flowages

This chapter addresses dams and flowages, including regulation of lake levels. Related issues associated with artificial channels and drainage ditches are addressed in Chapter7.

# Agencies Regulating Dams, Flowages and Artificial Ponds

Historically, certain types of dams such as mill and cranberry dams were encouraged under state law to aid in the development of the state. Federal and state law also encouraged construction of power dams and flood control dams. Today, there are over 3,500 dams in Wisconsin. While some of the laws encouraging dams continue, current regulations recognize that construction and operation of dams also have the potential to significantly affect the environment, impair public navigational rights, and present threats to public safety.<sup>1</sup>

The DNR is the primary agency that regulates dams and flowages in Wisconsin.<sup>2</sup> As set forth in greater detail below, the DNR requires permits for creating, maintaining and removing dams in Wisconsin. On the federal level, the United States Corps of Engineers (COE) requires permits for construction of dams on navigable waters. In addition, certain power dams in Wisconsin are licensed by the Federal Energy Regulatory Commission (FERC).

While the maintenance and operation of dams is heavily regulated, the rights of access and use of the waters created by dams is largely a matter of common law in Wisconsin. That common law is impacted by several specific statutes relating to water powered mills and cranberry bogs (described below).

Artificial ponds created by means other than dams are regulated by the DNR under Wis. Stat. ch. 30. Those regulations and related common law issues are discussed in Chapter 5.

# Regulations that Apply to the Construction and Operation of Dams

# **General State Law Requirements**

Any person intending to construct, operate or maintain a dam on a navigable stream must obtain a permit from the DNR.<sup>3</sup> Permits are not required for dams across non-navigable streams but such dams are still subject to DNR requirements including plan approval.<sup>4</sup> Permit applications must include detailed information about the location and design of a dam and the potential area affected.<sup>5</sup> Upon receipt of an application for a permit, the DNR may order a hearing or it may proceed without a public hearing unless a request is filed.<sup>6</sup>

The DNR may grant the permit if the proposed dam is in the public interest considering ecological, aesthetic, economic and recreational values. The DNR is given specific authority to deny a permit if the river in its natural state offers greater recreational and scenic value, and the economic need of electric power does not outweigh those values. A similar process applies if an owner of an existing dam wishes to raise or enlarge the dam. 8

In addition to the substantive requirements for obtaining a permit for a dam, an applicant must demonstrate proof of financial ability to maintain it.<sup>9</sup>

No property transfer or assignment of any permit granted to construct or operate a dam is effective absent DNR approval. DNR approval. Among other things, the DNR must receive a certified copy of any transfer or assignment and determine that the transferee has demonstrated financial responsibility and that the transfer does not constitute an unlawful trust. Approval will not be given for transfers to foreign corporations or for transfers from municipalities to individuals.

In addition to the obligations imposed by permit, the statutes also impose general obligations on the owners of dams whether subject to DNR permit or not. These general obligations require that the dams be operated to protect public rights, to preserve life, health and property and that dams be maintained in good repair and condition. As discussed below, dams may not be removed except on approval of the DNR. The Department also retains the ability to order removal of standing or fallen timber and brush in the flowed area prior to or subsequent to the erection of the dam.

# Special State Provisions for Mill Dams and Cranberry Dams

Special provisions apply to mill dams and cranberry bog dams under Wisconsin law.

The Mill Dam Act was initially adopted in 1840 and authorized the erection of dams on non-navigable streams to develop a head of water to operate mills. In addition, the law authorized the flowage of water on to neighboring property subject only to payment for the lost value of the property. The owner of land onto which water was flowed could not object to the flowage. Under the pre-1911 definition of navigability, this provision authorized the erection of a substantial number of mill dams throughout the state. The Mill Dam Act was repealed and reenacted several times in the 1800's and now appears in ch. 31 under the authority of DNR.<sup>13</sup>

Today, this law has little continuing relevance for new dams. <sup>14</sup> The most significant continuing impact of the law is from mill dams that were erected years ago and now need to be maintained or removed. These issues will be discussed later in this chapter.

In 1867, the Wisconsin Legislature created a law modeled after the Mill Dam Act to encourage the development of cranberry bogs. That law provided that a person owning land adapted to the culture of cranberries could build and maintain such dams and ditches as was necessary for the purpose of providing water for such lands. However, the person whose lands were overflowed or injured by the dam has a right to seek compensation for damages under the procedure set by statute. The cranberry law remains on the books to this day and is still used and defended by the cranberry industry in Wisconsin. 16

The flowage rights authorized by the cranberry law do not supersede public rights. As a result, a cranberry flowage cannot damage drainage ditches authorized by a drainage district.<sup>17</sup> However, recent cases have confirmed that persons constructing and operating dams pursuant to the cranberry law are not subject to many of the regulatory requirements imposed by ch. 31 administered by DNR.<sup>18</sup>

# Federal Law Requirements

As noted above, the placement of structures or fill such as dams or dikes in navigable waters of the United States requires permits from the COE.<sup>19</sup> Specific regulations apply to the erection of dams and dikes.<sup>20</sup>

In addition to the COE requirements relating to the erection of dams, FERC licenses dams generating power on navigable waters. <sup>21</sup> FERC licenses were originally issued for 50 years and are subject to renewal. Of the 3500 dams in Wisconsin, only 150 produce hydropower and, of these, 81 are subject to FERC regulation.

While the original licensing requirements focused on assessment of the plant's ability to generate power, the Electric Consumer's Protection Act passed in 1986 added environmental criteria in the relicensing process. Now, FERC must also give consideration to non-power issues such as fish and wildlife habitat, recreational use and environmental quality before deciding whether to grant or reissue a FERC license.<sup>22</sup>

# Public and Private Rights in Flowages

# Rights of the Dam Owner to Create a Flowage

In most cases a dam creates an impoundment of water, or flowage. Apart from regulatory requirements on dams, the owner of a dam must obtain the legal right to place the water on the lands in back of the dam, including seasonally high water and floods. Typically, this is accomplished through one of three means.

First, the dam owner can be granted a property right in the lands to be flowed. In some cases, the dam owner simply owns the lands outright. In other cases, however, it is not feasible to purchase all of the land to be flowed. In such cases, a dam owner can obtain what is known as a flowage easement. A flowage easement is a right or a privilege granted by the property owner to the dam owner and attaches to the land upon which the dam is constructed.<sup>23</sup> Thus, flowage easements transfer with any transfer of land upon which the dam is located.

Second, flowage rights can be obtained through operation of a statute such as the Mill Dam Act or the Cranberry law described above.

Finally, flowage rights may be obtained through "prescription." This means that if the lands have been flowed for more than 20 years in an "open, notorious and continuous" fashion, a right to continue the flowage is created. 24 Such a right cannot, however, be obtained against certain state owned lands. 25

In the absence of a title claim, a statutory right, or prescriptive right or some other agreement, the dam owner cannot lawfully flow water on lands regardless of whether a permit has been obtained from DNR.<sup>26</sup> Of course, a permit for a new dam will not issue without proof of flowage rights.<sup>27</sup>

# Public and Private Rights to Flowed Lands

Artificially created waterbodies such as flowages create special issues concerning property ownership and public access. These rules were described in Chapter 2 and are briefly summarized below.

First, where a navigable stream has been dammed to create a flowage, the rights applicable to streams apply. Thus, the riparian property owner continues to own the newly formed flowage bed to the center of the original streambed. Although the new flowage may function as a lake, the lake bed does not pass to the state.<sup>28</sup> However, the public has immediate and full rights of access to use of the flowage just as it would have to use of the original navigable stream.<sup>29</sup>

Second, where an existing natural lake has been enlarged by the erection of a dam, the state retains its ownership of the original lake bed and the riparian property owners retain the right of ownership to the original ordinary high water mark. Again, the public has immediate rights of access and use to the entire waterbody so created.<sup>30</sup>

Finally, where a dam creates a flowage from a non-navigable stream, the title of the land remains with the property owner. Access to such a flowage is limited to that allowed by the owner unless the flowage is connected to a natural navigable water. The theory is that since the public does not have access to non-navigable streams, it should not have access to a flowage created from a non-navigable stream.<sup>31</sup> Of course, the owner's consent to public use could create an implied right of public use.<sup>32</sup> Similarly, if the flowage is connected to a natural navigable water, the flowage would be declared a public water as a condition to receiving a §30.19 permit even if actual access was limited.

## Removal and Abandonment of Dams

Once a dam has been established, the neighboring property owners and the public often rely on the existence of the waterbody that has been created. As a result, the removal of dams, particularly those which have been in existence for long periods of time, can be disruptive. At the same time, dams can be costly to maintain and a failure to properly maintain a dam can threaten public safety. Statutory and common law provisions affect the ability of a person to remove a dam.

# Regulatory Restrictions on Dam Removal

The statutes require that a dam may not be abandoned, removed or altered without obtaining a permit from the DNR.<sup>33</sup> Such a permit requires an application, public notice and a hearing. The DNR may grant or deny the permit subject to conditions it deems reasonably necessary to preserve public rights in the navigable waters, to promote safety and to protect life, health and property.<sup>34</sup>

Except in cases of immediate and significant hazards, the DNR provides a public notice and opportunity for a public hearing prior to seeking or causing the removal of a dam. If opposition is registered, the DNR defers action on the application for 120 days after the hearing. The hearing where a dam has been abandoned, the DNR may have it removed upon giving 60 days notice to the owner or by publishing a notice. The hearing where the hearing are the hearing and the hearing of the hearing are the hearing and the hearing are the hearing and the hearing are the hearing and the hearing are the hearing are the hearing and the hearing are the hearing and the hearing are the hearing are the hearing and the hearing are the hearing and the hearing are the hearing and the hearing are the hearing ar

As a practical matter, these procedures allow time for individuals, local governments or public inland lake and rehabilitation districts who have an interest in preserving the flowage to come forward and agree to take over ownership of the dam. To facilitate this process, a financial assistance program is available to municipalities and public inland lake protection and rehabilitation districts for dam maintenance, repair, modification, abandonment and removal.<sup>37</sup> Under this provision, the state may provide up to 50 percent of the cost of a particular project.

# Private Rights in Maintaining Dams

Apart from regulatory requirements, the courts have in some cases held that neighboring landowners who have relied on the water created by the dam may have a right to seek to have the dam continued. In general, if an artificial body of water is created and maintained for at least 20 years, the owners have a right to have that water level continued if they have reasonably relied on its use.<sup>38</sup> Other cases, however, note the practical problems of forcing a dam owner to make repairs particularly if the owner is bankrupt.<sup>39</sup>

# **Regulation of Lake Levels**

As noted in Chapter 5, the DNR has general authority under Wis. Stat. §30.18(8) to raise water levels in navigable lakes and streams for conservation purposes. Wis. Stat. ch. 31 provides the DNR with additional authority to "regulate and control the level and flow of water on all navigable waters" as part of its authority to regulate dams. <sup>40</sup> Pursuant to this authority, the DNR may order benchmarks to be erected, establish gauging stations to designate maximum and minimum flow levels, and require records of water levels to be maintained.

The statutes require that a person maintaining a dam on a navigable stream pass at least 25 percent of the natural low flow of water at all times except where the water is discharged into a lake, mill pond, storage pond or cranberry marsh.<sup>41</sup> Lake levels can be enforced by DNR order if a complaint is filed with the DNR.<sup>42</sup>

Reduction in water levels may be ordered if the dam is determined to be unsafe. 43 Water levels could also be affected by DNR orders regarding allowable diversions from streams or lakes under Wis. Stat. §30.18. 44

### Notes

<sup>1</sup> The scope and purpose of the DNR's regulatory authority over dams is set forth in Wis. Stat. §31.02(1). It has long been recognized that the state may refuse permission to a riparian owner to build a dam or may conditionally approve such structures. *City of Baraboo v. Railroad Comm.*, 195 Wis. 523, 218 N.W. 819 (1928).

<sup>2</sup> Historically, because of the relationship between dams to transportation and commerce, dams were regulated in Wisconsin by the Railroad Commission and then subsequently by the Public Service Commission. The Wisconsin Department of Natural Resources undertook these functions in 1967 when the Department was reorganized from the Conservation Department and other agencies. *See*, 1967 Wis. Laws ch. 75.

<sup>3</sup> Wis. Stat. §31.01(6). In addition to the general permit application requirements in §31.05, maps and profiles are required under Wis. Stat. §31.12. Power dams require additional application information. Wis. Stat. §31.08. Dam design and construction standards are contained in Wis. Admin. Code ch. NR 333.

<sup>4</sup> Wis. Stat. §31.31. Dams on non-navigable streams are subject to the general DNR authority under §31.02; plan review under §31.12; general obligation to maintain dams under §31.18; DNR jurisdiction to inspect dams and issue orders under §31.19; requirement for nuisance abatement under §31.25; and responsibility for civil liabilities under §31.26.

<sup>5</sup> Wis. Stat. §§31.02 and 31.05. For existing dams constructed in or across navigable waters without legislative permission prior to 1915, a permit to operate and maintain the dam is required. Wis. Stat. §31.07. The permit applicant must provide information concerning construction, location and operation of the dam and is subject to the same hearing procedure as applications to construct new dams. A permit for an existing dam is granted if the DNR finds that such operation and maintenance does not materially obstruct existing navigation, violate other public rights and will not endanger life, health or property. Wis. Stat. §31.08. Proof of financial ability to maintain the dam is also required.

<sup>6</sup> Wis. Stat. §31.06.

<sup>7</sup> Wis. Stat. §31.06(3). *See, Daly v. National Resources Board,* 60 Wis. 2d 208, 208 N.W.2d 839 (1973) which discusses the application of these criteria in granting a permit, over the objections of various citizens and landowners.

<sup>&</sup>lt;sup>8</sup> Wis. Stat. §31.13.

<sup>&</sup>lt;sup>9</sup> Wis. Stat. §31.14. These requirements can be avoided if the applicant owns or has an option to buy all lands to be flowed by the impoundment, agrees not to convey the dam without DNR approval, and will dedicate a parcel for public access. Wis. Stat. §31.14(3).

<sup>&</sup>lt;sup>10</sup> Wis. Stat. §31.21.

<sup>&</sup>lt;sup>11</sup> Wis. Stat. §31.18.

<sup>12</sup> Id.

<sup>&</sup>lt;sup>13</sup> Wis. Stat. §31.33. For a further discussion of the mill dam act, *see*, A. Kannenberg, *Wisconsin Law of Waters*, 1946 Wis. L. Rev. 345 (1946).

 $<sup>^{14}</sup>$  There is little need for new water driven mills. In addition, the current definition of navigability makes it unlikely that there would be sufficient water for the development of any such mill on a non-navigable stream.

<sup>&</sup>lt;sup>15</sup> Wis. Stat. §§94.26–94.32; A. Kannenberg, 46 Wis. L. Rev. at 356.

<sup>16</sup> Wis. Stat. §§94.35

<sup>17</sup> Cranberry Creek Drainage District v. Elm Lake Cranberry Co., 170 Wis. 362, 174 N.W. 554 (1919).

<sup>&</sup>lt;sup>18</sup> *Tenpas v. DNR*, 148 Wis. 2d 579, 436 N.W.2d 297 (1989). In *Tenpas*, the Court held that the financial responsibility requirements in Wis. Stat. §31.14 did not apply to cranberry bogs. However, its rationale was substantially broader and indicated that other provisions of chapter 31 would likewise be inapplicable to dams under the cranberry law. The exceptions would appear to be the provisions of Wis. Stat. §31.18 discussed above which create obligations on the owner of "any dam," and Wis. Stat. §31.185, which prohibits the removal of dams without a permit.

<sup>&</sup>lt;sup>19</sup> Permits may be required under Section 9 or 10 of the Rivers and Harbor Act of 1899, 33 U.S.C. §§401, 403; and under Section 404 of the Clean Water Act, 33 U.S.C. §1344.

<sup>&</sup>lt;sup>20</sup> See, 33 C.F.R. pt. 321 establishing special regulations for dams and dikes in addition to the general requirements for structures in navigable waters regulated under 33 C.F.R. pt. 322.

- <sup>21</sup> See, Federal Power Act as amended by the Electric Consumers Protection Act, 16 U.S.C. §791a, et seq. This requirement relates to non-federal facilities which meet one of the following four criteria:
  - is located on federally navigable waters;
  - is located in part on federally owned lands or reservations;
  - uses a federal dam or surplus water or water power from a federal dam; or
  - is tied to an interstate power grid.
- <sup>22</sup> 16 U.S.C. §§797(3), 747d, 803(j) and related sections as amended by Electric Consumers Protection Act, Pub. L. 99-495
- 23 See, Union Falls Power Co. v. Marinette Co., 238 Wis. 134, 298 N.W. 598 (1941).
- <sup>24</sup> Wis. Stat. §893.28. *See, Scheuber v. Held,* 47 Wis. 340, 2 N.W. 779 (1879). Prescriptive rights can be abandoned by non-use. *Burkman v. New Lisbon,* 246 Wis. 547, 18 N.W.2d 4 (1945).
- <sup>25</sup> Wis. Stat. §893.29(2).
- <sup>26</sup> Union Falls Power Co., supra. It is in part for this reason that the current statutes for obtaining permits require that proof be established demonstrating that flowage rights have been obtained on at least 65 percent of the land to be flowed prior to applying for the permit. Wis. Stat. §31.05(3).
- <sup>27</sup> Wis. Stat. §31.05.
- <sup>28</sup> Haase v. Kingston Cooperative Creamery Assoc., 212 Wis. 585, 250 N.W. 444 (1933).
- <sup>29</sup> Village of Pewaukee v. Savoy, 103 Wis. 271, 79 N.W. 436 (1899), Klingeisen v. DNR, 163 Wis. 2d 921, 927, 472 N.W.2d 603 (Ct. App. 1991) citing Haase, supra.
- <sup>30</sup> *Id.* For further discussion see, H. Ellis, et al., §§3.10c and 10.03.
- $^{31}$  This is the same rule as in *Mayer v. Grueber*, 29 Wis. 2d 168, 138 N.W.2d 197 (1965), in which the Court held that an artificial lake created from springs was owned by the property owner and access could be restricted.
- 32 Haase v. Kingston Coop Creamery Assoc., 212 Wis. at 588.
- <sup>33</sup> Wis. Stat. §§31.185, 31.21.

<sup>34</sup> Wis. Stat. §31.185(5). In addition, permits for the construction or operation of a dam may include terms which impose obligations on maintaining a dam and conditions for abandonment.

35 Wis. Stat. §31.253.

<sup>36</sup> Wis. Stat. §31.187(1). Where the dam is located wholly on state lands the DNR may maintain and repair the dam to conserve species or wild animals. Wis. Stat. §31.187(2).

<sup>37</sup> Wis. Stat. §31.385. *See also*, accompanying regulations in Wis. Admin. Code ch. NR 335.

<sup>38</sup> *Tiedeman v. Middleton,* 25 Wis. 2d 443, 130 N.W.2d 783 (1964). For example, in *Smith v. Youmans,* 96 Wis. 103, 70 N.W. 1115 (1897), the owner of a dam created a flowage which established a navigable body of water for over 40 years. Plaintiffs made sizeable expenditures building summer cottages along this flowage. Court proceedings began when the defendants threatened to lower the water level. The court enjoined the defendants from interfering with the lake level on the theory that a prescriptive right arose which prohibited the defendants from interfering with the lake levels. *See also, Charnley v. Shawano Water Power & River Improvement Co.,* 109 Wis. 563, 85 N.W. 507 (1901); and *In re Horicon Drainage District,* 136 Wis. 227, 235, 116 N.W. 12 (1908).

<sup>39</sup> The court in *Haase v. Kingston Cooperative Creamery*, 212 Wis. at 587-88 observed:

While a dam is a fairly permanent institution, it is by no means an agency of perpetual existence. It will decay and wear away in time, and, when it does, the waters will recede to their natural level. While the owner of the dam may be restrained from affirmatively interfering with the artificial level which he has created, it is not at all clear how he could be coerced to make the repairs necessary for its perpetual existence, especially when the proprietor of the dam becomes bankrupt, as occasionally happens. Under such circumstances, the application of the principle in the *Savoy* case would strip the riparian owners of their titles and vest the same in the state, when the water receded, a result against equity and justice.

 $^{40}$  Wis. Stat. §31.02(1). This authority does not, however, permit the DNR to order a riparian landowner to reopen and maintain a filled ditch at the owner's expense. *Otte v. DNR*, 142 Wis. 2d 222, 418 N.W.2d 16 (Ct. App. 1987).

41 Wis. Stat. §31.34. See, State ex rel. Priegel v. Northern States Power Co., 242 Wis. 345, 8 N.W.2d 350 (1943); Wisconsin Power & Light Co. v. Public Service Commission, 5 Wis. 2d 167, 92 N.W.2d 241 (1958).

Generally, low flow conditions are considered to be the  $7Q_{10}$  flow, *i.e.*, the lowest 7 day flow occurring in a 10-year period.

 $^{42}$  DNR has general authority to investigate dams to conserve and protect public rights under Wis. Stat. §31.02(2). The DNR may also set levels as part of a permit proceeding under Wis. Stat. §31.06 or as part of an enforcement proceeding.

43 Wis. Stat. §31.19(5).

 $^{44}$  See Chapter 5.

### **CHAPTER 7**

# Water Drainage

This chapter discusses the rights and regulations governing drainage of water from property. This chapter includes a review of the statutes governing private and public drainage, drainage districts and common law doctrines governing the drainage of diffused surface water. Storm water runoff containing contaminants and other discharges of pollutants to surface waters is covered in Chapter 8.

# **Agencies Regulating Water Drainage**

The drainage of water from land to allow agricultural development was a common practice when the state was settled. Current estimates indicate that approximately one-third of Wisconsin's 79,000 farms utilize drainage systems. Of these, 90 percent are private drains which operate on a single farm or on multiple farms through voluntary cooperation. The remaining 10 percent are organized as drainage districts under Wis. Stat. ch. 88.

There are common law restrictions on drainage as well as regulatory restrictions on drainage. The drainage of lands is subject to regulation by the DNR if the drainage activities affect navigable waters or involve dredging non-navigable streams. If the drainage activities take place in wetlands, the activity may be subject to wetland regulations of the COE, the DNR and local governments.

If the drainage activities involve drainage districts organized under ch. 88, Stats., the drainage activities are subject to supervision by county drainage boards, and the Department of Agriculture, Trade, and Consumer Protection (DATCP).<sup>3</sup> It should also be noted that town sanitary districts have the authority to make drainage improvements.<sup>4</sup>

# **Private Rights of Drainage**

This section addresses the private rights of drainage under common law and statutory law in the absence of an organized drainage district. Approximately 90% of agricultural drains in Wisconsin fall within this category.

# **Common Law Rights**

Diffused surface water is generally defined as waters from rains, springs or melting snow which lie or flow on the surface of the earth but which do not form part of a stream or lake.<sup>5</sup> Historically, drainage of diffused surface water was encouraged. Indeed, diffused surface water was viewed as a "common enemy" which could be discharged by private land owners with virtual impunity. Under this doctrine, a landowner could drain diffused surface water onto another's property regardless of the harm it caused.<sup>6</sup>

By 1974 it became clear that this rule was neither equitable nor sound public policy. In *State v. Deetz*, the Wisconsin Supreme Court adopted the reasonable use rule.<sup>7</sup> This rule is similar to the concept of reasonable use utilized in other water law contexts such as riparian rights and groundwater withdrawal.<sup>8</sup>

As applied in the drainage context, the reasonable use rule means that persons can drain or direct diffused surface water on to another person's land unless such drainage is unreasonable. A discharge is unreasonable if there is an intentional invasion of another's land and either:

- The gravity of the harm caused by the discharge outweighs the utility of the conduct causing the discharge, *or*
- The harm caused by the discharge is substantial and the financial burden of compensating for the harm does not render the conduct causing the discharge to become infeasible. (e.g. compensating for the harm would not put the discharger out of business)

In *Deetz*, the state brought an action against a residential developer because diffused surface water running off of the development carried substantial quantities of soil into Lake Wisconsin. The Wisconsin Supreme Court suggested that the developer's actions were unreasonable and sent the case back to the trial court for further proceedings.

In a subsequent case, *Crest Chevrolet v. Willemsen*, the owners of a car dealership sued a neighboring landowner, who raised the elevation of his property, causing water to back up onto the car dealer's parking lot. The court concluded that the dealership suffered serious harm caused by the neighbor and that the harm was unreasonable.<sup>10</sup>

Like many common law doctrines, this test leaves room for debate in specific cases. Nevertheless, it is a substantially different presumption and nature of inquiry than had existed under the "common enemy" doctrine.

# Statutory Rules Governing Drainage

Wis. Stats. ch. 88 establishes a number of special statutory rules for private drainage even where drainage districts are not involved. The more significant provisions are summarized below.

### Private Drains

Individual landowners who wish to drain not more than 80 acres of agricultural land may present a petition for a drain to cross neighboring property. <sup>11</sup> Such a petition must be presented to the county drainage board or town supervisors. The drain may be approved after notice and hearing if the board or supervisors decides that the drain is necessary and that the benefits exceed the cost of construction. An order laying out a drain must specify benefits and damages to lands of others through which the drain will be laid out. An order must also provide that the drain may not be constructed until the excess of damages over benefits has been paid to the affected landowners. <sup>12</sup>

Private drains which do not cross other lands or voluntary agreements between landowners do not need special approval unless the drains are connected with drainage district drains or navigable waters. <sup>13</sup> Private drains can be connected with the district drains only on approval of the drainage board. <sup>14</sup> Extension of private drains already connected with district drains also requires drainage board approval. <sup>15</sup> A private drain connected with navigable waters requires a §30.19 permit unless it is an agricultural drain. <sup>16</sup>

### Road and Railroad Embankments

Special rules apply to road and railroad embankments. Whenever a county, town, city, village, railroad company or the Wisconsin Department of Transportation has constructed a highway or railroad grade across any natural watercourse or natural or manmade drainage way, it must not impede the flow of the water in an unreasonable manner and it must be consistent with sound engineering principles.<sup>17</sup>

There is a corresponding duty imposed on landowners to maintain sufficient drainage to protect downstream or upstream highways and railroad grades from water damage or flooding caused by any obstructions on their property.<sup>18</sup>

### Drainage Obstructions

Where obstructions in natural watercourses on another person's property are interfering with drainage, the person injured may take action to force removal of the obstruction. If the obstruction is due to negligence of the owner, the person injured may get an order from the town supervisors to have the obstruction removed at the owner's expense.<sup>19</sup>

If the obstruction is the result of natural causes, such as a beaver dam or fallen trees, the person injured may remove the obstruction at his own expense. Such person is not guilty of trespass, but is liable for damages to crops or structures that may result from the removal.<sup>20</sup>

Regardless of the cause of the obstruction, the removal of materials from the beds of any watercourse requires a permit from the DNR.<sup>21</sup>

### Cranberry Law Provisions

Separate rules apply to the creation of drains for cranberry bogs. As noted in Chapter 6, the Legislature has encouraged the production of cranberries in Wisconsin. To that end, it has exempted cranberry bogs from certain laws regarding water impoundment, diversion and drainage. The cranberry law, Wis. Stat. §94.26, states:

Any person owning lands adapted to the culture of cranberries may build and maintain on any land owned by him such dams upon any water course or ditch as may be necessary for the purpose of flowing such lands, and construct and keep open upon, across and through any land such drains and ditches as shall be necessary for the purpose of bringing and flooding or draining and carrying off the water from such cranberry growing lands, or for the purpose of irrigation, fertilization and drainage of any other lands owned by such person; provided, that no such dams or ditches shall injure any other dams or ditches theretofore lawfully constructed and maintained for a like purpose by any other person. [Emphasis added.]

Case law makes clear, however, that the cranberry law does not supersede the rights of drainage districts established under Wis. Stat. ch. 88. In *Cranberry Creek Drainage Dist. v. Elm Lake Cranberry Co.*, the Court concluded that drains organized under the Drainage District served a public interest which was not superseded by the rights granted under the cranberry law.<sup>22</sup>

# **Drainage Districts**

Wis. Stat. ch. 88, which authorizes the formation of drainage districts, dates from 1891. It remained virtually unchanged for nearly 100 years. Although the drainage district law still reflects the original 1891 law, there have been a number of significant changes made by the 1991 and 1993 legislative sessions.<sup>23</sup>

Drainage districts are now administered by county drainage boards. Today, 18 counties have drainage boards which administer a total of 108 drainage districts.<sup>24</sup>

Each drainage board consists of three persons appointed by the circuit court.<sup>25</sup> The drainage board has the authority to levy assessments for the cost of construction, maintenance, and repair of drainage ditches. It also borrows money for such purposes.<sup>26</sup>

In addition, the drainage board can:

- Employ engineers, legal counsel and other assistants
- Purchase or condemn land
- Level or permit the leveling of spoil banks and excavated materials
- Purchase or lease and maintain and operate equipment and machinery necessary to construct, maintain, or repair drains
- Purchase, construct, maintain and operate levees, bulkheads, reservoirs, silt basins, floodways, floodgates, and pumping machinery needed for successful drainage

Although the circuit court had supervisory authority over many of these actions, that authority was eliminated by 1993 Wis. Act 456 except for decisions regarding the formation and dissolution of a drainage district.<sup>27</sup> As a result, most decisions of a drainage board are now reviewable by the circuit court only on a petition for a writ of certiorari (a form of judicial review similar to review of county board decisions).<sup>28</sup>

Recent legislative changes have also subjected drainage districts to regulation by the DNR and DATCP. When a drainage board determines that it is necessary to remove dams or obstructions from navigable streams or to clean out, widen, deepen or straighten navigable streams, the board must apply for a permit to DNR.<sup>29</sup> The DNR may grant the permit after a public hearing if it finds that the public health and welfare will be promoted, the project is necessary to the proper operation of the drainage system, and that the project will not materially impair the navigability of such stream or public rights in such water.<sup>30</sup>

Under 1991 Wis. Act 309, DATCP was given authority to develop rules applicable to drainage districts. The rules prescribe performance and design standards for drainage districts and procedures for drainage district assessments, inspections, construction and maintenance.<sup>31</sup> Among other things, drainage districts must establish a district corridor extending 20 feet from the top edge of each district ditch to reduce the potential for soil erosion and runoff. Individual landowners must notify the board before taking any action that will alter the flow of water into or from a district drain or increase erosion into a district drain.

In addition, these rules outline department requirements for project approvals, records retention and enforcement of standards.<sup>32</sup> As a result of 1993 Wis. Act 456, drainage boards must file an annual report with DATCP.

### **Notes**

<sup>1</sup> "Recommendation of the Legislative Council Special Committee on Drainage District Laws," Committee Report No.2 to the Legislative Council, February 11, 1993, p.5; see also, Prefatory Note to 1993 Wis. Act 456.

 $2_{Id}$ 

 $^3$  *Id.* Drainage districts are discussed at the end of the chapter.

<sup>4</sup> Wis. Stat. §60.77(4). A Town Sanitary district may plan, construct and maintain a system of water supply, solid waste collection and disposal of sewage including drainage improvements, sanitary sewers, storm sewers or other improvements.

<sup>5</sup> *Thomson v. Public Service Commission*, 241 Wis. 243, 248, 5 N.W.2d 769 (1942). See Chapter 1 for additional discussion of this and related terms.

6 See, Borchsenius v. Chicago, St. Paul, Minneapolis and Omaha Rail Co., 96 Wis. 448, 450, 71 N.W. 884 (1897); and Watters v. National Drive-In, 266 Wis. 432, 63 N.W.2d 708 (1954). Issues associated with impounding or using diffused surface water are discussed in Wm. Dolson, "Diffused Surface Water and Riparian Rights: Legal Doctrines in Conflict," 1966 Wis. L. Rev. 58.

<sup>7</sup> State v. Deetz, 66 Wis. 2d 1, 224 N.W.2d 407 (1974).

 $^8$  *See, State v. Michels Pipeline Construction, Inc.,* 63 Wis. 2d 278, 217 N.W.2d 339 (1974) where the court applied the reasonable use test to the withdrawal of groundwater.

<sup>9</sup> *State v. Deetz.* 66 Wis. 2d at 17.

<sup>10</sup> Crest Chevrolet v. Willemsen, 129 Wis. 2d 129, 144-45, 384 N.W.2d 692 (1986).

<sup>11</sup> Wis. Stat. §88.94.

12 Wis. Stat. §88.94(3).

13 Wis. Stat. §88.92.

14 Id.

<sup>&</sup>lt;sup>15</sup> Wis. Stat. §88.92(1) as amended by 1993 Wis. Act 456.

 $<sup>^{16}</sup>$  Agricultural uses of land are exempt from such requirements. Wis. Stat. §30.19(1m)(b).

<sup>17</sup> Wis. Stat. §88.87(2); In *Novak v. Town of Agenda*, 44 Wis. 2d 644, 172 N.W.2d 38 (1969) the court found that the town's installation of a culvert and road improvement did not alter the surface water drainage patterns to warrant the award of damages. Similarly, in *Henry v. C.B. & Q.R. Co.*, 204 Wis. 182, 235 N.W. 394 (1931) the court held that injuries to crops from floods were not the result of a railroad embankment. But *see, Thurs Box Co. v. Marathon Co.*, 233 Wis. 387, 289 N.W. 691 (1940) in which the court upheld an award compensating an owner for damages resulting from flooding caused by a county highway embankment. 1993 Wis. Act 456 changed the time for filing claims under this section from 90 days to 3 years.

<sup>&</sup>lt;sup>18</sup> Wis. Stat. §88.87(3).

<sup>&</sup>lt;sup>19</sup> Wis. Stat. §88.90(1),(2). A person may also be able to commence common law action for damages resulting from an unlawful obstruction of a drainage ditch. *Dargert v. Dietrich*, 171 Wis. 584, 177 N.W. 861 (1920).

 $<sup>^{20}</sup>$  Wis. Stat. §88.90(3). The state may, of course, remove a beaver dam as a public nuisance and need not get the riparian's permission provided it approaches the dam from the stream. *State v. Sensenbrenner*, 262 Wis. 118, 53 N.W.2d 773 (1952).

<sup>&</sup>lt;sup>21</sup> Removal activities under Wis. Stat. §88.90(3) require a permit under Wis. Stat. §30.20. *State v. Dwyer*, 91 Wis. 2d 440, 283 N.W.2d 448 (Ct. App. 1979).

<sup>&</sup>lt;sup>22</sup> In *Cranberry Creek Drainage Dist. v. Elm Lake Cranberry Co.*, 170 Wis. 362, 174 N.W. 554 (1919), the owners of a cranberry bog who were granted the right to build a canal between two creeks failed to complete the structure with the result that water was discharged into the cranberry creek drainage district ditches. The Court, while acknowledging the validity of the cranberry law as to private persons and interests, indicated that the law cannot be successfully invoked against public interests. *Id.* at 367.

<sup>&</sup>lt;sup>23</sup>See, Legislative Council Report, *supra.*; 1991 Wis. Act 309 and 1993 Wis. Act 456. An excellent summary of drainage district law is contained in the DATCP Board Order dated May 3, 1994 which adopted Wis. Admin. Code ch. ATCP 48.

<sup>&</sup>lt;sup>24</sup> Legislative Council Report at 5.

<sup>25</sup> Wis. Stat. §88.17. The court shall appoint members recommended by the agricultural committee of the county board or a group of three or more landowners within a district supervised by the board.

<sup>&</sup>lt;sup>26</sup> Wis. Stat. §§88.21, 88.23, 88.35, 88.54.

<sup>&</sup>lt;sup>27</sup> See, Prefatory Note in 1993 Wis. Act 456.

<sup>28</sup> Wis. Stat.  $\S 88.09.$  This procedure is similar to review of decisions by the county board under Wis. Stat.  $\S 59.99(1).$ 

<sup>&</sup>lt;sup>29</sup> Wis. Stat. §88.31(1).

<sup>30</sup> Wis. Stat. §88.31(4).

<sup>31</sup> Wis. Admin. Code ch. ATCP 48.

<sup>32 &</sup>lt;sub>Id</sub>.

### **CHAPTER 8**

# Discharges of Pollutants to Surface Waters

This chapter addresses the rules and regulations that apply to the discharge of pollutants to surface waters, including the water discharge permit program mandated by the federal Clean Water Act and its state counterpart, Wis. Stat. ch. 147. This program regulates the discharge of pollutants to any waters of the state from a discernable point. These discharge sources, referred to as "point sources" include discharges from factories or municipal treatment plants, as well as the discharge of wastes through ditches or channels which connect to surface waters.

This chapter also addresses the regulation of stormwater runoff and the discharge of pollutants which do not enter waters at a discernible point—sometimes referred to as "nonpoint sources."<sup>2</sup>

Under Wisconsin law, discharges to groundwater are also subject to the discharge permit program and are discussed in the context of groundwater regulation in Chapter 9. In addition, the discharge of fill material into waters or wetlands is subject to a special set of requirements. The filling of surface waters is discussed in Chapter 5. The filling of wetlands is discussed in Chapter 10.

# Agencies that Regulate Pollutant Discharges to Surface Waters

The discharge of pollutants to surface waters is governed by federal and state law. As noted above, the Clean Water Act prohibits the discharge of pollutants without a permit.<sup>3</sup> The Clean Water Act prohibits the discharge of pollutants into a navigable water without a permit. Congress has charged the EPA with administering the Clean Water Act. However, like many other federal environmental programs, Congress has also authorized EPA to delegate implementation and enforcement to states, provided state programs are adequate to carry out the purposes of the Clean Water Act.<sup>4</sup> Wisconsin was delegated authority to administer this program with enactment of Wis. Stat. ch. 147.<sup>5</sup>

Nevertheless, EPA retains the authority to review and object to individual permits if it determines that the issuance of a permit would be outside the guidelines and requirements of the Clean Water Act.<sup>6</sup> If EPA determines that the entire program is not being

administered in accordance with the Clean Water Act, EPA may suspend or revoke the delegation.<sup>7</sup>

In addition to federal and state law, common law rights and remedies also restrict the ability of persons to pollute public waters.

# Regulation of Discharges to Surface Water

# Persons Required to Obtain a Discharge Permit

Discharge permits are required for the discharge of any pollutant from a point source to a water of the state. In Wisconsin these permits are called Wisconsin Pollutant Discharge Elimination System (WPDES) permits. The DNR has issued approximately 1,100 such permits in Wisconsin.

The term "point source" is defined as a discernible, confined and discrete conveyance of water pollutants which includes among other things any ditch or channel, container, or vessel.<sup>8</sup> Point sources are distinct from "nonpoint sources" which consist largely of diffused surface water runoff.

The term "pollutant" is broadly defined and not only includes sewage, chemical wastes and biological materials but also dirt, discarded equipment and heat among other items. Sometimes pollutants are characterized as "conventional pollutants" or "toxic pollutants." Usually the term conventional pollutants includes suspended solids, biochemical oxygen demand or (BOD), and oil and grease. Toxic pollutants consist of chemicals that have toxic effects on human health, fish or aquatic life.

At the federal level, only discharges to "navigable waters" are covered. However, under the Clean Water Act, the term "navigable waters" is broadly defined to include all "waters of the United States." This encompasses navigable waters, tributaries of navigable waters, interstate waters and certain intrastate lakes, rivers and streams. Wisconsin's program extends to all "waters of the state" which are defined even more broadly than waters of the United States. Wisconsin includes natural and artificial surface water and groundwater. Discharges to public sewer systems are subject to "pretreatment" requirements discussed in the following sections.

# **Discharge Permit Limits**

The discharge permit program restricts the discharges of pollutants to waters of the state by placing two types of limits on the discharge: categorical limits and water quality based limits.

Categorical limits are established for various industrial categories such as pulp and paper manufacturing, metal finishing, plastics molding and many others. For each industrial category, limits are established based upon what technology can achieve in pollution control. Typically, categorical standards allow a discharge no more than a specified number of pounds of pollutant per ton of production.<sup>13</sup>

Water quality based limits depend on what the receiving water requires to support fish and aquatic life. Two different methods are utilized to assure that the discharge is not toxic to fish and aquatic life. <sup>14</sup> First, chemical specific limits are established for individual chemical compounds. Second, limits are established to assure that the effluent as a whole is not toxic. This type of limit is known as a whole effluent toxicity limit and is measured by biomonitoring techniques.

Additional restrictions apply to new or increased discharges. These restrictions were intended to prevent further degradation of waters and are frequently referred to as anti-degradation rules.<sup>15</sup>

For purposes of anti-degradation analysis, the waters of the state are classified into five categories:

- Outstanding resource waters
- Exceptional resource waters
- Great Lakes waters
- Fish and aquatic life waters
- Variance waters (those not meeting current basic water quality standards)

Most waters in Wisconsin are classified as fish and aquatic life waters. However, several hundred waterbodies are specifically listed by rule as outstanding or exceptional resource waters. Under anti-degradation rules no degradation is allowed for outstanding and exceptional resource waters and only limited degradation is allowed for fish and aquatic waters.<sup>16</sup>

A typical WPDES permit contains the following provisions:

- Starting and expiration dates.
- Numerical effluent limitations. Limits on specific pollutants are applied to each "outfall" (point source). The numerical limits utilize either categorical or water quality based standards, whichever is the most stringent.
- Whole effluent toxicity provisions. These limits require biomonitoring and a toxicity reduction evaluation procedure in the event of test failures. These limits are also applied to each outfall.
- Schedule of compliance. This is a schedule of dates by which certain levels of pollution control must be achieved.
- Monitoring and reporting requirements. A permit establishes the responsibility of the discharger for monitoring and filing reports.
- General conditions under NR 205 applicable to all discharge permits such as requirements regarding bypasses, spills, modifications, renewals of the permit, reopener clauses, noncompliance notifications, power failures, record retention, reporting the results of more frequent than required monitoring.

# WPDES permit process

A person who intends to discharge pollutants from a new facility must apply for a WPDES permit at least 180 days prior to the commencement of a discharge.<sup>17</sup> A new or increased discharge from an existing facility also requires notice 180 days prior to the discharge.<sup>18</sup> Because discharge permits cannot extend more than 5 years, persons seeking to renew a permit must reapply 180 days prior to expiration of the permit.<sup>19</sup>

Before issuing a final permit, the DNR issues a public notice on a draft permit to enable public review and comment. <sup>20</sup> Public comments are usually received for 30 days. Any interested person can request a public hearing within 30 days of the public notice. <sup>21</sup> A public hearing will be scheduled if requested by EPA, a state, a petition by five or more persons or if the DNR deems that there is a significant public interest. <sup>22</sup> This hearing is informational in nature and does *not* involve formal trial-like procedures.

As noted earlier, EPA has authority to object to the terms of an individual permit if it believes that the permit does not comport with the Clean Water Act.<sup>23</sup> If EPA objects, the DNR can revise the permit to meet EPA's concerns and resubmit it for public comment. If the DNR refuses to meet EPA's concerns, the authority to issue the permit passes to EPA.<sup>24</sup>

For permit reissuance, the DNR will review the application to determine whether the permit holder is in substantial compliance with all terms, conditions and schedules of compliance contained in the existing permits. The DNR will also evaluate the permit holder's production levels and waste treatment practices and the nature of the permit holder's discharge. <sup>25</sup> If the DNR does not find compliance with these conditions, it may deny reissuance of the permit. <sup>26</sup> Usually, the permit is reissued to reflect any changed circumstances at the facility and new effluent standards.

If a person has made a timely application for a permit renewal, the old permit remains in effect until the new one is issued, even if the new permit is not issued before the expiration of the old one.<sup>27</sup>

Once the permit is issued, the permittee, affected state or five or more persons can request a formal evidentiary hearing on the reasonableness or necessity of the permit conditions. Such a request must be made within 60 days of permit issuance. Filing such a petition stays the effectiveness of any permit condition challenged.

### **Enforcement of Permit Limits**

The WPDES permit system relies heavily on self reporting. Each month every permittee must submit a discharge monitoring report (DMR) providing information on the discharge of each permitted pollutant. Failure to submit these reports or falsification of the reports can subject the responsible person to civil or criminal prosecution.<sup>30</sup>

In addition, EPA and the DNR have broad authority to require the permit holder to furnish information and to allow on-site inspections, including access to and copying of records and conducting sampling.<sup>31</sup> Non-compliance can result in permit suspension, revocation or modification<sup>32</sup> as well as civil or criminal persecution.<sup>33</sup>

# Regulation of Discharges to Public Sewers

The WPDES permit program requires permits for discharges to waters of the state. Many persons and industries however, discharge to public sewers which lead to a publicly owned treatment work (POTW). In such a case it is the POTW which holds the WPDES permit. Persons who want to make discharges to POTWs are subject to requirements imposed by the DNR and the POTW. POTWs may be operated by a municipality or by a sewerage commission.

#### Discharge Permit Limits

A person discharging pollutants to a POTW must comply with several requirements. First, a discharger must give notice to the DNR and to the POTW describing the types of pollutants to be discharged.<sup>34</sup>

Second, a discharge to a POTW is subject to pretreatment standards.<sup>35</sup> "Pretreatment" means reducing the amount of pollutants, or altering the pollutants' properties before discharge to a POTW. In general, pretreatment standards require industrial dischargers to do the following:<sup>36</sup>

- prevent the introduction of pollutants that will interfere with POTW operations or sludge disposal;
- prevent the introduction of pollutants that will pass through POTW treatment operation untreated.

Municipalities which have more than five million gallons per day in discharges and receive contributions from industrial users must develop a pre-treatment ordinance meeting DNR specifications. If a municipality fails to enact an ordinance that meets DNR's approval, the DNR is authorized to enact an ordinance for the municipality.<sup>37</sup>

#### Operation of a POTW

A POTW may be operated by a municipality or sewerage commission. Cities, villages, towns and counties can operate their own sewerage systems, or one or more local governments may create a metropolitan sewerage district.<sup>38</sup> Metropolitan sewerage districts operate as local governments with the power to condemn land, levy taxes and assessments, borrow money and construct and operate sewerage systems.<sup>39</sup>

## Wastewater Treatment Plant Approvals

Aside from regulations limiting water discharges, separate regulations require DNR approval of the design, construction, material modification and operation of wastewater treatment plants. This requirement, contained in Wis. Stat. §144.04, applies to treatment plants operated by individual facilities as well as POTWs. 40

Any person seeking to build or modify a wastewater treatment plant must submit preliminary and final specifications to the DNR for approval prior to operation. <sup>41</sup> Additional regulations specify in detail the plans and procedures for design of sewerage systems. <sup>42</sup>

# Regulation of Stormwater and Nonpoint Discharges

The discharge of pollutants from point sources is readily identified and relatively easy to regulate. However, surface water pollution from "nonpoint" sources such as stormwater, agricultural runoff, construction site erosion and other sources is by nature much more defuse. It is not surprising, therefore, that the regulatory programs established to respond to nonpoint pollution are also diffuse. The DNR as well as the Department of Agriculture Trade and Consumer Protection (DATCP) and the Department of Industry Labor and Human Relations (DILHR) all operate programs to address nonpoint pollution. Some of these programs are regulatory in nature where as others depend on planning and grant monies to improve water quality. For the fiscal year 1992-93, nonpoint related efforts accounted for 51% of state surface water expenditures.<sup>43</sup>

#### Stormwater Discharge Regulations

Stormwater discharges through point sources have always been within the scope of the discharge permit requirements of the Clean Water Act. For example, if stormwater runoff from an outdoor product storage area drained through a ditch and into a stream it could be considered a point source discharge. The same is true under Wisconsin law.

Notwithstanding the broad scope of the federal Clean Water Act, as a practical matter regulation of such discharges was largely ignored. In 1987 Congress amended the Clean Water Act and established a new program specifically designed to regulate stormwater discharges. <sup>44</sup> The 1987 amendments required permits for medium and large municipal sewer systems and stormwater discharges "associated with industrial activity." <sup>45</sup>

The "industrial activity" covered by this act includes manufacturing facilities, landfills, recycling facilities such as metal scrap yards, steam generating facilities, and transportation facilities with vehicle maintenance areas. 46 Under the implementing rules adopted by DNR, industrial facilities are classified into one of three separate tiers which determine the timing and scope of discharge restrictions. 47

For affected industries, discharges subject to regulation include stormwater which has come into contact with outdoor storage areas, shipping and receiving facilities, vehicle maintenance areas, refuse sites, access roads and rail lines.

Persons subject to these requirements must submit stormwater discharge permit applications to DNR.<sup>48</sup> Due to the nature of stormwater discharges, discharge limits will be different than those in a standard WPDES permit.

Unlike other discharge permits, stormwater permits rely upon the implementation of a stormwater pollution prevention plan (SWPPP) and the use of best management practices (BMPs).<sup>49</sup> These requirements are designed to prevent and contain rather than treat discharges. Permits also require inspection and monitoring.<sup>50</sup>

While stormwater discharges from construction sites can be considered a form of industrial activity, a separate set of requirements applies to this type of discharge.<sup>51</sup> For construction sites of five acres or more, a notice of intent must be submitted at least 14 days prior to construction and the owner must develop and implement an erosion control and stormwater management plan.<sup>52</sup> In addition, the Department of Industry Labor and Human Relations (DILHR) regulates erosion control at building sites of one- and two-family dwellings<sup>53</sup> and the Department of Transportation (DOT) regulates stormwater discharges associated with highway projects.<sup>54</sup>

Under federal law, stormwater management for municipalities is only required for medium and large sewer systems which are defined as municipalities with 100,000 persons or more (which includes Milwaukee and Madison). However, the stormwater program in Wisconsin also applies to municipalities with populations of 50,000 or more which are deemed to be "priority watersheds" and "Great Lakes Areas of Concern." These include Eau Claire, West Allis, Green Bay, Allouez, Ashwaubenon, DePere, Marinette, Sheboygan and Superior. The DNR may also require permits from smaller municipalities that surround a medium or large municipality. The municipal program focuses on the ability of municipalities to control pollutants contributed to their storm sewer systems through a stormwater management program. <sup>56</sup>

To coordinate state stormwater management activities, the DNR is charged with developing a stormwater management plan in consultation with DILHR and DOT.<sup>57</sup> As part of this program, the DNR is required to develop a model zoning ordinance for stormwater management.

#### Regulation of Nonpoint Pollution

Although the Clean Water Act originally focused on point source discharges, it also contained planning and grant programs to help control "nonpoint" pollution. The first of these programs was section 208 of the Clean Water Act which encouraged area-wide waste treatment management planning. <sup>58</sup> The §208 planning process is conducted by the states for various watershed areas within the state. This planning process is designed to identify municipal and industrial waste treatment needs, as well as procedures and methods to control nonpoint source pollution. <sup>59</sup>

Pursuant to legislative authorization, the DNR has developed an administrative framework under which areawide water quality management areas and plans are identified, priority watershed projects are selected and counties, cities, villages and state agencies receive technical and financial assistance necessary to implement nonpoint source pollution abatement projects. <sup>60</sup> In developing watershed plans, the DNR works with local agencies to identify sources of pollution and establish BMPs for each specific pollution site.

Individual rural landowners, local governments, sanitary districts, regional planning commissions, and drainage districts are eligible to receive financial assistance to implement nonpoint source pollution abatement projects.<sup>61</sup>

From 1978, when the program was created, until 1994, 78 priority watersheds have been selected and 45 watershed plans have been approved by DNR .<sup>62</sup> To increase the effectiveness of this program, 1993 Wis. Act 166 directed the DNR to determine whether there exist sites including those involving animal waste that are significant sources of nonpoint pollution for which corrective practices must be implemented if a project is to meet its established water quality objectives. These sites are to be designated as "critical sites" for which landowners may be subject to reduced financial assistance or to regulatory action through the animal waste regulations in NR 243.<sup>63</sup>

The DNR's animal waste management program, established in NR 243, requires a WPDES permit for large scale animal operations such as feed lots. Runoff from smaller animal feeding operations may also contribute to nonpoint water pollution. However, smaller operations are only regulated if they have been specifically identified as causing significant water pollution. This program is in the process of being reevaluated by the DNR.<sup>64</sup>

Finally, it should be noted that DATCP operates a soil erosion control program.<sup>65</sup> The Land and Water Conservation Board, attached to DATCP, is created to oversee land conservation committees established by county boards. Under this program, standards for tolerable soil loss are established for each county and farmers are encouraged to follow soil conservation practices through various programs as well as through the state's farmland preservation program.<sup>66</sup>

Additional efforts to improve the scope and coordination of these various nonpoint pollution control programs is likely to continue in the coming years.

## Common Law Restrictions on Discharges to Surface Waters

Under historic common law doctrines, riparian owners were entitled to the reasonable use of the waters on or bordering their lands. While reasonable use clearly encompassed concepts of access and use, it also involved considerations of water quality. Thus, under common law, a riparian could discharge waste materials into the water provided that the discharge would not unreasonably interfere with downstream riparians.

Early Wisconsin cases held that downstream riparians who are deprived of the reasonable use of their water as a result of pollutants from upstream livestock yards, gristmills or other operations could seek to have those operations enjoined or could seek to be compensated for the damages inflicted.<sup>67</sup>

Generally, common law concepts of reasonable use are now less important given the extensive regulations in place. However, the common law doctrine of reasonable use is still important in two contexts. First, there may be discharges which do not require a permit or are exempt from permit requirements. Nevertheless, in some cases, such discharges could be considered an unreasonable use of the waters.

Second, even where a discharge is subject to regulation, the regulation or permit limits may not be stringent enough to fully protect the downstream owner's use of that water. The fact that a person has a discharge permit does not mean he or she is immune from a common law action brought by a downstream riparian.

#### **Notes**

<sup>1</sup> 33 U.S.C. §1251, *et seq.* Wis. Stat. §147.01(2) specifically provides that one of the purposes of Wis. Stat. ch. 147 is to implement the Federal Water Pollution Control Act of 1972, also known as the Clean Water Act.

 $<sup>^2</sup>$  Stormwater runoff is considered a point source where there is a "discernable, confined and discrete conveyance of stormwater for which a permit is required." Wis. Stat. §147.015(12)(b), as created by 1993 Wis. Act 16 §2599.

 $<sup>^3</sup>$  33 U.S.C. §1251, et seq. The Clean Water Act was subsequently amended in 1977 and 1987.

 $<sup>^4</sup>$  33 U.S.C. §1342(b). Under 33 USC § 1377, Indian tribes can seek treatment as a state for purposes of administering the Clean Water Act on reservation lands.

<sup>&</sup>lt;sup>5</sup> Memorandum of Agreement between the U.S. Environmental Protection Agency and the Wisconsin Department of Natural Resources, dated February 4, 1974.

<sup>6 33</sup> U.S.C. §1342(d).

<sup>&</sup>lt;sup>7</sup> 33 U.S.C. §1342(c).

<sup>&</sup>lt;sup>8</sup> 33 U.S.C. §1362(14); Wis. Stat. §147.015(12).

<sup>&</sup>lt;sup>9</sup> 33 U.S.C. §1362(6); Wis. Stat. §147.015(13).

<sup>&</sup>lt;sup>10</sup> Thus, discharges to groundwater are outside of the scope of the Clean Water Act. *Village of Oconomowoc Lake v. Dayton Hudson Corp.*, 24 F 3rd 962 (7th Cir 1994).

<sup>&</sup>lt;sup>11</sup> 33 U.S.C. §1362(7); 40 C.F.R. §122.2.

<sup>12</sup> Wis. Stat. §147.015(20).

<sup>&</sup>lt;sup>13</sup> 40 C.F.R. pts. 400-471; Wis. Admin. Code ch. NR 220-297.

 $<sup>^{\</sup>rm 14}$  Wis. Admin. Code chs. NR 105 and NR 106.

<sup>15</sup> Wis. Admin. Code ch. NR 207.

```
<sup>16</sup> See, Wis. Admin. Code §§NR 102.10-102.13, NR 207.03
```

<sup>18</sup>Wis. Stat. §147.14. The notice must be accompanied by a new permit application unless the new or increased discharge will not violate the terms of the existing permit. It is possible that the notice of a new or increased discharge could result in a permit modification. Wis. Stat. §147.03(2).

- <sup>19</sup> Wis. Stat. §147.03(3).
- <sup>20</sup> Wis. Stat. §147.09.
- <sup>21</sup> Wis. Stat. §147.13.
- <sup>22</sup> Wis. Stat. §147.13(1)(b).
- <sup>23</sup> 33 U.S.C. §1342(d).
- $^{\rm 24}$  The procedure for this process is contained in 40 C.F.R. §123.44.
- 25 Wis. Stat. §147.03(3)(b).
- 26 Wis. Stat. §147.03(3)(c).
- <sup>27</sup> Wis. Stat. §227.51(2).
- <sup>28</sup> Wis. Stat. §147.20.
- <sup>29</sup> Wis. Stat. §147.20(1)(am)
- <sup>30</sup> See, State v. Halverson, 130 Wis. 2d 300, 387 N.W.2d 124 (1986).
- 31 33 U.S.C. §1318(a)(4); Wis. Stat. §147.08.
- <sup>32</sup> Wis. Stat. §147.03(2).
- <sup>33</sup> Wis. Stat. §147.21.
- <sup>34</sup> Wis. Stats. §§147.025(4), 147.14(2).
- 35 33 U.S.C. §1317(b); Wis. Stat. §147.07.
- <sup>36</sup> 40 C.F.R. pt. 403; Wis. Admin. Code ch. NR 211. Specific numeric standards similar to categorical discharge standards are established for

<sup>&</sup>lt;sup>17</sup>Wis. Stat. §147.025(2).

each industrial category. *See,* 40 C.F.R. pts. 400-471; Wis. Admin. Code chs. 220-297.

- <sup>37</sup> Wis. Admin. Code §NR 211.20. EPA has also issued a model ordinance guidance document. "EPA Model Pretreatment Ordinance," Office of Wastewater Enforcement and Compliance (June 1992).
- 38 Wis. Stat. §§66.20-66.26. Cities of the first class may create a metropolitan sewerage district under Wis. Stat. §§66.88-66.98. This provision provides for a different governance structure and financing powers than metropolitan sewerage districts under Wis. Stat. §§66.20-66.26. As of the date of this volume only the Milwaukee Metropolitan Sewerage District operates under these provisions.
- 39 Wis. Stat. §66.24.
- <sup>40</sup> Wis. Stat. §144.04. This requirement is originated with the Wisconsin Revised Statutes of 1898 which gave the State Board of Health the power to approve plans for sewage treatment plants.
- 41 *See,* Wis. Admin. Code ch. NR 108. Publicly owned treatment works must also comply with Wis. Stat. §147.26.
- 42 Wis. Admin. Code ch. NR 110.
- 43 "An Evaluation of Surface Water Programs," State of Wisconsin Legislative Audit Bureau Report 94-8, April 1994. This report indicates that of the \$124.3 million in fiscal year 1992-93 surface water expenditures, \$63.3 million were for nonpoint source pollution. An additional \$32.5 million was attributable to stormwater projects.
- 44 33 U.S.C. §1342(p).
- $^{45}$  33 U.S.C. §1342(p)(2). Medium municipal systems are those serving populations of 100,000 to 250,000 persons. Large municipal systems are those serving a population of 250,000 or more. Stormwater discharge associated with industrial activity is defined by rule in 40 C.F.R. §122.26(a)(14).
- 46 Industries are categorized by the Standard Industrial Classification (SIC) system developed by the federal Office of Management and Budget. *See*, Standard Industrial Classification Manual, OMB (1987). SIC codes required to comply are set forth in 40 C.F.R. §§122.26(a)(a), (b)(14) and Wis. Admin. Code §NR 216.21.
- <sup>47</sup> Wis. Admin. Code ch. NR 216, subch. II. NR 216 was adopted June 1994, pursuant to authority in Wis. Stat. §147.021.

- <sup>48</sup> Persons proposing a discharge within six months of November 1, 1994 (the effective date of NR 216) must submit an application at least 30 days prior to discharge. For discharges commencing after May 1, 1995, applications must be submitted six months prior to the discharge. NR 216.26.
- $^{49}$  Wis. Admin. Code § NR 216.27. The SWPPP requires, among other things, that a SWPPP coordinator be designated, major activities of the facility be identified, a drainage basin map be prepared, all potential sources of stormwater contamination be identified and stormwater data be summarized.
- 50 Wis. Admin Code  $\S$  NR216.28. These requirements are referenced in the SWPPP.
- <sup>51</sup> Wis. Admin. Code ch NR 216, subch. III. Exceptions to this requirement include stormwater from agricultural land, commercial building sites regulated by DILHR and DOT.
- $^{52}$  Notice of intent deadlines are contained in Wis Admin Code  $\S$  NR 216.44, and erosion control plan requirements are contained in  $\S$  216.46.
- 53 Wis. Admin. Code chs. ILHR 50-64.
- 54 Wis. Admin. Code ch. TRANS 401.
- $^{55}$  Wis. Admin. Code §NR 216.02(3) designates five priority watersheds and the associated municipality.
- <sup>56</sup> Wis. Admin. code § NR 216.07.
- <sup>57</sup> Wis. Stat. §144.266.
- <sup>58</sup> 33 U.S.C. §1288.
- <sup>59</sup> 33 U.S.C. §1288(b)(2)(F)-(K).
- <sup>60</sup> Wis. Stat. §144.25. Regulations implementing the §208 planning process are contained in Wis. Admin. Code ch. NR 121. Regulations implementing the nonpoint source pollution abatement program are contained in Wis. Admin. Code ch. NR 120.
- 61 Wis. Admin. Code §§NR 120.08, NR 120.10.
- 62 See, 1994 Legislative Audit Bureau Report. 1991 Wis. Act 309 accelerated the state's nonpoint pollution abatement grant program

funding for abatement projects and priority watersheds and lakes. It also requires the DNR to complete the planning process for these priority areas by December 31, 2000.

63 See, Wis. Stat. §144.25 as amended by 1993 Wis. Act 166 and Legislative Audit Bureau Report, *supra*.

<sup>64</sup> See, 1994 Legislative Audit Bureau Report and DNR response.

65 Wis. Stat. §92.105.

66 See, Wis. Stat. ch. 92.

<sup>67</sup> In *Hazeltine v. Case*, 46 Wis. 391, 1 N.W. 66 (1879), the Court held that a downstream riparian was entitled to damages as a result of pollution caused by an upstream hog pen and hog yard. However, in so holding, the Court made it clear that both riparians had a right of reasonable use of the water and it was only when the discharge became unreasonable that a claim arose. In summarizing the trial court's conclusion with approval, the Wisconsin Supreme Court stated:

"The Court, in effect, charged that each riparian proprietor was entitled to the use and enjoyment of the stream in its natural flow, subject to its reasonable use by other proprietors; that each proprietor had an equal right to the use of the stream for the ordinary purposes of his house and farm, and for the purpose of watering his stock, even though such use might, in some degree, lessen the volume of the stream or affect the purity of the water; that the lower proprietor had no superior right in this regard over a proprietor higher up on the stream, because each was entitled to make a beneficial and reasonable use of the stream in its natural state, that if, in its natural state, the stream was useful both for domestic or household purposes and for watering stock, but the use for ordinary stock purposes was more valuable or beneficial for all the owners along the stream than the use for domestic purposes, then the less valuable must yield to the more valuable use; but that its reasonable use for all purposes should be preserved, if possible."

In a subsequent case, *Lepper v. Wisconsin Sugar Co.*, 146 Wis. 494, 128 N.W. 54 (1911), the Wisconsin Supreme Court upheld a contract in which the downstream owner was compensated for the loss of water quality resulting from the upstream owner's operation of a beet sugar factory. The Court, however, narrowly construed the contract to allow the downstream owner to maintain a separate action when the volume of pollutants was sufficient to prevent the downstream owner from operating his gristmill.

<sup>68</sup> For a general discussion of common law remedies for water pollution, see, P. Davis, "Theories of Water Pollution Litigation," 1971 Wis. L. Rev. 738. While this article was written prior to developments under the 1972 Clean Water Act, it remains instructive on common law theories.

#### **CHAPTER 9**

### **Groundwater Law**

This chapter addresses Wisconsin law governing the use of groundwater. Included is a discussion of the rights to extract groundwater, regulations on groundwater quality and remedies for groundwater contamination.

### **Agencies Regulating Groundwater**

Groundwater withdrawal is governed by common law and statutory provisions. Under common law, groundwater withdrawal is subject to a doctrine of reasonable use. State regulations administered by the DNR establish standards for well construction and the use of high capacity wells.

In 1984, Wisconsin became one of the first states to adopt numerical standards to regulate groundwater quality. The DNR and the Department of Health and Social Services (DHSS) are involved in the standard setting process. There is no corresponding federal law regulating groundwater quality as such. However, Congress enacted the Safe Drinking Water Act of 1974 to establish standards for any water used as drinking water. EPA is charged with administering that act.

#### **Groundwater Withdrawal**

#### Common Law Restrictions

Historically, the common law right to use groundwater was extensive. A landowner could consume groundwater "with impunity." A landowner even had the right to withdraw groundwater maliciously to deprive a neighbor of the groundwater.<sup>5</sup>

This rule existed in Wisconsin until 1974 when *State v. Michels Pipeline Const., Inc.*<sup>6</sup> was decided. In that case, Michels Pipeline had dewatered an aquifer to install a sewer line for the Milwaukee Metropolitan Sewerage Commission. The dewatering affected several neighboring wells. The court overturned earlier rulings and imposed a reasonable use standard on groundwater withdrawal. Under the new standard a person is permitted to withdraw groundwater in any amount, provided that it does not cause unreasonable harm to another.<sup>7</sup> This standard applies to all wells and other groundwater dewatering activities.

#### **Groundwater Withdrawal Regulations**

Today all wells must conform to DNR regulations and be installed by certified well drillers. The specific standards governing the well depend on the type of well.

The DNR requires a permit for high capacity wells. High capacity wells have the capacity to pump more than 100,000 gallons per day. In considering whether the 100,000 gallon per day threshold is reached, the capacities of all wells on the property are added together. To obtain a permit, the high capacity well must meet specified well construction criteria and not interfere with public utilities. In

Public water supply systems are subject to a detailed set of regulations governing design, construction and operation. <sup>12</sup> Where the public water supply comes from groundwater, specific technical standards relating to well design and installation apply. <sup>13</sup> Different technical standards apply to surface water sources of supply. <sup>14</sup>

Public water supply systems are classified into community and non-community systems. <sup>15</sup> For purposes of these regulations a public water supply system is one which has 15 service connections or regularly serves 25 or more individuals at least 60 days out of the year. <sup>16</sup> A public water supply system is also considered a community water supply system if it has 15 service connections or regularly serves 25 or more individuals on a year-round basis. <sup>17</sup> A water system serving 7 or more homes, or 10 or more mobile homes, apartment units, or condominium units is presumed to be a community water system unless proved otherwise by the owner.

Individual wells below the high capacity rating do not require permits but are subject to a variety of standards. These standards govern well construction, design, location, closure and use among other things.

## Standards that Apply to Groundwater Quality

#### **Drinking Water Standards**

The federal Safe Drinking Water Act of 1974 charged EPA with promulgating drinking water standards to protect public health. <sup>19</sup> These standards, known as "maximum contaminant levels" or MCLs now cover approximately 52 substances. <sup>20</sup> Primary MCL standards are designed to protect public health and include standards for organic and inorganic chemicals, microorganisms and bacteria, and turbidity. Secondary MCL standards are designed to protect public welfare and include color, odor and taste.

The Wisconsin DNR has promulgated state MCLs based on the federal MCLs whether its source is groundwater or surface water. <sup>21</sup> These standards apply to any public water supply system. <sup>22</sup> These standards technically do not apply to individual or non-public water supply systems, but serve as guidance in determining whether a well is contaminated.

#### State Groundwater Standards

Drinking water standards provide a means of protecting public water supplies, but do not cover individual wells. Moreover, such standards were not designed to protect the groundwater resource itself. For these and other reasons, Wisconsin created a comprehensive system to protect groundwater in 1984. Wis. Stat. ch. 160 requires that DNR establish groundwater standards in consultation with DHSS.<sup>23</sup>

Currently DNR has established public health standards for 88 substances and public welfare standards for nine additional substances. These standards are also known as enforcement standards (ES). Substances of public health concern are those which have the potential to cause adverse short-term or long-term health impacts. Substances of public welfare concern are those which cause aesthetic problems such as objectionable taste or odor.

Whenever available, "federal numbers" such as drinking water standards must be used in the standard setting process. In the absence of a federal number, a numerical standard is created by utilizing a risk assessment methodology similar to that used by federal agencies.<sup>25</sup>

In addition to the ES, the legislature authorized state regulatory agencies to take action when a groundwater problem became apparent, but before an enforcement standard had been exceeded. To provide an "early warning" of a groundwater problem, the DNR is charged with establishing preventive action limits (PALs) for each regulated substance.

A PAL is a percentage of the enforcement standards. For public welfare substances, the PAL is 50 percent of the concentration established as the ES.<sup>26</sup> For substances of public health concern, the PAL is 10 or 20 percent of the ES depending on the potential health effects of the substance.

The ES and PAL values are set forth by rule in NR 140. NR 140 also provides for exemptions from the groundwater standards where background groundwater quality exceeds a PAL or an ES.<sup>27</sup> Usually if an exemption is granted the DNR will specify an alternative concentration limit along with other conditions.

#### Local Zoning and Wellhead Protection

Local governments have the authority to protect groundwater resources through planning and zoning activities.<sup>28</sup> These activities can take the form of general zoning restrictions or restrictions to protect municipal wells (wellhead protection zones).<sup>29</sup>

In Wisconsin, the wellhead protection program is a collection of voluntary and mandatory initiatives.<sup>30</sup> DNR requires that the owner of any new municipal well submit a wellhead protection plan for approval before the well is placed into service.<sup>31</sup> Among other things, the owner must identify the exchange area and zones of influence of the well, groundwater flow direction, and potential contaminant sources and must establish a wellhead protection area. The DNR and other agencies also require that certain activities such as sewers, landfills, lagoons, waste disposal sites, pesticide mixing and loading and other activities maintain setbacks from public water supply wells.<sup>32</sup>

In addition to these requirements DNR encourages local governments to establish wellhead protection zones for existing public water supplies. To facilitate this process, the DNR is in the process of undertaking the following activities: delineating wellhead protection areas for all public water supply wells, investigating potential contaminant sources within such areas, providing educational and technical assistance to municipalities and developing management approaches to protect designated areas.<sup>33</sup>

# Regulation of Activities to Prevent Contamination

Each state agency is required to promulgate rules to ensure that activities it regulates meet groundwater standards.<sup>34</sup> For activities regulated by DNR, implementing regulations are also contained in NR 140. Other agencies have separate regulatory responses for programs under their control.<sup>35</sup>

Wis. Stat. ch. 160 did not create new regulatory authority but was designed to supplement existing regulatory authority. Generally, a facility, activity or practice must be subject to regulation by the DNR or another agency before the groundwater standards apply. The exception is where an accidental spill or release of a hazardous substance occurs subject to response under Wis. Stat. §144.76, as described later in the chapter.

Among the routine activities regulated by the DNR which have the greatest potential impact on groundwater are liquid or solid waste disposal facilities. Detailed technical design and operation standards are prescribed by rule for these activities to protect groundwater.<sup>36</sup> For each regulated facility, groundwater must be monitored to ensure that NR 140 standards are not exceeded.

Compliance with NR 140 standards is measured at the "point of standards application." The point of standards application for an ES includes the following locations: any point of present groundwater use, any point beyond the property boundary or any point within the property boundary in an area known as the design management zone or DMZ. The DMZ is defined by regulation as a set number of feet away from a contaminant source.<sup>37</sup> The point of standards application for a PAL is any point at which groundwater is monitored.<sup>38</sup> For most regulated activities there are multiple points at which groundwater is monitored to determine if groundwater contamination is occurring.<sup>39</sup>

# Remedies for Contaminated Groundwater

# Regulatory Responses to Contaminated Groundwater

Two regulatory programs are designed to provide responses to groundwater contamination. First, where groundwater contamination is discovered as a result of a regulated activity, the range of regulatory responses for PAL exceedances includes:

- Sampling wells or require sampling of wells
- Requiring an investigation of the extent of groundwater contamination
- Requiring a change in the design, construction or operation of the facility, practice or activity
- Requiring prohibition or closure and abandonment of a facility, practice or activity
- Requiring remedial action to renovate or restore groundwater quality
- No action

Responses required by the DNR must be designed to minimize the concentration of the substance in groundwater at the point of standards application "where technically and economically feasible." Responses must also be designed to regain and maintain compliance with the PAL unless it is not technically and economically feasible to do so. If the PAL cannot be regained, the owner or operator must achieve compliance with the lowest possible concentration which is technically and economically feasible and must insure that the ES is not attained or exceeded at the point of standards application.

A similar notice and evaluation process applies when monitoring data exceed an ES. The DNR will propose "responses as necessary to achieve compliance with the enforcement standard at the point of standards application." A narrower range of remedial alternatives is applicable when enforcement standards are exceeded and there is no "technical or economic feasibility" exception for meeting an ES.

A second program is designed to provide a response to spills and unpermitted releases of hazardous substances. Examples include releases of petroleum from leaking underground storage tanks and accidental spills. In *State v. Mauthe*, the Wisconsin Supreme Court held that mere seepage of contaminants through soil and into groundwater was a discharge subject to the spill statute, <sup>43</sup> Wis. Stat. §144.76.

The spill statute requires that a person who possesses or controls the hazardous substance discharged or who has caused its discharge must immediately notify DNR and take "actions necessary to restore the environment to the extent practicable and minimize the harmful effects from the discharge ..." Thus as soon as groundwater contamination is discovered it must be reported. If there is no known source of the contaminants the DNR will require the owner of the property to investigate, determine the extent of contamination and develop a plan to clean up the contamination. If another party has caused the contamination and can be located, the DNR will seek to have that person undertake the response. The procedures for site investigation and response have recently been codified by the DNR. In general, a site must be cleaned up to meet groundwater standards under NR 140.

#### **Well Compensation Program**

If a public or private water supply becomes contaminated, there may be common law rights to compensation from persons causing the contamination. These actions are described in Chapter 11. However, many times the source of contamination may not be known, or it may be caused by unintentional onsite conditions. As a result, the state has created programs to provide funds for well compensation and replacement.

For private water supplies that are contaminated, the well compensation program provides funds to help replace that water supply. The awards under this program can cover up to 75 percent of eligible costs up to \$12,000. 46 Eligible costs include: 47

- Obtaining an alternate water supply
- Equipment used for treating water, constructing or reconstructing a private water supply, or providing connections to an existing private or public water supply
- Abandoning a contaminated private water supply
- Obtaining two tests to determine contamination
- Purchasing and installing a new pump

• Relocating pipes as necessary

Any landowner or lessee of a property on which a contaminated private water supply is located may submit a claim if the applicant's annual family income does not exceed \$65,000.<sup>48</sup> Governmental units may not submit a claim under this section.<sup>49</sup> Claims must be submitted on forms provided by the DNR and contain information which shows that the private water supply is contaminated.<sup>50</sup>

A person seeking reimbursement must receive an award letter or notice to proceed from DNR *prior* to constructing a replacement water supply. The DNR will issue awards to eligible applicants without regard to fault, but will deny a claim if:<sup>51</sup>

- The claim is not within the scope of the section
- The claimant submits a fraudulent claim
- The claim is for reimbursement of costs incurred before the claim was deemed complete
- One or more contaminants was introduced through plumbing connected to the well
- One or more contaminants was introduced into the well intentionally by the claimant
- The contaminants are naturally occurring substances and the concentration does not significantly exceed the background concentrations
- An award has been made within the previous 10 years for the parcel of land where the private water supply is located
- A residential water supply is contaminated by bacteria or nitrates and is not contaminated by any other substance
- A livestock water supply is contaminated by bacteria and is not contaminated by any other substance
- In administering this program, the DNR has established rules which further define eligible and ineligible costs and the information needed to process a claim<sup>52</sup>

#### **Notes**

<sup>1</sup> For an excellent historical background on groundwater law in Wisconsin, see, H. E. Wirth, "Wisconsin's Groundwater Law and Regulation, A History: 1848-1985," Water Resources Center, University of Wisconsin–Madison, 1986. For a more recent discussion of regulatory roles, see, D. Yanggen, and L. Amrhein, "Groundwater Quality Regulation: Existing Governmental Authority and Recommended Roles," 14 Col. J. Envt'l Law 1 (1989).

 $<sup>^2</sup>$  Wis. Stat. ch. 160 created by 1983 Wis. Laws Act 410. Implementing regulations are contained in NR 140.

<sup>&</sup>lt;sup>3</sup> Safe Drinking Water Act of 1986, Pub. L. No. 99-339, 100 Stat. 666 (1986) (codified as amended at 42 U.S.C. §300p-300j-24).

<sup>&</sup>lt;sup>4</sup> *Huber v. Merkel*, 117 Wis. 355, 94 N.W.2d 354 (1903). In that case Merkel, an owner of an artisan well, allowed his well to flow continuously, thus lowering the artisan pressure of other neighboring wells. The court held that the neighboring property owners had no legal right to stop Merkel's wasteful and injurious use of the groundwater.

<sup>&</sup>lt;sup>5</sup> *Huber v. Merkel*, 117 Wis. at 363.

<sup>&</sup>lt;sup>6</sup> State v. Michels Pipeline Const., Inc., 63 Wis. 2d 278, 217 N.W.2d 339, 219 N.W.2d 308 (1974).

<sup>&</sup>lt;sup>7</sup> This standard was based on RESTATEMENT (SECOND) OF TORTS, Tentative Draft No. 17 §§858-63.

<sup>&</sup>lt;sup>8</sup> Wis. Admin. Code ch. NR 146.

<sup>&</sup>lt;sup>9</sup> 1945 Wis. Laws ch. 303. Of course, as the court noted in *State v*. *Michels Pipeline*, 63 Wis. 2d at 297, obtaining a state permit does not insulate a person from nuisance liability.

<sup>&</sup>lt;sup>10</sup> Wis. Stat. §144.025(2)(e); Wis. Admin. Code §NR 112.26(1).

<sup>&</sup>lt;sup>11</sup> Wis. Admin. Code §NR 112.26(1).

<sup>12</sup> Wis. Admin. Code ch. NR 811. While this chapter is entitled "Requirements for the Operation and Design of Community Water Systems," many of its provisions apply to "suppliers of water" (See, Wis. Admin. Code ch, NR 811 Subch. I). Suppliers of water means any person who owns or operates a public water supply system. NR 811.02(23).

- 13 Id.
- <sup>14</sup> Wis. Admin. Code ch. NR 811, Subch. III.
- <sup>15</sup> Wis. Admin. Code §NR 811.02(21).
- 16 Id.
- <sup>17</sup> Wis. Admin. Code §NR 811.02(7).
- <sup>18</sup> Wis. Stat. ch. 162; Wis. Admin. Code ch. NR 112.
- <sup>19</sup> Pub. L. No. 93-523, codified as amended at 42 U.S.C. §300f, et seq.
- <sup>20</sup> 40 C.F.R. pt. 141.
- $^{21}$  Wis. Admin. Code ch. NR 809, formerly NR 109.
- <sup>22</sup> Wis. Admin. Code §§NR 809.03, NR 809.04(48).
- 23 1983 Wis. Laws Act 410 creating Wis. Stat. ch. 160. In particular, see, Wis. Stat. §160.05(6).
- <sup>24</sup> Wis. Admin. Code §NR 140.10, Table 1.
- <sup>25</sup> Wis. Stat. §160.13.
- <sup>26</sup> Wis. Stat. §160.15(1)(a).
- <sup>27</sup> Wis. Admin. Code §NR 140.28(2)-(4).
- 28 This includes cities, Wis. Stat.  $\S62.23(87)(c)$ , towns, Wis. Stat.  $\S60.61(2)(g)$ , and counties, Wis. Stat.  $\S59.92(1)$ . The Dane County Lakes and Watershed Commission also has express authority to include protection of groundwater recharge areas in its implementation plan, Wis. Stat.  $\S33.457(3)(cm)$
- <sup>29</sup> Wellhead protection zoning is encouraged under the federal Safe Drinking Water Act, 42 U.S.C. §300h-7.
- <sup>30</sup> For a general description of this program, *see*, "State of Wisconsin Wellhead Protection Program Plan for Public Water Supplies," DNR, August, 1993.
- 31 Wis. Admin. Code §NR 811.16(5).

<sup>36</sup> For example, wastewater and wastewater sludges can in some circumstances be disposed of by land application. Such discharges are considered discharges to groundwater subject to the water discharge permit program discussed in Chapter 8. Among the most common liquid wastes applied to land are industrial sludges, food processing sludges and certain dairy product wastes such as whey which can serve as soil conditioners. Wis. Admin. Code §SNR 214.10, NR 214.11. Other farm originated wastes including liquid manure are exempt. Wis. Admin. Code §NR 214.03(19).

Various restrictions apply to such discharges. The discharge of toxic or hazardous pollutants, or cleaning wastewaters is generally prohibited. Wis. Admin. Code §NR 214.08(3). The application of liquid wastes must conform to specified methods and avoid private or public wells and floodplains. Wis. Admin. Code §NR 214.08(1). Monitoring of the discharge and groundwater is also required. Wis. Admin. Code §NR 214.08(2). The groundwater standards Wis. Admin. Code §under NR 140 form the basis of permit limits rather than the categorical or water quality based limits.

Where liquid wastes are stored in lagoons, the lagoons must be designed to meet certain standards to assure groundwater protection. Wis. Admin. Code ch. NR 213. For example, under Wis. Admin. Code ch. NR 243, certain lagoons containing agricultural wastes are subject to regulation.

In addition to liquid wastes, other solid and hazardous wastes have the potential to contaminate groundwater. Wisconsin has a very detailed set of regulations which govern solid waste storage and disposal facilities. *See*, Wis. Stat. §144.43, *et seq*. and Wis. Admin. Code chs. NR 500, *et seq*. and 600, *et seq*. A discussion of these provisions is beyond the scope of this volume. However, such facilities must be designed with sufficient liners and groundwater protection measures.

<sup>&</sup>lt;sup>32</sup> For a complete listing of these regulations, *see*, Wellhead Protection Program Plan, App. 6.

<sup>&</sup>lt;sup>33</sup> Wellhead Protection Program Plan at 3.

<sup>&</sup>lt;sup>34</sup> Wis. Stat. §160.21.

<sup>&</sup>lt;sup>35</sup> For example, responses to groundwater contamination from agricultural practices regulated by the Department of Agriculture Trade and Consumer Protection (DATCP) are contained in Wis. Admin. Code ch. ATCP 31.

```
^{37} A design management zone is a 3-dimensional zone extending from 0–300 feet from the edge of a waste source to a point within a property boundary. These distances are set in Wis. Admin. Code § NR 140.22(5).
```

- <sup>38</sup> Wis. Admin. Code §NR 140.22(2).
- 39 Wis. Admin. Code §NR 140.22(3).
- <sup>40</sup> Wis. Admin. Code §NR 140.24(2).
- 41 Id.
- 42 Wis. Admin. Code §NR 140.26(2).
- 43 State v. Mauthe, 123 Wis. 2d 288, 366 N.W.2d 871 (1985).
- 44 Wis. Stat. §144.76(3).
- 45 Wis. Admin. Code ch. NR 700, et seq.
- $^{46}$  Wis. Stat. §144.027(7)(a). If the annual family income exceeds \$45,000, the amount of the award is decreased by 30% of the amount which the claimants' income exceeds \$45,000. Wis. Stat. §144.027(7)(b).
- <sup>47</sup> Wis. Stat. §144.027(7)(c).
- <sup>48</sup> Wis. Stat. §144.027(4m)(a). *See also,* note 46.
- <sup>49</sup> Wis. Stat. §144.027(4).
- <sup>50</sup> Wis. Stat. §144.027(5).
- <sup>51</sup> Wis. Stat. §144.027(11).
- <sup>52</sup> Wis. Admin. Code ch. NR 123.

#### **CHAPTER 10**

## **Wetland Regulations**

This chapter addresses the regulation of wetlands. Historically, wetlands were viewed as undesirable waste lands with an excess of water. As a result, many wetland areas were drained for agriculture or other purposes. By one account, over 40 percent of the original wetland acres in Wisconsin have been drained or filled.<sup>1</sup>

Today, however, wetlands are increasingly viewed as a valuable resource and subject to protection. Wetlands serve many functions including stormwater retention, pollutant filtration, shoreland protection, fish and wildlife habitat areas, and recreational areas. This chapter will briefly review the regulations designed to protect this resource.

## **Agencies Regulating Wetlands**

Wetlands are subject to an intertwined set of regulations from federal, state and local governments. Federal permits are required from the U.S. Army COE for the filling of wetlands. Unlike other federal permit programs, states have generally *not* been delegated authority to administer the federal wetland program. Thus, COE, not the DNR, issues federal permits for filling wetlands. The use of agricultural wetlands may also affect the eligibility of farms to participate in certain federal programs, including commodity price supports, crop insurance, loan and grant programs.

Local regulation of wetlands primarily occurs through shorelandwetland zoning provisions required by state law. Some local governments have enacted additional regulations under their general zoning authority.

State regulation of wetlands by the DNR occurs in two forms. First, the state has certain review authority over federal and local permits. Second, the state has established standards for wetland protection which apply to any state permit or approval where wetlands might be affected.

#### **Wetland Definitions**

Each regulatory program uses its own definition of wetlands. The federal definition of wetlands includes three elements—water, saturated soil and wetland vegetation:<sup>2</sup>

The term "wetlands" means those areas that are inundated or saturated by surface or groundwater at a frequency and duration sufficient to support, and that under normal circumstances do support, a prevalence of vegetation typically adapted for life in saturated soil conditions. Wetlands generally include swamps, marshes, bogs and similar areas.

Specific techniques for identifying wetlands are set forth in the COE Wetlands Delineation Manual (1987).<sup>3</sup>

COE has jurisdiction to regulate wetlands which are considered part of or adjacent to "waters of the United States." Under the broad definition of waters of the United States, COE jurisdiction includes wetlands "adjacent" to navigable waters,<sup>4</sup> artificially created wetlands<sup>5</sup> and waters isolated from navigable waters.<sup>6</sup> Isolated wetlands include those that could be used by migratory birds.<sup>7</sup>

Wisconsin's definition of wetlands is as follows:8

"Wetland" means an area where water is at, near, or above the land surface long enough to be capable of supporting aquatic or hydrophytic vegetation and which has soils indicative of wet conditions.

This definition is in some respects broader than the federal definition, but its application is similar in practice. Wisconsin does not have a detailed wetland delineation manual comparable to the federal manual. The DNR does, however, have lists of wetland soils and plants which serve as guidance for DNR determinations.

Wisconsin has also initiated a wetland mapping program known as the Wisconsin Wetland Inventory. This program identifies wetlands from aerial photos and delineates the types of wetland found at each wetland site. These maps attempt to provide a comprehensive description of wetlands and serve as the delineation for wetlands subject to shoreland/wetland zoning.

However, the use of these maps for other purposes is subject to two limitations. First, they were originally designed to identify wetlands of five acres or more. Although DNR is now mapping wetlands of 2 acres or more, wetlands are subject to some form of state and federal regulation regardless of their size. Thus, wetlands are regulated even if they do not appear on the Wetland Inventory. Second, because the maps are made from aerial photos and are updated only periodically, the accuracy of the area delineated is limited.

# Federal Regulation Under Section 404

#### Wetlands Regulated Under Section 404

Section 404 of the Clean Water Act requires a permit from COE for the discharge of dredge and fill materials into the waters of the United States. Discharges include any addition or redeposition of fill materials or materials from mechanized land clearing, ditching, channelization and other excavation. On the control of the control of

A number of activities are exempt from permitting requirements under Section 404(f). <sup>11</sup> These activities include certain farming activities, maintenance of dams and ponds, and similar functions. Application of these requirements to farming activities is discussed below.

Section 404 permits are issued by COE and are subject to EPA review. COE issues two basic types of permits—individual permits and general permits.

#### **Individual and General Permits**

For an individual permit, a person must submit a permit application which includes information required by COE.<sup>12</sup> Upon receipt, COE reviews the application for completeness, issues a public notice and establishes a public comment period.<sup>13</sup> During this time, a copy is sent to the DNR for water quality certification review. That process is described in the following section.

The District Engineer determines whether there should be a public hearing. After considering public comments and undertaking review of the application, the District Engineer issues a decision.<sup>14</sup>

While permits are issued by COE, standards for granting an individual permit have been established by the EPA as well as COE. <sup>15</sup> COE utilizes a public interest review which weighs the relative costs and benefits of a project. These criteria include concerns related to aesthetics, wetlands, historic values, fish and wildlife, flood hazards, navigation, shore erosion, recreation, water supply, water quality and other factors. <sup>16</sup>

EPA criteria are incorporated into COE regulations.<sup>17</sup> EPA utilizes several sets of criteria. First, the practicable alternatives criteria provides:

[N]o discharge of dredged or fill material shall be permitted if there is a practical alternative to the proposed discharge which would have less adverse impact on the aquatic ecosystem, so long as the alternative does not have other significant adverse environmental consequences.<sup>18</sup>

For nonwater-dependent projects, the regulations presume that practical nonwater or nonwetland alternatives exist. Nonwater-dependent projects are those which do not require a water or wetland site to fulfill their basic purpose.

Second, EPA prohibits any discharge which contributes to a "significant degradation of the waters of the United States." In determining whether degradation occurs, EPA evaluates whether there are significant adverse impacts on aquatic life and wildlife, ecosystem stability and diversity, and recreation, aesthetic and economic values.

In some cases, COE will consider granting a permit if there is a mitigation plan which minimizes wetland losses and replaces wetlands that are taken by a project. <sup>20</sup> Under a memorandum of agreement between EPA and COE, mitigation is only appropriate as part of a three step approach to development in wetlands: (1) potential impacts must be avoided to the maximum extent possible, (2) remaining unavoidable impacts must be reduced to the extent appropriate and practicable, and (3) compensatory mitigation (replacement) will be required for impacts that cannot be minimized.

COE can also authorize certain discharges to wetlands under its general permit authority. General permits apply to specified activities which individually and cumulatively have insignificant impacts. There are two types of general permits; regional permits issued by a district or division engineer on a regional basis and nationwide permits (NWPs) issued by the Chief of Engineers through publication in the federal register applicable on a national basis. <sup>22</sup>

For these activities, an abbreviated application and review process is provided.<sup>23</sup> Instead of using the various criteria for

individual permits, general permits are preapproved if the activity is one eligible for a general permit.

The nationwide permit program now includes 36 categories of activities. <sup>24</sup> For 25 of these categories, no notice must be submitted to the District Engineer prior to commencing the activity, although it may be prudent to do so to assure that the proposed site and activity qualify for such authorization. Where notification is required, COE has 30 days to evaluate the notification and determine whether an individual permit should be obtained. In either case, the project must comply with state water quality certification conditions.

One of the most notable nationwide permits is NWP 26. NWP 26 allows the filling of wetlands between one and ten acres where the wetland is either above the headwaters (with a flow of less than 5 cubic feet per second) or is an isolated wetland provided prior notification is provided to COE.<sup>25</sup> Filling wetlands less than one acre may be authorized without prior notification to COE.<sup>26</sup> As noted below, Wisconsin has imposed significant restrictions to this and other NWPs.

# State Water Quality Certification of Section 404 Permits

Although section 404 of the Clean Water Act authorizes COE to issue permits, state review is required before any 404 permit can be issued. Section 401 of the Clean Water Act requires that an applicant for a 404 permit obtain a certification from the state or a waiver of certification that the discharge will not violate state water quality standards. This requirement gives DNR a form of veto over federal 404 permits.

DNR has promulgated a series of water quality certification procedures in NR 299. NR 299 requires that the applicant submit an application for certification to DNR.<sup>27</sup> The DNR has 120 days to make its certification determination. The DNR may deny, grant or conditionally grant certification, or it may waive certification.<sup>28</sup> Any person affected by the decision may request a contested case hearing or judicial review.<sup>29</sup>

The DNR determination to grant water quality certification depends on whether the discharge complies with water quality standards promulgated under Wis. Stat. chs. 147 and ch. 144, as well as public interest standards under ch. 30,.30 For wetland areas, the applicant must meet the water quality standards in NR 103 discussed below.

Water quality certification applies to nationwide permits as well as individual permits. The DNR operates under a Memorandum of Agreement with COE which establishes standard "regional conditions" which apply to NWPs.<sup>31</sup> These regional conditions function as additional restrictions on the NWP. For example, in Wisconsin a NWP 26 permit is not authorized for fills larger than two acres, among other limitations.

In most cases, if the regional conditions are satisfied, water quality certification is granted. However, in some cases, such as NWP 26, the regional conditions require that an individual water quality certification still be obtained.

# Federal Regulation of Agricultural Practices in Wetlands

Special provisions apply to the regulation of wetlands affected by agricultural activities. Section 404 specifically exempts certain agricultural practices and provides nationwide permits for others. In addition, however, a separate law, the National Food Security Act contains wetland conservation provisions sometimes known as the "Swampbuster Act" which also impact agricultural activities in wetland areas. The interaction of these various provisions are noted below.

#### Section 404 Provisions

Section 404(f) of the Clean Water Act exempts discharges of dredge or fill material associated with certain agricultural activities including normal farming, ranching, and silvicultural activities.<sup>32</sup> Normal farming activities include cultivating, harvesting, minor drainage, plowing and seeding but not land clearing activities.<sup>33</sup>

In addition, to be eligible for the exemption, the activity must be part of an established on-going operation and must not convert the wetland area to dry land.<sup>34</sup> At any point where these conditions are not satisfied, the wetland can be "recaptured" for purposes of COE jurisdiction under section 404.<sup>35</sup> For example, if a farmer was using a field which contained a wetland area for normal farming activity, that activity would not require a section 404 permit provided that the wetland was not converted to dry land. However, if the farmer were to sell the property to a developer who fills the wetland area, the wetland would be recaptured and any fill activities would require a 404 permit.

In addition to the exemption provided under Section 404(f), there are several nationwide permits which allow the filling of wetland areas for activities relating to farming such as the erection of farm buildings, cranberry production, and certain road crossings.<sup>36</sup>

#### **Swampbuster Provisions**

Swampbuster provides that federal price supports, crop insurance, loans and other federal payments will not be provided for any commodity produced on a "converted wetland" and that any person who converts a wetland after November 28, 1990, will be ineligible for such assistance for that and all subsequent crop years.<sup>37</sup>

For purposes of this provision, a converted wetland means a wetland that has been drained, dredged, filled, leveled or otherwise manipulated to make the production of an agricultural commodity possible. Wetlands converted prior to December 23, 1985, are exempt from this provision.

To provide consistency between this program and section 404, COE has now excluded prior converted crop land from the definition of waters of the United States subject to COE jurisdiction.<sup>38</sup> To maintain prior converted crop land status, however, the area must be inundated by water for no more than 14 consecutive days during the growing season and must not include a pothole or playa wetlands.<sup>39</sup>

The Swampbuster provisions restrict agricultural activities beyond the requirements of section 404 in several significant respects. First, while section 404 is limited to discharges of dredge or fill materials, the Swampbuster provisions apply to *any* activity that can convert a wetland, including draining or other manipulation which impairs or reduces the flow, circulation or reach of water to the wetland. Second, while section 404 allows the permanent conversion of wetland if a permit is obtained, under Swampbuster, penalties may apply even if a permit is obtained.

Swampbuster does, however, allow farming in a wetland area if the wetland area became available as the result of a natural condition such as drought or if it could be farmed without action by the producer that destroyed a natural wetland characteristic.<sup>40</sup>

### Local Regulation— Shoreland/Wetland Zoning

#### Scope of Shoreland/Wetland Zoning

Shoreland/wetland zoning is a state mandated requirement for local zoning according to standards promulgated by DNR. These requirements apply to counties, villages, and cities, but may also be adopted by towns.<sup>41</sup>

Not all wetlands are regulated. To be regulated under the program wetlands must meet the following criteria:

- The wetland must be shown on the Wisconsin Wetland Inventory map (usually limited to wetlands of five acres or more).<sup>42</sup>
- The wetland must be located within shorelands. Shorelands are defined as lands within 1,000 feet of a navigable lake, pond, or flowage; or lands within 300 feet of a navigable river or stream or to the landward side of the floodplain (i.e., lands within the floodplain), whichever distance is greater. These distances are measured from the OHWM of the waterbody.<sup>43</sup>

# Implementation of Shoreland/Wetland Zoning Ordinances

The local unit of government has six months to zone all shoreland/wetland areas designated on the Wisconsin wetland inventory maps after the map has been approved by DNR and issued to the local unit. Adoption of these zoning maps and ordinances requires a public hearing in accordance with the normal local zoning procedures.

The shoreland/wetland district is usually an overlay onto existing zoning classifications and supersedes any other less restrictive zoning requirement. In some cases the shoreland/wetland district is zoned as wetland conservancy. Permitted uses in such zones are limited to the following 12 categories:

- Hiking, fishing, trapping, hunting, swimming, and boating
- Harvesting of wild crops
- Silviculture
- Pasturing of livestock

- Cultivation of agricultural crops
- Construction and maintenance of duck blinds
- Construction and maintenance of certain nonresidential buildings
- Construction and maintenance of piers, docks, walkways provided that no filling, flooding, dredging, draining, ditching or excavating is done
- Establishment and development of public and private parks, recreational areas and boat access sites
- Construction of electric, gas or other utility lines
- Construction and maintenance of railroad lines
- Maintenance and repair of existing town and county highways and bridges<sup>44</sup>

All uses not permitted are prohibited. Similar limitations apply to shoreland wetlands in cities and villages, although they are somewhat less stringent.<sup>45</sup>

Local governments must follow these minimum standards but may enact more stringent standards.<sup>46</sup> Therefore, whenever a shoreland/wetland zoning question is presented the specific local zoning ordinance should be reviewed.

Shoreland/wetland areas can be rezoned to allow otherwise prohibited uses by amendment of the shoreland/wetland map. Rezoning is prohibited if it results in a significant adverse impact on:

- Storm and flood water storage capacity
- Maintenance and dry season stream flow, discharge of groundwater to wetland
- Filtering or storage of sediments, nutrients or contaminants
- Shoreline protection against soil erosion
- Fish spawning, breeding, nursery or feeding grounds
- Wildlife habitat
- Areas of special recreational, scenic or scientific interest

Local governments may also reject a request for rezoning on public interest grounds.<sup>47</sup>

Any amendment must go through a zoning amendment procedure including notice, public hearing and development of written findings in support of the need for a zoning change in accordance with the rezoning criteria noted above. During this process, any such zoning proposal must be reviewed by the DNR for consistency with the standards of NR 115 or NR 117.

#### **DNR Review and Approval**

If a local government does not have an ordinance that complies with the DNR regulations, the DNR may adopt such an ordinance for the local government to administer. All counties and many cities and villages have shoreland/wetland zoning ordinances in place. Where the DNR has adopted an ordinance for a local unit of government, it may initiate enforcement proceedings for ordinance violations.<sup>48</sup>

The DNR retains jurisdiction to review any amendment to the zoning ordinance and commence action to remedy any noncomplying amendments. In addition, the DNR has the authority to review decisions granting special exceptions, conditional uses and variances to the ordinance and may appeal local zoning decisions.

### **State Wetland Regulations**

#### **DNR General Wetlands Policy**

DNR policy on wetlands set forth in NR 1.95 was originally adopted in 1978. While it has been largely superseded by NR 103 discussed below, it still reflects DNR policy.<sup>49</sup>

The stated wetland policy is that "wetlands shall be preserved, protected and managed to maintain, enhance or restore their values in the human environment." This policy is based on Natural Resource Board findings which identify wetland values and tie wetland preservation to the trust doctrine. NR1.95(3)(a) provides in part:

The state's policy as articulated in its trusteeship of navigable waters and the statutes enacted to further the protection and enhancement of the quality of its waters, creates a presumption against activities which adversely affect those wetlands under department jurisdiction or control.

To implement this policy, the DNR is directed to give primary consideration to reasonable alternatives that avoid adverse wetland impacts. When all alternatives affect wetlands, the project shall be conducted in a manner which minimizes the loss of wetlands and results in the least overall adverse environmental effects. When wetlands are affected, the applicant must demonstrate that the project needs to be in a wetland and is technically, economically and environmentally feasible.<sup>51</sup>

In applying this policy to regulatory programs, the DNR must consider potential irreversible wetland impacts, impacts on scarce natural resources, other uses of wetlands in this area, cumulative impacts of piecemeal alterations and other factors.<sup>52</sup>

NR 1.95 is a policy statement and does not confer independent regulatory authority. Until NR 103 was promulgated, it served as guidance for implementing existing regulatory programs such as the public interest test under Wis. Stat. ch. 30. Prior to NR 103, regulatory standards for wetlands existed only for programs such as mining.<sup>53</sup>

# NR 103—Water Quality Standards for Wetlands

In 1991, DNR promulgated NR 103 which established water quality standards for wetlands. NR 103 is applicable to all DNR regulatory, planning, management, liaison and financial aid determinations which affect wetlands. This includes permits under Wis. Stat. chs. 30, 31, 144, 147, and water quality certification of federal permits such as § 404 permits.

Absent some existing DNR regulatory, planning, management or financial activity NR 103 does not apply. Of course, there may be situations where a DNR regulatory approval is not required, but a federal §404 permit is required. In such a case the water quality certification process is sufficient to subject the project to NR 103 standards.

The NR 103 decision process involves several key steps.<sup>54</sup> The first step in the decision process is to determine whether the project is "water dependent." Like the federal definition, a water dependent project is one where the "activity is of a nature that requires location in or adjacent to surface waters or wetlands to fulfill its basic purpose."<sup>55</sup> A marina is water dependent. A shopping center or landfill is not.

If a project is considered water dependent, then the impacts of the project on the wetlands must be assessed. If it is not considered water dependent, then the applicant must first consider whether there are practicable alternatives to the project before assessing impacts.<sup>56</sup>

The practicable alternatives analysis requires the applicant to demonstrate that there are no practicable alternatives to the project. A practicable alternative means, "available and capable of being implemented after taking into consideration cost, available technology and logistics in light of overall project purposes." This is a very difficult and subjective process. If there is a practicable alternative, NR 103 standards are not met.

The final test is to assess whether there are significant adverse impacts from the project on wetland functional values. This test applies to a water dependent project or a non-water dependent project for which there are no practicable alternatives.

Wetland functional values are broadly defined and include: stormwater storage, pollutant filtration, shoreline protection, habitat for aquatic organisms, habitat for wildlife and recreational, cultural, scientific and aesthetic values. To determine what these values are, a wetland assessment is required.

It is important to note that these functional values can be impacted by a variety of activities, not just fill. For example, dewatering an aquifer which dries up a wetland could have an impact on the wetland functional values. Moreover, unlike the federal program, NR103 does not expressly recognize compensatory mitigation as a method of reducing or replacing adverse effects on wetland functions.

If there is a significant adverse impact on wetland functional values, the DNR will make a finding that NR103 standards are not met.

## **Notes**

<sup>1</sup> T. Dahl, *Wetlands Losses in the United States 1780's-1980's*, U.S. Department of the Interior Fish & Wildlife Service (1990), p. 6.

 $^2$  33 C.F.R. §328.3(b). An identical definition is used by EPA at 40 C.F.R. §230.3(5).

<sup>3</sup> The federal wetland delineation manual has been the subject of considerable controversy. The 1987 manual was replaced by a joint publication of COE, EPA, the U.S. Fish and Wildlife Service, and the Soil Conservation Service known as the Federal Manual for Identifying and Delineating Jurisdictional Wetlands (1989). In 1991, a proposed revision to that manual was prepared. It received over 60,000 comments and was ultimately withdrawn. In the controversy which ensued, Congress directed that COE not use the 1989 manual in the Energy and Water Development Appropriations Act of 1992, Pub. L. 102-580. As a result, COE and EPA returned to using the 1987 manual. *See*, 58 Fed. Reg. 45032. Guidelines for future revisions are being prepared by the National Academy of Sciences and are expected in 1995.

 $^{10}$  33 C.F.R . §323.2(d) as amended at 58 Fed. Reg. 45035; the so-called Tulloch rule. For purposes of the rule, vegetation that is cut above the surface and then lifted into windrows without causing redeposition of excavated material does not require a permit. Similarly, activity which does not cause an identifiable individual or cumulative adverse effect on any aquatic function may be considered *de minimis* and would not require a permit. *Id*.

<sup>&</sup>lt;sup>4</sup> United States v. Riverside Bayview Homes, 474 U.S. 121 (1985).

<sup>&</sup>lt;sup>5</sup> Swanson v. United States, 789 F.2d 1368 (9th Cir. 1986).

<sup>&</sup>lt;sup>6</sup> Hoffman Homes, Inc. v. Administrator, USEPA, 999 F.2d 256 (7th Cir. 1993); State of Utah v. Marsh, 740 F.2d 799 (10th Cir. 1984).

<sup>&</sup>lt;sup>7</sup> 33 C.F.R. §328.3; 51 Fed. Reg. 41217 (Nov. 13, 1986).

 $<sup>^8</sup>$  Wis. Stat. §23.32(1). Similar definitions are found in Wis. Admin. Code §§NR 1.95(4)(c), NR 115.03(13), NR 117.03(12) and NR 103.03.

<sup>&</sup>lt;sup>9</sup> Section 404 of the Clean Water Act is codified as amended at 33 U.S.C. §1344. For a more exhaustive review of federal wetland law, *see*, W. Want, *Law of Wetlands Regulation*, Clark Boardman Callaghan, c. 1992.

<sup>&</sup>lt;sup>11</sup> 33 U.S.C. §1344(f)(1); 33 C.F.R. §323.4.

- <sup>12</sup> 33 C.F.R. §325.1(c) and (d).
- <sup>13</sup> 33 C.F.R. §325.2(a)(1)-(2).
- 14 33 C.F.R. §325.2(a)(3)-(6).
- <sup>15</sup> 40 C.F.R. §230.10 and 33 C.F.R. §320.4.
- 16 33 C.F.R. §320.4(a).
- 17 Id.
- <sup>18</sup> 40 C.F.R. §230.10(a).
- <sup>19</sup> 40 C.F.R. §230.10(c).
- <sup>20</sup> 33 C.F.R. §320.4(r).
- <sup>21</sup> 33 U.S.C. §1344(e)(1).
- 22 33 C.F.R. §320.1(c).
- 23 <sub>Id</sub>.
- <sup>24</sup> These activities include:
  - 1. Aids to Navigation
  - 2. Structures in Artificial Canals
  - 3. Maintenance
  - 4. Fish and Wildlife Harvesting, Enhancement, and Attraction Devices and Activities
  - 5. Scientific Measurement Devices
  - 6. Survey Activities
  - 7. Outfall Structures
  - 8. Oil and Gas Structures
  - 9. Structures in Fleeting and Anchorage Areas
  - 10. Mooring Buoys
  - 11. Temporary Recreational Structures
  - 12. Utility Line Backfill and Bedding
  - 13. Bank Stabilization
  - 14. Road Crossing
  - 15. U.S. Coast Guard Approved Bridges
  - 16. Return Water From Upland Contained Disposal Areas
  - 17. Hydropower Projects
  - 18. Minor Discharges
  - 19. 25 Cubic Yard Dredging
  - 20. Oil Spill Cleanup

- 21. Surface Mining Activities
- 22. Removal of Vessels
- 23. Approved Categorical Exclusions
- 24. State Administered Section 404 Programs
- 25. Structural Discharge
- 26. Headwaters and Isolated Waters Discharges
- 27. Wetland Restoration Activities
- 28. Modifications of Existing Marinas
- 32. Completed Enforcement Actions
- 33. Temporary Construction and Access
- 34. Cranberry Production Activities
- 35. Maintenance Dredging of Existing Basins
- 36. Boat Ramps
- 37. Emergency Watershed Protection
- 38. Cleanup of Hazardous and Toxic Waste
- 40. Farm Buildings

33 C.F.R. pt. 330, App. A.

<sup>&</sup>lt;sup>25</sup> These terms are defined at 33 C.F.R. §330.2.

<sup>&</sup>lt;sup>26</sup> But filling wetlands less than one acre can require notice if it could affect more than one acre. *See, O'Connor v. Corps of Engineers,* 801 F. Supp. 185 (N.D. Ind. 1992).

<sup>&</sup>lt;sup>27</sup> Wis. Admin. Code §NR 299.03.

<sup>&</sup>lt;sup>28</sup> Wis. Admin. Code §NR 299.05.

<sup>&</sup>lt;sup>29</sup> Wis. Admin. Code §NR 299.05(6),(7).

<sup>&</sup>lt;sup>30</sup> Wis. Admin. Code §NR 299.04.

<sup>&</sup>lt;sup>31</sup> See, "Interagency Coordination Procedures, Corps. of Engineers and Wisconsin Department of Natural Resources," effective February 13, 1992.

<sup>32 33</sup> U.S.C. §1344(f)(1).

<sup>&</sup>lt;sup>33</sup> 33 C.F.R. §323.4; 58 Fed. Reg. 45026-27.

<sup>34</sup> Id.

<sup>35 33</sup> U.S.C. §1344(f)(2).

<sup>&</sup>lt;sup>36</sup> 33 C.F.R. pt. 330, App. A; NWPs 40, 34, 14.

- <sup>37</sup> 16 U.S.C. §3821.
- 38 58 Fed. Reg. 45028, et seq.
- 39 Id.
- 40 16 U.S.C. §3822(b)(1)(D).
- 41 *See*, Wis. Stat. §59.971 (counties), Wis. Stat. §61.351 (villages), and Wis. Stat. §62.231 (cities). Wis. Stat. §60.625, created by 1993 Wis. Act 246 authorizes but does not require towns to enact such ordinances, if they have ordinance authority.
- 42 The mandate to cities and villages is expressly limited to wetlands of five acres or more. Wis. Stat. §§61.135(3), 62.231(3). The mandate to counties is not specified by statute, but is tied to the Wetland Inventory by rule, Wis. Admin. Code §NR 115.05(2). Thus, if the Wetland Inventory shows wetlands less than five acres, arguably, the county's obligation extends to those wetland areas.
- 43 Wis. Stats. §§144.26(2)(f) and 59.971(1).
- 44 Wis. Admin. Code §NR 115.05(2)(c).
- 45 See, Wis. Admin. Code §NR 117.05(2).
- $46\,\mathrm{The}$  exception is that counties cannot refuse to allow the list of uses permitted in Wis. Admin. Code NR 115.
- 47~See, Wis. Admin. Code §NR 115.05(2)(e); Wis. Admin. Code §NR 117.05(4).
- 48 Wis. Stat. §87.30.
- 49 See, Wis. Admin. Code §NR 103.05(2).
- <sup>50</sup> Wis. Admin. Code §NR1.95(4).
- <sup>51</sup> Wis. Admin. Code §NR1.95(5).
- <sup>52</sup> Wis. Admin. Code §NR1.95(6).
- <sup>53</sup> See, Wis. Admin. Code §NR 132.06(4).
- $^{54}$  Because the requirements under NR 103 parallel many of the requirements for granting a § 404 permit, case law interpreting § 404 can be instructive even though it is not binding in resolving NR 103 issues.

<sup>&</sup>lt;sup>55</sup> Wis. Admin. Code §NR 103.07(2).

 $<sup>^{56}</sup>$  However, the availability of alternatives has been considered by DNR in the impact assessment process for water dependent projects as well.

<sup>57</sup> Wis. Admin. Code NR103.07(l).

#### **CHAPTER 11**

## Remedies

This chapter addresses the various rights and remedies that individuals have to enforce or utilize their water rights. In particular, this chapter discusses three types of proceedings: lawsuits by one individual against another to enforce common law rights, participation in administrative proceedings to obtain or object to agency permits, and actions designed to precipitate enforcement proceedings by the state against individuals.

# Remedies Available Through Private Lawsuits

Where the actions of another damage or interfere with a person's water rights, private lawsuits can provide a remedy. Remedies include monetary compensation or court orders to prevent or enjoin harmful conduct. All lawsuits must be brought within a certain time from the alleged wrong. These time periods, known as statutes of limitations, are established by state statute.<sup>1</sup>

## **Property Right Actions**

Earlier sections of this volume have enumerated various individual rights with respect to water use. In some cases those rights may be reflected in a deed. In other cases the extent of title depends on common law doctrines such as accretion and reliction, discussed in Chapter 2, or prescriptive easements discussed in Chapter 6. Disputes over the extent of property rights can be resolved by a quiet title action, also known as a declaration of title action.<sup>2</sup>

When there is a contractual document governing water rights, an action can be brought to enforce those rights. Contract actions must establish the existence of a valid contract, a breach of the terms of that contract and damages.<sup>3</sup> A party may affirm the contract and seek damages, rescind the contract and seek restitution, or seek to reform the contract or deed to reflect the intent of the parties.<sup>4</sup>

An action can also be brought to have the DNR issue a determination of whether certain structures interfere with riparian rights.<sup>5</sup>

#### **Common Law Tort Actions**

In many cases, water rights have not been reduced to contract. In those cases, basic common law principles governing water usage would apply. Where a person is being deprived of a reasonable use of the water or where another person's use is causing unreasonable impacts, a lawsuit can be initiated on various tort theories of law.<sup>6</sup>

A tort action is a lawsuit brought by a private party who has been injured (the plaintiff) against the person causing the injury (the defendant). The action can seek to recover money for the damages inflicted or it can seek to have wrongful conduct stopped or enjoined.

There are several types of tort actions. Each type of action requires the proof of different factual elements. The most common tort theories applicable in water law cases are: nuisance, trespass and misrepresentation.

A nuisance action arises when there is an unreasonable interference with another person's use or enjoyment of his property. Nuisances can be considered public or private. A defendant is liable in a nuisance action only if the conduct is considered unreasonable. The concept of reasonableness involves balancing the utility of the defendant's conduct against the harm to the plaintiff. Nuisance actions have been brought to remedy surface water and groundwater pollution, obstructions to navigation, surface water runoff and other nuisance activities. An activity may create a private nuisance even though it is not illegal. However, many violations of the law, including violations of Wis. Stat. ch. 30 are declared nuisances.

A trespass action is an intentional or negligent entry upon another person's land without permission.<sup>14</sup> While one normally thinks of trespass in the context of a person physically entering onto another's property, such as walking on riparian land, it can also be a trespass to cause or allow surface water to cross the boundary of the premises.<sup>15</sup> Similarly, the movement of contaminated groundwater onto a neighboring property may constitute a trespass.<sup>16</sup>

A misrepresentation action arises when a person misrepresents a fact upon which another reasonably relies to his or her detriment. This situation can arise where a party failed to adequately disclose the presence of contamination at the time the property was purchased, or the status of riparian rights, or the existence of a floodplain.<sup>17</sup> Current residential offer-to-purchase forms require that a list of representations be made including representations

concerning the presence of floodplains, the existence of on-site contamination and the adequacy of wells.<sup>18</sup>

There are three classes of misrepresentation in Wisconsin—intentional, strict, and negligent misrepresentation.<sup>19</sup> Common elements in all three classes are: the representation must be of a fact and made by the defendant, the representation must be untrue, and the plaintiff must believe such representation to be true and rely on it to his damage.

#### **Tort Law Remedies**

Persons bringing a tort action can seek to recover money for damages caused or may seek to enjoin offending conduct. Two types of monetary awards may be obtained; compensatory damages and punitive damages. Compensatory damages are monetary compensation for the harm suffered.<sup>20</sup> Damages for injury to property may include the cost to repair or replace the property or the diminished value of the property.<sup>21</sup>

Punitive damages can be awarded where the conduct of the defendant is intentional, malicious or otherwise outrageous.<sup>22</sup> Punitive damages are intended to punish the wrongdoer for his conduct and to deter others from similar conduct.<sup>23</sup>

Injunctive relief is a court order directing the defendant to stop or "abate" the offending conduct. An injunction is a means of preventing continued or repeated harmful conduct.<sup>24</sup> An injunction may be an appropriate remedy in the case of a continuing nuisance or where the harm caused by a nuisance cannot be adequately compensated by damages.<sup>25</sup>

## Remedies Available Through Participation in Permit Proceedings

Many water related activities require the issuance of permits from the Wisconsin DNR or other agencies. The issuance of permits from state agencies is subject to statutory procedures which provide due process to the permit applicant as well as an opportunity for the public to comment on the proposed permit.

The exact procedures may vary depending on the type of permit issued. However, unless the permit is for a minor activity, a permit is not usually issued until there has been a public notice of the permit. There are three ways in which members of the public may participate in the permit process; a public hearing, a contested case hearing, and judicial review.

The issuance of permits from local governments is subject to similar opportunities for participation. These procedures are discussed at the end of this section.

## **Public Hearings**

In some cases, the DNR automatically holds a public hearing before issuing a permit. More commonly however a public hearing must be requested within a certain time period following the public notice, usually 30 days.

A public hearing is a forum where interested members of the public can state their views with respect to the proposed permit. The DNR usually appoints a hearing officer to conduct the hearing but the hearing is not a formal legal proceeding. At a public hearing there is no cross examination, the rules of evidence do not apply, there is no formal record and there are no pre-hearing procedures.

## **Contested Case Hearing**

A contested case hearing is a formal legal proceeding. It involves a full evidentiary hearing much like a trial. Although the procedures for conducting contested case hearings in Wisconsin are generally set forth by statute, <sup>26</sup> some agencies have created additional procedures by rule. <sup>27</sup>

Contested case hearings on DNR permits are conducted by an administrative law judge (ALJ) from the Division of Hearings and Appeals at the Department of Administration.<sup>28</sup> The decision is based on the testimony and exhibits that comprise the formal hearing record.

Like a trial judge, an ALJ may issue subpoenas and hold prehearing conferences, and the parties are entitled to pre-hearing discovery. While an ALJ is not strictly bound by the rules of evidence, general evidentiary rules are commonly applied.<sup>29</sup> The agency can direct that the hearing examiner's decision be the final decision of the agency or that the record be certified back to the agency for the final decision.<sup>30</sup>

In Wisconsin, the availability of a contested case hearing may be defined or restricted by statute. For example, a right to a contested case hearing is provided to applicants and the public for water discharge permits.<sup>31</sup> In addition, the holder of a license has a right to a contested case hearing where an agency action concerns the grant, denial or renewal of the license.<sup>32</sup>

Where a statute does not specifically provide a right to a contested case, a person may petition the agency to have a matter heard as a contested case under the general contested case hearing provision of Wis. Stat. §227.42. <sup>33</sup> A person can obtain such a hearing if he or she can meet the following basic requirements sometimes referred to as standing requirements:

- A substantial interest of the person is injured in fact or threatened with injury by agency action or inaction;
- There is no evidence of legislative intent that the interest is not to be protected;
- The injury to the person requesting a hearing is different in kind or degree from the injury to the general public caused by the agency action or inaction; and
- There is a dispute of material fact.

#### Judicial Review

All final agency decisions are subject to judicial review under the procedures in Wis. Stat. ch. 227.<sup>34</sup> Judicial review of agency decisions can be commenced by filing a petition within 30 days after the issuance of a decision (unless a party has requested a rehearing).<sup>35</sup>

To be entitled to petition for judicial review, a person must meet a two-part standing test: the decision must cause the petitioner an injury; and the interest alleged must be protected by law.<sup>36</sup> Although standing has been liberally construed in Wisconsin, petitioners must show that the injury be direct and substantial,<sup>37</sup> and that the interest being asserted was intended to be protected by the law.<sup>38</sup>

While the procedures in civil actions are generally applicable in ch. 227 reviews,<sup>39</sup> judicial review is a review of the existing administrative hearing record. Except in unusual circumstances, the court does not take any new or additional evidence.<sup>40</sup>

The burden of proof in a judicial review proceeding is on the party challenging the agency action. By statutory directive, courts are to defer to the agency decision in several respects. First, a court must defer to an agency's findings of fact if supported by substantial evidence in the record. Unbstantial evidence is not a preponderance of evidence, but only enough evidence so that a reasonable person could have reached the conclusion the agency reached. Second, while not strictly bound to an agency's interpretations of law, a court will give an agency interpretation "great weight," particularly if it has been longstanding and

without challenge, or where the agency has specialized knowledge and expertise.<sup>43</sup>

The deference given to an agency decision means that every effort should be made to make your points known at the agency level. If you are unsuccessful in convincing the agency, you must at least develop your argument before the agency so it becomes part of the agency record on review.

The decision of the court is appealable as a matter of right to the Wisconsin Court of Appeals,<sup>44</sup> and is appealable to the Wisconsin Supreme Court at the discretion of the Court.

## Local Proceedings

For some activities such as development in shorelands, floodplains and wetlands, local zoning approvals must be obtained. In other cases, there may be local zoning restrictions which regulate activities in public waters such as local boating restrictions or local pierhead lines. While the specific procedures related to local zoning matters may vary from one community to another, most local governments use similar procedures set forth by statute.<sup>45</sup>

To understand the type of rights individuals have to participate in local zoning procedures it is important to understand both the type of local approval required and the body responsible for granting that approval. Basically, there are two levels of local zoning authority and a right of judicial review.

The first level of local zoning authority is the planning and zoning committee or planning commission. <sup>46</sup> The planning and zoning authority has primary authority for adopting zoning ordinances and in the case of cities, adopting official city maps. Typically, the procedure for adopting a zoning ordinance begins with a recommendation from the planning and zoning authority followed by a public hearing. Ultimately, because zoning ordinances are legislative acts, the official governing body such as the county board or city council must approve of a zoning ordinance. <sup>47</sup>

Aside from playing a key role in the adoption of ordinances, the planning and zoning authority grants routine zoning approvals as well as conditional use permits sometimes referred to as special exceptions. In addition, a zoning administrator or building inspector may report to the planning and zoning authority for purposes of the administration and enforcement of zoning ordinances.

The second level of local zoning authority is known either as a Board of Adjustment on the county level or a Board of Appeals on the city and village level. Boards of Adjustment or Appeals have three primary roles. First, like planning and zoning authorities, they may be granted the authority to issue conditional use permits. Second, Boards of Adjustment or Appeals can grant variances. Finally, Boards of Adjustment or Appeals can hear appeals of decisions, orders or requirements of the zoning administrator, building inspector or planning and zoning authority.

In the case of appeals to a Board of Adjustment or Appeals, persons may be represented by counsel and review is on the record and subject to basic due process requirements. However, as a practical matter, these hearings tend to be somewhat less formal than contested case hearings conducted by the state.

Appeals to the Board of Adjustment or Appeals may be taken by any person that is considered "aggrieved" by a determination of a building inspector or administrative officer. This standing requirement has been broadly construed to afford anyone that is potentially affected by a decision the right to appeal.<sup>49</sup>

Final decisions of the Board of Adjustment or Appeals may be appealed by a common law procedure known as a writ of certiorari to the circuit court.<sup>50</sup> Certiorari is a form of judicial review of the agency's determination and functions much like judicial review under Wis. Stat. ch. 227.<sup>51</sup> Any person that is aggrieved by a decision of the Board of Adjustment or Appeals may seek remedy by certiorari.

Until a person has availed themselves of review by the Board of Adjustment or Appeals, most courts will not permit judicial review by writ of certiorari on the theory that the aggrieved person has not "exhausted their administrative remedies." Nevertheless, there are cases where courts have held that the Board of Adjustment or Appeals does not have jurisdiction to review a determination of the Plan Commission and in such cases a writ of certiorari may be filed without going to the Board of Adjustment or Appeals. 53

In addition to specific rights to a hearing provided elsewhere, Wis. Stat. ch. 68 also provides for a right to a full adjudicatory case hearing for certain designated types of decisions. Although subject to numerous limitations,<sup>54</sup> such a hearing may be granted for a denial, suspension or revocation of a permit or license, the denial of grants of money and the imposition of penalties.<sup>55</sup> Final decisions are also subject to judicial review.<sup>56</sup>

## **Enforcement Proceedings**

Where there is a violation of federal law, the federal Clean Water Act provides the right to file a citizen suit.<sup>57</sup> A citizen suit is available where there is an ongoing federal law violation, no enforcement action has been commenced by the state or EPA and the citizen has provided a notice 60 days prior to filing suit.<sup>58</sup> A court can impose penalties for any violation and can award attorneys fees to a citizen who prevails in the action.

Where an individual is in violation of a state law, permit or order of the DNR, the State of Wisconsin may initiate an enforcement proceeding. There are two ways in which private individuals may help initiate such proceedings.

First, an individual who observes a violation or has knowledge that it may occur may report the violation to the DNR. The DNR maintains district and area offices throughout the state which serve as the first line for enforcement activities. Any reports of violations should be made to the district office in which the activity is occurring. A listing of DNR district offices and phone numbers is contained in Appendix A.

The second way that private citizens may be involved in enforcement proceedings is through the filing of a six-citizen complaint. Six or more citizens may file a verified complaint with the DNR relating to alleged or potential "environmental pollution." Once the DNR receives such a complaint, it must serve a copy on the alleged violator who then has an opportunity to file an answer with the DNR. A contested case hearing is then held on the complaint.

After the contested case hearing, the DNR files findings of fact, conclusions of law and an order directing that action be taken to correct the violation or dismissing the complaint. If the DNR finds the complaint was filed maliciously or in bad faith the alleged violator is entitled to recover the expenses of the hearing in a civil action.

If the DNR begins an enforcement process either on its own motion or as a result of a request by others it can follow one of two procedures. For certain water related violations, the DNR has the authority to issue citations. <sup>60</sup> This authority applies to violations of Wis. Stat. chs. 26-31. These citations are issued by DNR wardens in accordance with abbreviated procedures which include the imposition of minor forfeitures, orders for restoration of environmental damage, arrest without warrant, searches and questioning without warrants and expedited court proceedings. <sup>61</sup>

In addition, Wis. Stat. §29.29 makes any discharges of pollutants or other material into waters of the state subject to this process.<sup>62</sup>

The more common procedure is followed by what is known as a stepped enforcement process. That process involves a sequence of escalating steps to obtain compliance. Typically it begins with a letter notice stating the nature of the violation and the need for compliance. The DNR may then proceed to issue an administrative order and if necessary may refer the matter for judicial action.

If the matter is referred to for judicial action, the judicial proceedings become the responsibility of the Wisconsin Department of Justice (DOJ) which can initiate either civil or criminal proceedings for violations of environmental laws.

In both civil and criminal judicial proceedings, the State may seek injunctive relief to stop the conduct causing the violation and or to remediate the damage that has been caused. In addition, the State may seek civil or criminal fines or forfeitures. The range of forfeitures is established by statute and the court has discretion to set a forfeiture that is proportionate to the offense within that range.

Civil forfeitures for violations of either water discharge permits under Chapter 147 or water permits under Chapter 30 may not be less than \$10 nor more than \$10,000 for each violation. Each day of a continued violation is considered a separate offense.

Criminal fines and forfeitures are also available for wilfull or negligent violations of water discharge permits. A first time violator may be convicted of a misdemeanor involving a fine up to \$25,000 and six months in jail. A repeat violator may be subject to a \$50,000 fine and up to one year in jail. Criminal forfeitures are also available for other selected permit violations. For example the violation of Wis. Stat. §30.12 provides for a misdemeanor conviction up to six months in jail and a \$1000 fine.

Finally, the DNR may recover costs for water pollution including the costs of replacing fish or other wildlife destroyed by the discharge.<sup>63</sup>

### **Notes**

<sup>1</sup> Wis. Stat. ch. 893.

<sup>&</sup>lt;sup>2</sup> Wis. Stat. ch. 841. *See e.g., W. H. Pugh Coal Co. v. State,* 105 Wis. 2d 123, 312 N.W.2d 856 (Ct. App. 1981); *Jansky v. City of Two Rivers,* 227 Wis. 228, 278 N.W. 527 (1938) in which declaration of title actions were brought to resolve issues concerning accretions to the riparian property.

<sup>&</sup>lt;sup>3</sup> St. Francis Savings & Loan Association v. Hearthside Homes, Inc., 65 Wis. 2d 74, 221 N.W.2d 840 (1974).

<sup>&</sup>lt;sup>4</sup> Eklund v. Koenig & Associates, Inc., 153 Wis. 2d 374, 451 N.W.2d 150 (Ct. App. 1989), DeSimone v. Kramer, 77 Wis. 2d 188, 252 N.W.2d 653 (1977).

<sup>&</sup>lt;sup>5</sup> Wis. Stat. §30.14(2); Wis. Admin. Code §NR 326.06(2).

 $<sup>^6</sup>$  A general description of such actions, focusing on nuisance actions, is found in P. Davis, "Theories of Water Pollution Litigation," 1971 Wis. L. Rev. 738.

<sup>&</sup>lt;sup>7</sup> Nosek v. Stryker, 103 Wis. 2d 633, 643, 309 N.W. 2d 868 (Ct. App. 1981); Abdella v. Smith, 34 Wis. 2d 393, 149 N.W.2d 537 (1967).

<sup>&</sup>lt;sup>8</sup> This standard is based on RESTATEMENT (SECOND) OF TORTS §822 and has been applied in claims involving groundwater withdrawal, *State v. Michels Pipeline Construction, Inc.*, 63 Wis. 2d 278, 217 N.W. 2d 339, 219 N.W.2d 308 (1974) and surface water runoff, *State v. Deetz*, 66 Wis. 2d 1, 224 N.W. 2d 407 (1974). Groundwater contamination can also constitute a private nuisance under Wisconsin law. *Fortier v. Flambeau Plastics Co.*, 164 Wis. 2d 639, 676, 476 N.W.2d 593 (Ct. App. 1991).

<sup>&</sup>lt;sup>9</sup> For a discussion of surface water cases, *see*, 61 OAG, 102 (1972), *Middlestadt v. Waupaca Starch and Potato Co.*, 93 Wis. 1, 66 N.W. 713 (1896); *Hazeltine Administrator v. Case*, 46, Wis. 391, 1 N.W. 66 (1879). For a discussion of groundwater cases *see*, *Fortier v. Flambeau Plastics Co.*, supra.

<sup>10</sup> Nosek v. Stryker, supra.

<sup>&</sup>lt;sup>11</sup> State v. Deetz, supra.

<sup>12</sup> Krueger v. Mitchell, 112 Wis. 2d 88, 103, 332 N.W.2d 733 (1983); Sohns v. Jensen, 11 Wis. 2d 449, 460, 105 N.W.2d 818 (1960).

<sup>&</sup>lt;sup>13</sup> Wis. Stat. §30.294.

<sup>&</sup>lt;sup>14</sup> Prahl v. Brosamle, 98 Wis. 2d 130, 146, 295 N.W.2d 768 (Ct. App. 1980).

<sup>&</sup>lt;sup>15</sup> In *Steiger v. Nowakowski*, 67 Wis. 2d 355, 359, 227 N.W.2d 104 (1975); the court concluded that the defendants' actions in digging a ditch near a retaining wall, filling it with water in order to undermine the wall's foundation and causing it to collapse, constituted a trespass. However, in *Hillcrest Golf v. Altoona*, 135 Wis. 2d 431, 442, 400 N.W.2d 493 (Ct. App. 1986), the court found that a trespass claim for collecting and directing water was subsumed in the allegation of nuisance.

<sup>16</sup> Fortier v. Flambeau Plastics Co., 164 Wis. 2d at 676.

<sup>&</sup>lt;sup>17</sup> A recent Wisconsin Court of Appeals case held that a misrepresentation claim can be brought against a seller even where the purchasing agreement contains a clause stating that the buyer is purchasing the property "as is." *Grube v. Daun,* 173 Wis. 2d 30, 496 N.W.2d 106 (Ct. App. 1992). *Grube* involved a leaking underground fuel tank. The Court held that the plaintiff owners of the property could maintain actions for intentional, strict and negligent misrepresentation against both the previous owner and his real estate broker. A key factor in *Grube* was that the previous owner, through his real estate broker, had made affirmative misrepresentations regarding the condition of the property.

<sup>&</sup>lt;sup>18</sup> See, Wis. Stat. ch. 709.

<sup>&</sup>lt;sup>19</sup> Whipp v. Iverson, 43 Wis. 2d 166, 169-70, 168 N.W.2d 201 (1969).

<sup>&</sup>lt;sup>20</sup> Fee v. Heritage Mut. Ins. Co., 17 Wis. 2d 364, 366, 117 N.W.2d 269 (1962); Employer's Mut. Liab. Ins. Co. v. De Bruin, 271 Wis. 412, 414, 73 N.W.2d 479 (1955).

<sup>21</sup> See, e.g., Priewe v. Wisconsin State Land and Improvement Co., 93 Wis. 534, 67 N.W. 618 (1896) damages for diminution of riparian rights by lowering water levels; Mitchell Realty Co. v. City of West Allis, 184 Wis. 352, 199 N.W. 390 (1924) damages for water pollution; Mueller Real Estate & Investment Co. v. Cohen, 158 Wis. 461, 149 N.W. 154 (1914) and SooLine R. Co. v. Office of Comm. of Transp., 170 Wis. 2d 543, 489 N.W.2d 672 (Ct. App. 1992) damages for flooding.

<sup>22</sup> Brown v. Maxey, 124 Wis. 2d 426, 369 N.W.2d 677, reh'g denied, 126 Wis. 2d 40, 373 N.W.2d 672 (1985).

<sup>23</sup> White v. Benkowski, 37 Wis. 2d 285, 290, 155 N.W.2d 74 (1967); Malco v. Midwest Aluminum Sales, 14 Wis. 2d 57, 66, 109 N.W.2d 516 (1961).

<sup>24</sup> Abatement is generally an appropriate remedy for a nuisance. See, *Nosek v. Stryker*, 103 Wis. 2d at 643, obstruction to water; *Costas v. City of Fond du Lac*, 24 Wis. 2d 409, 129 N.W.2d 217 (1964), odors from wastewater treatment plant.

25 Costas, 24 Wis. 2d at 415. Injunctive relief has also been awarded to remedy water pollution, Middlestadt v. Waupaca Starch and Potato Co., supra; to prevent water diversion, Kimberly & Clark Co. v. Hewitt, 75 Wis. 371, 44 N.W. 303 (1890); and to prevent discharges of surface water or flooding Sheldon v. Rockwell, 9 Wis. 166 (1859); Nicolai v. Wilkins, 104 Wis. 580, 80 N.W. 939 (1899).

<sup>26</sup> Wis. Stat. §§227.44-227.46.

<sup>27</sup> See, e.g., Wis. Admin. Code ch. NR 2 for DNR proceedings.

<sup>28</sup> For an excellent overview of DNR contested case hearings *see*, J. Boldt, "Administrative Review of DNR Decisions: A Guide to Hearings Before the Division of Hearings and Appeals," 66 Wis. Lawyer 22 (July 1993).

<sup>29</sup> Wis. Stat. §227.45.

<sup>30</sup> Wis. Stat. §227.46.

31 Wis. Stat. §147.20.

32 Wis. Stat. §227.51(1). See, Metropolitan Greyhound Management Corp. v. Wisconsin Racing Bd., 157 Wis. 2d 678, 460 N.W.2d 802 (Ct. App. 1990); Waste Management v. DNR, 128 Wis. 2d 59, 381 N.W.2d 318 (1986).

<sup>33</sup> Wis. Stat. §227.42. *Milwaukee Metro. Sewerage Dist. v. DNR*, 126 Wis. 2d 63, 375 N.W.2d 648 (1985).

34 Wis. Stat. §227.52.

 $^{35}$  Wis. Stat. §227.53(1), provides that where a rehearing has been requested under Wis. Stat. §227.49, the time for judicial review is stayed pending the decision on rehearing.

36 Wisconsin's Envtl. Decade, Inc. v. Public Serv. Comm'n, 69 Wis. 2d 1, 230 N.W.2d 243 (1975).

37 For example, in *Fox v. DHSS*, 112 Wis. 2d 514, 527, 334 N.W.2d 532 (1983), the court held that the presumed psychological effects on inmates if a prison were built outside of Milwaukee County were "too remote" to confer standing on the Milwaukee County district attorney. Similarly, *Town of Delavan v. City of Delavan*, 160 Wis. 2d 403, 466 N.W.2d 227 (Ct. App. 1991) the court rejected the town's standing because its injuries were hypothetical and speculative.

<sup>38</sup> For instance, the Wisconsin Supreme Court held that one landfill operator could not challenge a DNR decision to grant a solid waste approval to a competitor because the purpose of the solid waste statutes was to protect the environment, not economic interests. *Waste Management of Wisconsin, Inc. v. DNR*, 144 Wis. 2d 499, 424 N.W.2d 685 (1988); *see also, Fox*, 112 Wis. 2d at 527.

<sup>39</sup> State ex rel Town of Delavan v. Circuit Court for Walworth County, 167 Wis. 2d 719, 482 N.W. 899 (1992).

40 Wis. Stat. §227.57. Because of the limited record, some parties may find it beneficial to request a contested case hearing first. By obtaining a contested case hearing, the person can create a more extensive record for judicial review. However, requesting a contested case hearing is not generally considered to be a prerequisite to judicial review. Indeed, filing a petition for a contested case hearing does not suspend the 30-day period under which judicial review must be filed.

41 Wis. Stat. §227.57(6); *Omernick v. DNR*, 100 Wis. 2d 234, 301 N.W.2d 437 (1981).

42 Wisconsin's Environmental Decade, Inc. v. DNR, 85 Wis. 2d 518, 271 N.W.2d 69 (1978).

<sup>43</sup> Wis. Stat. § 227.57(10); *Jicha v. DILHR*, 169 Wis 2d 284, 292-93, 485 NW 2d 256 (1992); *West Bend Educ. Ass'n. v. WERC*, 121 Wis 2d 1, 357 NW 2d 534 (1984).

44 Wis. Stat. §227.58.

 $^{45}$  County planning and zoning authority is set forth in Wis. Stat. §§59.97, 59.971 and 59.99. A city planning and zoning authority is set forth in Wis. Stat. §62.23. The provision for cities also applies to villages under Wis. Stat. §61.35.

The procedures for towns is somewhat more complex. Generally, procedures are limited and must be coordinated with the county. Wis. Stat. §§60.61, 60.62. A town can obtain greater zoning authority by

adopting village powers. Wis. Stat. §§60.10(2)(c), 60.22(3). Even so, there may still be the need for approval of zoning by the county if the county has a zoning ordinance. Wis. Stat. §60.62.

- $^{46}$  For counties, this authority is set forth in Wis. Stat. §59.97(2); for cities, Wis. Stat. §62.23(1).
- <sup>47</sup> For counties, this procedure is set forth in Wis. Stat. §59.97(5); for cities, Wis. Stat. §62.23(7). Official city maps are adopted under the procedures of Wis. Stat. §62.23(6).
- <sup>48</sup> The authority for county Boards of Adjustment are set forth in Wis. Stat. §59.99(7). The authority for Boards of Appeals are set forth in Wis. Stat. §62.23(7)(e)7.
- <sup>49</sup> See, State ex rel. Brookside Poultry Farms, Inc. v. Jefferson County Board of Adjustment, 131 Wis. 2d 101, 388 N.W.2d 593 (1986).
- <sup>50</sup> For counties, this authority is found in Wis. Stat. §59.99(10); for cities and villages, Wis. Stat. §62.23(7)(e)10.
- <sup>51</sup> Klinger v. Oneida County, 149 Wis. 2d 838, 440 N.W.2d 348 (1989); Synder v. Waukesha County Zoning Bd. of Adjustment, 74 Wis. 2d 468, 247 N.W.2d 98 (1976).
- <sup>52</sup> Nodell Inv. Corp. v. City of Glendale, 78 Wis. 2d 416, 254 N.W.2d 310 (1977).
- <sup>53</sup> *Town of Hudson v. Hudson Town Board of Adjustment,* 158 Wis. 2d 263, 461 N.W.2d 827 (Ct. App. 1990).
- <sup>54</sup> Wis. Stat. § 68.03
- <sup>55</sup> Wis. Stat. § 68.02
- <sup>56</sup> Wis. Stat. § 68.13
- <sup>57</sup> 33 USC § 1365.
- <sup>58</sup> *Id. See Village of Oconomowoc Lake v. Dayton Hudson Corp.,* 24 F. 3d 962 (7th Cir 1994) involving a citizen suit under the Clean Water Act and Clean Air Act.
- <sup>59</sup> Wis. Stat. §144.975.
- 60 Wis. Stat. §23.50.

<sup>61</sup> Wis. Stat. §§23.50-23.85.

<sup>62</sup> Wis. Stat. §29.29(3).

<sup>63</sup> Wis. Stat. §147.23.

# Index of Key Words

Accretion 12, 15 Adverse impacts 125, 130, 133 Agricultural wetlands 122 Agriculture 45, 61, 122 Alteration of waterway 59, 172 Anti-degradation analysis 95 Aquatic vegetation 64, 172 Area-wide waste treatment management planning 101 Artificial lake 2, 14 Artificial stream 1, 2, 3, 4, 14 Artificial watercourse 1 Artificial waterway 60 Avulsion 15 Bank 1, 4, 34, 38–40 Beach development 38, 40, 172 Beaver dam 87 Bed 1, 2, 3, 11, 13–16, 27, 35, 40, 56–60, 76, 87, 173 Best management practices (BMPs) 100 Biomonitoring techniques 95 Board of Adjustment 38, 145 Board of Appeals 144 Boat shelter 38, 40, 172 Boathouse 36, 38, 40, 41, 42 Boating 10, 12, 24, 50, 51, 62, 63, 129, 144, 172 Boat landings 58, 172 Boundary Area Commission 27 Bridge 3, 51, 58, 130, 172 Building setbacks 36 Bulkhead line 5, 53, 172 Burden of proof 143 Canal 1, 2, 14, 60, 62, 172 Categorical limits 95 Ceded territories 27, 28 Change the course of or straighten a navigable stream 59 Channel 60, 72, 93, 94, 124, 172

Cities 23, 24, 35, 42, 61, 98, 101, 129, 130, 131, 144 Civil forfeitures 147 Clean Water Act 23, 52, 93, 99, 100, 101, 124, 126, 127, 146 Commerce clause 25 Commercial fishing 63, 172 Commercial navigation 3, 4, 9 Common enemy 85, 86 Community water supply system 111, 172 Compensatory damages 141 Contested case hearing 126, 141-146 Contracts for removal 59 Conventional pollutants 94 Converted wetland 128 Counties 24, 35, 36, 37, 42, 63, 88, 98, 101, 129, 131 Cranberry bog 61, 72, 74, 87 Cranberry dams 72, 73, 172 Creek 1 Culvert 5,58 Cutting restrictions 36 Dam on a navigable stream 73, 78 Dam removal 77, 172 Dams across non-navigable streams 73 De minimis 134 Declaration of title action 139 Dedication of public access Deference 144 Department of Agriculture, Trade and Consumer Protection (DATCP) 23, 84, 88, 99, 102, 159 Department of Health and Social Services (DHSS) 158 Department of Natural Resources (DNR) iv, 1, 4, 11, 14, 15, 23 Department of Transportation (DÖT) 58, 86, 100 Design management zone (DMZ) 114 Diffused surface water 1, 2, 3, 4, 10, 23, 84, 94 Discharge monitoring report (DMR)

Discharges of dredge and fill material Flood fringe 43, 45 52, 172 Flood insurance 34, 42 Discharges to surface water 26, Flood protection elevation 45 93, 102 Floodplain 26, 34, 35, 42–45, 50, 58, 129, 140, 141, Ditch 1, 2, 13, 14, 25, 34, 36, 52, 59, 60, 72, 74, 87, 88, 89, 93, 94, 99, 124, 130, 172 144, 166 Floodplain zoning 34, 42, 43, Diversion of water 61 50, 58, 166, 167 Drainage board 84, 86, 88, 89 Floodproofing 45 Drainage district 2, 13, 25, Floodway 43, 44, 88 59, 72, 74, 88, 172 Flowage 2, 13, 35, 50, 72, Drainage ditch 13, 25, 59, 72, 74–77, 129 74, 88, 172 Flowage easement 75 Draining 1, 52, 87, 128, 130 Flowage rights 74–76 Dredging 2, 5, 36, 50, 58, 59, 84, 130, 172 Ford 39, 51, 57, 173 Easement 12, 13, 39, 53, 75, Forfeiture 146, 147 139, 172 General permit 39, 40, 58, 124-126 Eminent domain 23, 25 General welfare clause 25 Endangered aquatic species 63 Glacial pothole lake 5 Enforcement proceeding 131, 139, 146 Grading on banks 39, 173 Enforcement standards Great Lakes Basin Compact 26 112, 113, 115 Great Lakes Commission 26 Enlargement 34, 39, 59, 172 Great Lakes Protection Fund 26 **Environmental Protection** Great Lakes Water Quality Agency (EPA) 23, 26, 161 Agreement 25 Erosion control 23, 38, 40, 100, Groundwater 1, 2, 3, 10, 22, 23, 85, 93, 94, 104, 109, 102, 173 Exceptional resource waters 95 110, 111, 112, 113, 114, 115, 116, 123, 130, 140, 166, 169, 173 Existing use 37 FERC licenses 75 Groundwater contamination Filling of wetlands 122, 126 110, 114, 115, 116 Financial responsibility 73 Groundwater standard 23, Fines 147 112-114, 116, 173 Fish and aquatic life 50, 63, 95 Groundwater withdrawal 85, 110, 111 Fish and aquatic life waters 95 Hazardous waste 44 Fish and bird habitat structure Herbicide 64 56, 172 Fish and game habitat 40, 60 High capacity well 110, 111, 172 Fish hatcheries 63, 64, 172 High water mark 4, 5, 50 Fish refuge 63, 172 Home Rule Amendment 23,. 24 Individual permit 39, 40, 57, 58, 93, 96, 124, 125, 126 Fishery resource 1, 59, 63 Fishing 10, 27, 63, 129, 172 Injunctive relief 141, 147 Fishing raft 51, 57, 173 Irrigation 61, 87, 173 Floating bog 3 Isolated wetland 52, 123, 126 Flood flow capacity 54, 57, Judicial review 88, 126, 141, 58, 59 143,–145

Lagoon 36, 60, 113 Ordinary low water mark 5 Lake 1-5, 10-16, 24-28, 34-36, Outstanding resource waters 95 39–40, 43, 46, 47, 56, 59–64, 72, 129, 167 Pier 12, 13, 36, 51, 53, 54, 56, 132, 144 Lake bed 2, 4, 10, 11, 13, 14, 15, 16, 28, 35, Pierhead line 53, 144, 173 40, 76, 173 Pilings 51, 56, 172 Lake levels 72, 78, 172 Planning and zoning committee 144 Land division 37 Planning commission 101, 144 Lawsuits 139 Point of standards application 114, 115 Line of navigation 54, 55 Littoral right 20 Point source 93, 94, 96, 99, 101 Police power 22, 23 Local zoning authority 144, 145 Lower St. Croix Management Pollutant 1, 84, 93–97, 99, 101, 102, 122, 133, 146 Commission 27 Pond 2, 4, 11, 14, 35, 44, Meander line 5 60, 72, 78, 124, 129, 143 Mill dams 74 POTW 98, 99 Minimum lot sizes 36 Power dams 72 Minnesota-Wisconsin Practicable alternative 125, 133 Boundary Area Compact 27 Prescription 75 Misrepresentation action 140 Pretreatment standard 78 Mitigation 125, 133 Preventive action limits Modified natural stream 13 (PALs) 113 Modified or "raised" lake 14 Private drain 84, 86, 173 Municipal water utilities 25 Public access 10, 11, 37, 60, National Flood Insurance 76, 173 Program 34, 42 Public health concern 112–113 National Food Security Public hearing 40, 56–58, 73, 77, 89, 96, 124, 129, 130, 141, 142, 144 Act 127 Nationwide permits 125–127 Native American authority 27 Public Inland Lake Protection Natural lake 1, 14, 15, 76 and Rehabilitation District 50, 77 Natural stream 1–4, 11, 13, 14, 50 Public interest test 39, 132 Natural watercourse 1, 86 Public trust doctrine 9, 10, 12, 22 Navigability 3, 4, 13, 25, 74, 89 Public water supply system 111–112 Navigable water 2, 3, 9–13, 15, 23, 24, Public welfare concern 34, 38, 40, 41 Publicly owned treatment work 98 Nonpoint pollution 99, 101, 102 Punitive damages 141 Nonconforming use 37, 41, 45 Reasonable use 11, 12, 61, 85, 102, 103, 110, 140 Nonwater-dependent 125 Nuisance 64, 140-141 Recreational enjoyment 10 Obstruction 11, 44, 52, 53, Recreational navigation 9 58, 86, 89, 140, 173 Regional flood 43–44 Off-reservation rights 27 Regional flood elevation 45 Ordinary high water mark Regional permits 125 (OHWM) 4, 5, 11, 14, 15, 34–39, 41, 55, 60, 129 Reliction 15, 16, 139

Rezoning 130-131 Town sanitary district 25, 51, 84 Riparian 5, 10–16, 28, 39, 40, 41, 53–62, 76, 85, 102, 103, 139, 140 Toxic pollutants 94 Transfer or assignment 73 Treaty of 1837 27 Riparian easement 12, 173 Treaty of 1842 27 Riparian owner 10–14, 16, 39, 40, 56–58, 60, 61, 102 Trespass action 140 Tulloch rule 134 Riparian rights 11-14, 39, Upper Mississippi River 53, 55, 85, 139, 140 Basin Association 27 Riparian's zone 56 Usufructuary rights 27, 28 Riprap 38-40, 173 Villages 24, 35, 46, 62 Rivers and Harbors Act Wastewater and wastewater of 1899 52 sludge 44 Safe Drinking Water Act Wastewater treatment of 1974 110, 112 plant approval 98 Sanitary district 25, 51, 84, 101 Water classification 1 Sanitary regulation 37 Water dependent 132, 133 Scenic beauty 10, 39 Water drainage 23, 50, 84 Section 404 52, 124, 126–128 Water level 4, 61, 62, 78, 174 Sewage district 25 Water quality based limits 95 Sewerage commission 98, 110 Water quality certification 124, 126, 127, 132 Sewerage systems 98–99 Shoreland 3, 5, 10, 11, 12, 24, 29, 34, 36–38, 42, 50, 122, 123, 128–131, 144, 169, 173 Water quality standards 95, 126, 132 Water ski jumps 51, 57, 174 Watercourse 1, 2, 11, 86, 87 Waters of the United States Shoreland zoning 5, 24, 35, 52, 75, 94, 123-125, 128 36, 38, 42, 168, 173 Watershed test 20 Shoreland/wetland zoning 123, 128, 130, 131, 173 Well driller 111 Six-citizen complaint 146 Wells 38, 110-113, 115, 141, 169, 174, Solid pier 67 Wetland 2, 122–132, 174 Special purpose district 24, 25, 50 Wetland conservancy 129 Spill statute 116 Wetland definition 123 Standing requirements 143 Wetland functional values 133 Stepped enforcement process 147 Wetland policy 131 Stormwater discharge 99, 100, 174 Wetlands delineation manual 123 Subdivision platting 174 Wharf 13, 51, 53, 54, 174 Substantial evidence 143 Whole effluent toxicity 95 Surface water withdrawal 50, 60, 174 Wis. Stat. ch. 30 24, 36, 38, 51, 52, 62, 72, 132, 140 Swampbuster Act 127 Wisconsin Wetland Inventory Swimming 10, 12, 57, 129 123-129 Swimming raft 51, 57, 172 WPDES 94–98, 100, 102 Taking 22 Writ of certiorari 38, 88, 145 Tort action 139, 141 Town 24

# Agency

# **DNR ORGANIZATIONAL CHART**

STATE OF WISCONSIN NATURAL RESOURCES DEPARTMENT OF

**NATURAL RESOURCES BOARD** 

and Analysis Office of Planning

BUREAU OF MANAGEMENT & BUDGET **BUREAU OF FINANCE** 

> OFFICE OF THE SECRETARY **DEPUTY SECRETARY** SECRETARY

**EXECUTIVE ASSISTANT** 

**Programs** Intergovernmental Office of

BUREAU OF COMMUNITY ASSISTANCE MANAGEMENT

**Bureau of Legal Services** 

**ENVIRONMENTAL QUALITY DIVISION FOR** 

Division Administrator

Water Resources Management Wastewater Management Air Management Solid & Hazardous Waste Mgmt.

Office of Technical Services
Office of Wastewater Operation Water Supply

and Maintenance

**DIVISION OF ENFORCEMENT** 

Bureaus: Division Administrator

Water Regulation & Zoning Environmental Analysis & Review Law Enforcement

Office of Environmental Enforcement

**DIVISION OF RESOURCE** MANAGEMENT

Division Administrator

Bureaus: Fisheries Management **Endangered Resources** 

Property Management Parks and Recreation Forestry

Wildlife Management Research

> SERVICES DIVISION OF MANAGEMENT

Bureaus: **Division Administrator** 

Information and Education Information Management Personnel and Human Resources Program Services

DISTRICT OFFICES

SOUTHERN

SOUTHEAST

LAKE MICHIGAN

WESTERN

CENTRAL

**NORTH CENTRAL** 

NORTHWEST

#### WISCONSIN DEPARTMENT OF NATURAL RESOURCES

#### State of Wisconsin Department of Natural Resources

101 South Webster StreetP.O. Box 7921Madison, WI 53707608/266-2621

#### **Northwest District Headquarters**

Hwy 70 W, PO Box 309 Spooner, WI 54801 715/635-2101

#### **North Central District Headquarters**

107 Sutliff Ave PO Box 818 Rhinelander, WI 54501 715/362-7616

#### Lake Michigan District Headquarters

1125 N Military Ave, PO Box 10448 Green Bay, WI 54307 414/492-5800

#### **Western District Headquarters**

1300 W Clairemont Ave, PO Box 4001 Eau Claire, WI 54702 715/839-3700

#### **Southern District Headquarters**

3911 Fish Hatchery Rd Fitchburg, WI 53711 608/275-3266

#### **Southeast District Headquarters**

2300 N Dr M L King Jr Dr, Box 12436 Milwaukee, WI 53212 414/263-8500

# WISCONSIN DEPARTMENT OF AGRICULTURE, TRADE AND CONSUMER PROTECTION

# State of Wisconsin Department of Agriculture, Trade and Consumer Protection

2811 Agriculture Dr.

Madison, WI

Public Information (608)224-5000

Farm Crisis: (800) 942-2472

# WISCONSIN DEPARTMENT OF INDUSTRY, LABOR AND HUMAN RELATIONS

# Wisconsin Department of Industry, Labor and Human Relations

201 E. Washington Avenue Madison, WI (608) 267-4400

# U.S. ARMY CORPS OF ENGINEERS Offices for Wisconsin

#### St. Paul District

1421 U.S. Post Office Building St. Paul, MN 55101-1479 (612) 220-0369

#### Lake Superior Area Office

Canal Park Duluth, MN 55802 (218) 722-6424

#### **Fox River Project Office**

1008 Augustine St. Kaukauna, WI 54130 (414) 766-3531

#### **Green Bay Field Office**

211 N. Broadway Green Bay, WI 54303-7001 414/448-2824

#### Waukesha Field Office

P.O. Box 946 Waukesha, WI 53187-0947 414/547-6986

# U.S. ENVIRONMENTAL PROTECTION AGENCY Offices for Wisconsin

#### **REGION 5**

Environmental Protection Agency 230 South Dearborn Street Chicago, IL 60604 312/353-2000

# U.S. FISH AND WILDLIFE SERVICE Offices for Wisconsin

#### **Genoa National Fish Hatchery**

Route #1 Genoa, WI 54632 608/689-2605

#### Iron River National Fish Hatchery

HCR, Box 44 Iron River, WI 54847 715/372-8510

#### **Fisheries Assistance Office**

2800 Lake Shore Drive East Ashland, WI 54801 715/682-6185

#### **Fish Disease Control Center**

Box 1595 La Crosse, WI 54601 608/783-6451

#### **Ecological Services Field Office**

1015 Challenger Court Green Bay, WI 54311 414/433-3803

#### National Fish Research Center-Great Lakes

1451 Green Road Ann Arbor, MI 48105 313/994-3331

#### **Northcentral Research Group**

P.O. Box 818 La Crosse, WI 54602 608/783-6451

#### Wisconsin Coop. Fishery Research Unit

Univ. Wisconsin–Stevens Point Stevens Point, WI 54481 715/346-2178

#### **Sea Lamprey Control**

Bishop Henry Whipple Fed. Building 1 Federal Drive Fort Snelling, MN 55111-4056 612/725-3447

#### **Environmental Management Technical Center**

575 Lester Dr. Onalaska, WI 54650 608/783-7550

#### **Migratory Birds Field Office**

425 State St., Box 2484 La Crosse, WI 54601 608/784-5540

#### Wildlife Health Center

6006 Schroeder Road Madison, WI 53711 608/264-5411

#### Wildlife Assistance Office

658 South Gammon Rd., Suite 201 Madison, WI 53719 608/264-5469

#### Wisconsin Cooperative Wildlife Unit

226 Russell Lab. Madison, WI 53706 608/263-6882

#### Northern Prairie Wildlife Research Ctr.

Box 2226 La Crosse, WI 54601 608/783-6451

#### **NATIONAL WILDLIFE REFUGES**

#### **Horicon National Wildlife Refuge**

42279 Headquarters Rd. Mayville, WI 53050 414/387-2658

#### Necedah National Wildlife Refuge

Star Route West, Box 386 Necedah, WI 54646 608/565-2551

#### Trempealeau National Wildlife Refuge

Route 1 Trempealeau, WI 54661 608/539-2311

#### Upper Mississippi Refuge

Box 415 La Crosse, WI 54601 608/784-3910

## **Wisconsin County Extension Offices**

			<u> </u>
COUNTY	PHONE	COUNTY	PHONE
Ashland	715/682-7017	Marinette	715/732-7510
Bayfield	715/373-6104	Menominee	715/799-4654
Brown	414/391-4610	Milwaukee	414/475-2865
Burnett	715/349-2151	Monroe	608/269-8722
Calumet	414/849-1450	Oconto	414/834-6845
Chippewa	715/726-7950	Oneida	715/369-6160
Columbia	608/742-2191	Outagamie	414/832-5119
Dane	608/266-4509	Ozaukee	414/238-8289
Dodge	414/386-3790	Pierce	715/273-3531
Door	414/746-2260	Portage	715/346-1486
Douglas	715/394-0363	Racine	414/886-8480
Dunn	715/232-1636	Richland	608/647-6148
Florence	715/528-4480	Rock	608/757-5695
Fond du Lac	414/929-3173	Rusk	715/532-2151
Forest	715/478-2212	St. Croix	715/684-3301
Grant	608/723-2125	Sauk	608/355-3250
Green Lake	414/294-4032	Sawyer	715/634-4839
Iron	715/561-2695	Shawano	715/526-6136
Jackson	715/284-0227	Sheboygan	414-459-3141
Jefferson	414/674-7295	Taylor	715/748-3327
Juneau	608/847-9329	Trempealeau	715/538-2311
Kenosha	414/653-6793	Vilas	715/479-3648
Kewaunee	414/388-4410	Walworth	414/741-3190
LaCrosse	608/785-9593	Washburn	715/635-3192
Lafayette	608/776-4820	Washington	414/335-4480
Langlade	715/627-6236	Waukesha	414/548-7773
Lincoln	715/536-0304	Waupaca	715/258-6230
Manitowoc	414/683-4167	Winnebago	414/424-0050
Marathon	715/847-5256	Wood	715/421-8440

#### **APPENDIX B**

# Selected DNR and Extension Publications on Water Rights and Regulations

#### Categories

Aquatic plant management

Dams

Floodplain zoning

Lake protection and management

Piers and boating

Public and private rights

Shoreland and wetland zoning

Shoreland management

Groundwater, wells and water supply

#### **Aquatic Plant Management**

Purple Loosestrife—WDNR-PUBL-PM-005 90

Guide to Wisconsin Aquatic Plants—WDNR-PUBL-WR-173 92

Non-Mechanical Methods of Aquatic Plant Harvesting—WDNR WR-204 88

Machine Harvesting of Aquatic Plants—WDNR WR-201 88

What to do with Harvested Aquatic Plants —WDNR WR-203 88

Controlling Waterweeds—UWEX Environmental Resources Unit, 1812 University Ave., Madison, WI 53706

Aquatic Plant Screens —WDNR WR-202 88

#### **Dams**

Dam Safety: Know the Potential Hazard—Federal Emergency Management Agency, L152

Buying or Selling Property with a Dam —WDNR WZ010 89

#### Floodplain Zoning

Floods Affect Your Property —WDNR 14-3500(84)

Guide to Flood Insurance Rate Maps—Federal Emergency Management Agency, FIA-14

Model Floodplain Zoning Ordinance—WDNR Water Regulations & Zoning (Rev. 1991)

Floodplain/Shoreland Management: A Guide for Local Zoning Officials—WDNR WZ-210 Rev. 88

#### **Lake Protection and Management**

The Lake in Your Community —UWEX G3216

Suggestions for Prospective Buyers of Waterfront Property in Rural Wisconsin —WDNR

Wisconsin Lakes—WDNR PUBL-FM-800 91

Get in Tune... To Your Lake! —WDNR PUBL-WR-261 90

Can Acid Rain Damage Lakes in Wisconsin?—UWEX G3305-6

*Understanding Lake Data—UWEX G3582* 

A Guide to Wisconsin's Lake Management Law—College of Natural Resources, University of Wisconsin–Stevens Point, Stevens Point, WI (8th ed. 1990).

Country Acres—A Guide to Buying and Managing Rural Property—UWEX G3309

Life on the Edge—Owning Waterfront Property—UWEX (March 1994)

#### Piers and Boating

Pier Planner—WDNR WZ-017 93

Guidelines for Marinas and Similar Mooring Facilities—WDNR 4/93

Guidelines: Ordinance Writing and Buoy Placement for Wisconsin Waters—WDNR

Wisconsin Boating Regulations—WDNR LE-301 92

Boating in the 1990s and Beyond: Charting a New Course—WDNR LE-303

Guidelines for Writing Boating and Buoy Placement Ordinances—WDNR LE-317-92

#### **Public and Private Rights**

Trespass Law in Wisconsin: An Overview—UWEX G3409

Wisconsin's Recreational Use Statute—UWEX G3326

Protecting Your Land: A Guide for Wisconsin Private Landowners—WDNR ER-058 92

Public or Private? I-Navigability—WDNR WZ-003 91

Public or Private? II-The Ordinary High Water Mark—WDNR WZ-004 91

#### Shoreland and Wetland Zoning

Shoreland Zoning...What the Landowner Needs to Know—WDNR WZ-009(88)

Protecting Wetlands Through Local Zoning—WDNR WZ-001(89)

Model Floodplain and Shoreland-Wetland Zoning Ordinance for Cities and Villages—WDNR

Building Near Wetlands...the Dry Facts—WDNR WZ-WX021 91/JG WZ41 91.

A Guide to Protecting Wisconsin Wetlands—UWEX G3059

Wisconsin Wetland Inventory Classification Guide—WDNR WZ-WZ023

A User's Guide to the Wisconsin Wetland Inventory-WDNR JG-WZ71 91

Wetland Functional Values—WDNR -WZ-026 93

Water Quality Standards for Wisconsin's Wetlands—WDNR WZ-025 92

#### **Shoreland Management**

Saving Your Shoreline—WDNR PUBL-WZ005 86

Protecting Shoreland/Wetlands in Urban Areas-WDNR PUBL-WZ001 85

Sand Blanket Information Requirements—WDNR 3491H

Shoreline Retaining Wall Facts and Considerations—WDNR

Shoreline Landscape Plants—UWEX–UWSP 90

#### Groundwater, Wells and Water Supply

Maintaining Your Home Well Water System—UWEX G3399

Your Personal Water Supply—DNR WS-021

Well Abandonment—DNR

Improving Your Drinking Water Quality—UWEX G3378

You and Your Well— DNR WS-002

Bacteriological Contamination of Drinking Water—DNR WS-003 92REV

Lead in Drinking Water—DNR WS-015 92REV

Choosing a Water Treatment Device—UWEX G3558-5

Drinking Water Contamination: Understanding the Risks—UWEX G3339

Evaluating the Condition of Your Private Water Supply–UWEX G3558-2

Interpreting Drinking Water Test Results—UWEX G3558-4

Keeping Your Home Water Supply Safe—UWEX G3558-1

How Drinking Water Standards are Established—UWEX G3338

A Guide to Groundwater Quality Planning and Management for Local Governments—WGNHS Special Report 9

Groundwater Protection through Local Land Use Controls—WGNHS Special Report 11

Wellhead Protection Program Place for Public Water Supplies—DNR August 1993

#### **APPENDIX C**

## **Bibliography**

Bogue, H., "Exploring Wisconsin's Waterways," Wisconsin Blue Book 1989-1990, pp. 101-279

Cutler, R., "Boating Regulations: State as Trustee of Navigable Waters," 1965 Wis. L. Rev. 311

Davis, P., "Theories of Water Pollution Litigation," 1971 Wis. L. Rev. 738

Dolson, Wm., "Diffused Surface Water and Riparian Rights: Legal Doctrines in Conflict," 1966 Wis. L. Rev. 58

Dresen, M., Korth, R., *Life on the Edge . . . Owning Waterfront Property*, UW–Extension, March 1994.

Ellis, H., Beuschler, J., Howard, C., DeBraal, J., Water-Use Law and Administration in Wisconsin, Department of Law, University of Wisconsin Extension (1970)

Harnsberger, R., "Prescriptive Water Rights in Wisconsin," 1961 Wis. L. Rev. 47

Kannenberg, A., Wisconsin Law of Waters, 1946 Wis. L. Rev. 345 (1946)

Kusler, J. "Carrying Capacity Controls for Recreation Water Uses," 1973 Wis. L. Rev. 1

Laurent, F. W., The Growth of Water-Resources Law Under the American Federal System, University of Wisconsin Water Resources Center, June 1980

Quick, J., "The Public Trust Doctrine In Wisconsin," 1 Wis. Envtl L.J. 105 (1994)

Sherrar, R., A Basic Guide to Water Rights in Wisconsin, Wisconsin Department of Natural Resources, Pub. 1302-71 (1971)

Southeastern Wisconsin Regional Planning Commission, Water Law in Southeastern Wisconsin, Technical Report 2 (1977)

Waite, G., "Beneficial Use of Water in a Riparian Jurisdiction," 1969 Wis. L. Rev. 864

Waite, G., Wisconsin Water Diversion Law: A Study of Administrative Law, 1959 Wis. L. Rev. 279

Whipple, C., "Zoning Variable or Amendments Notice to Department of Natural Resources Under Shoreland Zoning and Navigable Water Protection Acts," 57 Marquette L. Rev. 25 (1973)

Wirth, H. E., "Wisconsin's Groundwater Law and Regulation, A History: 1848-1985," Water Resources Center, University of Wisconsin Madison, 1986

Yanggen, D. and Amrhein, L., "Groundwater Quality Regulation: Existing Governmental Authority and Recommended Roles," 14 Col. J. Envt'l Law 1 (1989)

## Table of Wisconsin Regulatory Authority by Activity

ACTIVITY	STATE STATUTE	STATE REGULATION	
Alteration of waterway	30.19(1)(a), (b)		
Aquatic vegetation control	144.025(2)(i); 30.125	NR 107	
Beach development	30.12(3)(a)1.		
Beaver dam removal	88.90(3), 30.20		
Boat shelters	30.12(3)(c)	NR 326	
Boat houses	30.121(4)	NR 325 NR 5	
Boating	30.77, et seq.		
Boat landings	30.12(3)(a)5.		
Bridges	30.123, 84.01(23), 30.12(4)	NR 320	
Bulkhead line	30.11		
Channels, ditches and canals:	30.19(1)(a), (b)		
Commercial fishing	29.33	NR 25	
Community water supply systems	ch. 162	NR 811	
Cranberry dams	94.26-94.27		
Dam removal	31.185, 31.21	NR 335	
Dams—navigable streams	31.01	NR 333	
Dams—non-navigable streams	31.31		
Discharges of dredge and fill material	30.12		
Discharges of pollutants to waters	ch. 147	NR 200-299	
Diversions and withdrawal of surface	30.18(2), 144.026	NR 142	
Drainage ditch	ch. 88	ATCP 48	
Dredging and removal of materials	30.20	NR 346	
Dry fire hydrant	30.12(3)(a)7.		
Erosion control	30.12(3)(a)3.		
Fish and bird habitat structures	30.12(3)(a)2., 30.12(3)(a)2m.		
Fish hatcheries	29.52		
Fish refuges	29.915, 29.51		
Fishing	29.14-29.134	NR 20-23	

Fishing rafts	30.126	NR 324	
Flood plain zoning	87.30	NR 116	
Flowages	31.05		
Fords	30.12(3)	NR 322.06	
Grading on banks	30.19(1)(c)	NR 340.02	
Groundwater standards	ch. 160	NR 140	
High capacity well	144.025(2)(e)	NR 112.26	
Irrigation	30.18(2)(a)		
Lake bed grant	13.097		
Lake levels	30.18(8), 31.02(1)		
Obstructions	88.90(3), 30.12	ATCP 48	
Piers and wharfs	30.12(2), 30.13, 30.131	NR 326	
Pierhead lines	30.13(3)		
Pilings	30.12(3)(a)8.		
Private drains	30.19, 88.94, 88.92		
Public access	236.16(3)		
Riparian easements	30.133		
Riprap	30.12(3)(a)3.	NR 322.05	
Shoreland/wetland zoning	59.971, 61.351, 62.231,	NR 115, NR 117	
Stormwater discharges	ch. 147	NR 216	
Stream channelization	30.195		
Subdivision platting-water access	236.16(3)		
Surface water standards	144.025	NR 105, NR 106	
Surface water withdrawal	30.18		
Swimming rafts	30.13(1m)		
Water ski jumps	30.12(2)		
Water levels	30.18(2)(1a)		
Waterways connections	30.19(1)(a), (b)		
Well compensation	144.027	NR 123	
Wells	ch. 162	NR 112, NR 145,NR 146	
Wetlands		NR 103	

#### **Index of Cases**

Abdella v. Smith, 34 Wis. 2d 393, 149 N.W.2d 537 (1967) 149 Allen v. Weber, 80 Wis. 531, 50 N.W. 514 (1891) 20 Angelo v. Railroad Commission, 194 Wis. 543, 217 N.W. 570 (1928) 68 Attorney General ex rel. Becker v. Bay Boom Wild Rice & Fur Farm, 172 Wis. 363, 178 N.W. 569 (1920) Baker v. Voss, 217 Wis. 415, 259 N.W. 413 (1935) Baldwin v. Anderson, 40 Wis. 2d 33, 161 N.W.2d 553 (1968) 21 Borchsenius v. Chicago, St. Paul, Minneapolis and Omaha Rail Co., 96 Wis. 448, 71 N.W. 884 (1897) Borsellino v. Kole, 168 Wis. 2d 611, 484 N.W.2d 564 (Ct. App. 1992) 67 Brothertown Realty Corp. v. Reedal, 200 Wis. 465, 227 N.W. 390 (1929) Brown v. Maxey, 124 Wis. 2d 426, 369 N.W.2d 677, reh'g denied, 126 Wis. 2d 40, 373 N.W.2d 672 (1985) Burkman v. New Lisbon, 246 Wis. 547, 18 N.W.2d 4 (1945) 81 Cassidy v. Dep't of Natural Resources, 132 Wis. 2d 153, 390 N.W.2d 81 (Ct. App. 1986) 19, 20, 47, 67 Charnley v. Shawano Water Power & River Improvement Co., 109 Wis. 563, 85 N.W. 507 (1901) Chicago & N.W. Ry. v. La Follette, 43 Wis. 2d 631, 169 N.W.2d 441 (1969) 29 City of Baraboo v. Railroad Comm., 195 Wis. 523, 218 N.W. 819 (1928) City of Madison v. Tolzmann, 7 Wis. 2d 570, 97 N.W.2d 513 (1959) 30 City of Mequon v. Lake Estates Co., 52 Wis. 2d 765, 190 N.W.2d 912 (1971) 30 City of Milwaukee v. State, 193 Wis. 423, 214 N.W. 820 (1927) 17 City of New Lisbon v. Harebo, 224 Wis. 66,

271 N.W. 659 (1937)

Claflin v. Dep't of Natural Resources, 58 Wis. 2d 182, 206 N.W.2d 392 (1973) 4, 7, 48

Coldwell v. Sanderson, 69 Wis. 52, 28 N.W. 232 (1887) 18

Colson v. Salzman, 272 Wis. 397, 75 N.W.2d 421 (1956) 19

Comm'n of Board of Public Land v. Thiel, 82 Wis. 2d 276, 262 N.W.2d 522 (1978) 8

Costas v. City of Fond du Lac, 24 Wis. 2d 409, 129 N.W.2d 217 (1964) 151

Cranberry Creek Drainage District v. Elm Lake Cranberry Co., 170 Wis. 362, 174 N.W. 554 (1919) 80, 87, 91

Crest Chevrolet v. Willemsen, 129 Wis. 2d 129, 384 N.W.2d 692 (1986) 85, 90

Daly v. National Resources Board, 60 Wis. 2d 208, 208 N.W.2d 839 (1973) 79

Dane County v. HSS Department, 79 Wis. 2d 323, 255 N.W.2d 539 (1977) 30

Dargert v. Dietrich, 171 Wis. 584, 177 N.W. 861 (1920) 91

*de Nava v. DNR*, 140 Wis. 2d 213, 409 N.W. 2d 151 (Ct. App. 1987) 47

*DeGayner & Co., Inc. v. DNR, 70 Wis. 2d 936, 236 N.W.2d 217 (1975) 7* 

DeSimone v. Kramer, 77 Wis. 2d 188, 252 N.W.2d 653 (1977) 21, 149

*Diana Shooting Club v. Husting,* 156 Wis. 261, 145 N.W. 816 (1914) 18

Doemel v. Jantz, 180 Wis. 225, 193 N.W.2d 393 (1923) 11, 18

Eklund v. Koenig & Associates, Inc., 153 Wis. 2d 374, 451 N.W.2d 150 (Ct. App. 1989) 149

*Employer's Mut. Liab. Ins. Co. v. De Bruin, 271 Wis. 412, 73 N.W.2d 479 (1955)* 150

Fee v. Heritage Mut. Ins. Co., 17 Wis. 2d 364, 117 N.W.2d 269 (1962) 150

Flambeau River L. Co. v. Railroad Comm., 204 Wis. 524, 236 N.W. 671 (1931) 29

Fortier v. Flambeau Plastics Co., 164 Wis. 2d 639, 476 N.W.2d 593 (Ct. App. 1991) 149, 150

Fox v. DHSS, 112 Wis. 2d 514, 334 N.W.2d 532 (1983) 152

Getka v. Lader, 71 Wis. 2d 237, 238 N.W.2d 87 (1976) 7

Gibbons v. Ogden, 9 Wheat 1 (1824) 31

Gilman v. City of Philadelphia, 70 U.S. 713 (1865) 31

Godfrey Co. v. Lopardo, 164 Wis. 2d 352, 474 N.W.2d 786 (Ct. App. 1991) 67

Grube v. Daun, 173 Wis. 2d 30, 496 N.W.2d 106 (Ct. App. 1992) 150

Haase v. Kingston Coop Creamery Ass'n, 212 Wis. 585, 250 N.W. 444 (1933) 19, 20, 81, 82

Haug v. Wallace Lake Sanitary District, 130 Wis. 2d 347, 387 N.W.2d 133 (Ct. App. 1986) 30

Hazeltine v. Case, 46 Wis. 391, 1 N.W. 66 (1879) 198, 149

Heise v. Village of Pewaukee, 92 Wis. 2d 333, 285 N.W.2d 859 (1979) 21

Henry v. C.B. & Q.R. Co., 204 Wis. 182, 235 N.W. 394 (1931) 91

Hermansen v. City of Lake Geneva, 272 Wis. 293, 75 N.W.2d 439 (1956) 18

Hillcrest Golf v. Altoona, 135 Wis. 2d 431, 442, 400 N.W.2d 993 (Ct. App. 1986) 150

Hixon v. Public Service Comm., 32 Wis. 2d 608, 146 N.W.2d 577 (1966) 47

Hoffman Homes, Inc. v. Administrator, USEPA, 999 F.2d 256 (7th Cir. 1993) 31, 66, 134

Houslet v. Natural Resources Department, 110 Wis. 2d 280, 329 N.W.2d 219 (Ct. App. 1982) 7

Hoyt v. City of Hudson, 27 Wis. 656 (1871)

Huber v. Merkel, 117 Wis. 355, 94 N.W. 354 (1903) 7, 118

Hunter v. McDonald, 78 Wis. 2d 344, 254 N.W.2d 282 (1975) 19

Illinois Steel Co. v. Bilot, 109 Wis. 418, 84 N.W. 855 (1901) 6

*In re Horicon Drainage District,* 136 Wis. 227, 116 N.W. 12 (1908) 82

*Jansky v. City of Two Rivers*, 227 Wis. 228, 278 N.W. 527 (1938) 149

Jicha v. DILHR, 169 Wis. 2d 284, 292-3, 485 NW 2d, 256 (1992) 152 *Just v. Marinette County, 56 Wis. 2d 7,* 201 N.W.2d 761 (1972) 17, 29, 46 Kahn v. McCormack, 99 Wis. 2d 382, 299 N.W.2d 279 (Ct. App. 1980) Kimberly & Clark Co. v. Hewitt, 75 Wis. 371, 44 N.W. 303 (1890) 151 Klingeisen v. DNR, 163 Wis. 2d 921, 472 N.W.2d 603 6, 17, 29, 20, 48, 69, 81 (Ct. App. 1991) Klinger v. Oneida County, 149 Wis. 2d 838, 440 N.W.2d 348 (1989) 153 Krueger v. Mitchell, 112 Wis. 2d 88, 332 N.W.2d 733 (1983) 149 Lac Courte Oreilles Band v. Voight, 700 F.2d 341 (7th Cir. 1983) 33 Lac Courte Oreilles Bandof Indians v. Wisconsin, 740 F. Supp. 1400 (W.D. Wis. 1990) 18, 33 Lepper v. Wisconsin Sugar Co., 146 Wis. 494, 128 N.W. 54 (1911) 108 Lessard v. Stram, 62 Wis. 112, 22 N.W. 284 (1885) Lucas v. South Carolina Coastal Council, 505 U.S. \_\_\_\_, 120 L.Ed. 2d 798 (1992) 29 M&I Marshall Bank v. Somers, 141 Wis. 2d 271, 414 N.W.2d 824 (1987) 29 Malco, Inc. v. Midwest Aluminum Sales, Inc. 14 Wis. 2d 57, 109 N.W.2d 516 (1961) 151 Mayer v. Grueber, 29 Wis. 2d 168, 138 N.W.2d 197 (1965) 6, 19, 20, 81 McCarthy v. Murphy, 119 Wis. 159, 96 N.W. 531 (1903) 66 Mendota Club v. Anderson, 101 Wis. 479, 78 N.W. 185 (1899) 20 Menzer v. Village of Elkhart Lake, 51 Wis. 2d 70, 186 N.W.2d 290 (1971) 20 Metropolitan Greyhound Management Corp. v. Wisconsin Racing Bd., 157 Wis. 2d 678, 460 N.W.2d 802 (Ct. App. 1990)

66 N.W. 713 (1896)

Middlestadt v. Waupaca Starch and Potato Co., 93 Wis. 1,

149, 151

Milwaukee Metro. Sewerage Dist. v. DNR, 126 Wis. 2d 63, 375 N.W.2d 648 (1985) 151

Mitchell Realty Co. v. City of West Allis, 184 Wis. 352, 199 N.W. 890 (1924) 150

Mueller Real Estate & Investment Co. v. Cohen, 158 Wis. 461, 149 N.W. 154 (1914) 150

Muench v. PSC, 261 Wis. 492, 53 N.W.2d 514 (1952) 17, 18, 30

Munninghoff v. Wisconsin Conservation Comm'n, 255 Wis. 252, 38 N.W.2d 712 (1949) 11, 18

Nebbia v. New York, 291 U.S. 502 (1934) 29

Ne-pee-nauk Club v. Wilson, 96 Wis. 290, 71 N.W. 661 (1897) 6

Nicolai v. Wilkins, 104 Wis. 580, 80 N.W. 939 (1899) 151

Nodell Inv. Corp. v. City of Glendale, 78 Wis. 2d 416, 254 N.W.2d 310 (1977) 153

Noranda Exploration, Inc. v. Ostrom, 113 Wis. 2d 612, 335 N.W.2d 596 (1983) 29

Northern Pine Land Co. v. Bigelow, 84 Wis. 157, 54 N.W. 496 (1893) 18, 66

Nosek v. Stryker, 103 Wis. 2d 633, 309 N.W.2d 868 (Ct. App. 1981) 67, 149, 150

Novak v. Town of Agenda, 44 Wis. 2d 644, 172 N.W.2d 38 (1969) 91

O'Connor v. Corps of Engineers, 801 F. Supp. 185 (N.D. Ind. 1992) 136

Olsen v. Merrill, 42 Wis. 203 (1877) 7

Omernick v. State, 64 Wis 2d 6, 218 N.W.2d 734 (1974) 69, 152

Omernick v. Department of Natural Resources, 71 Wis. 2d 370, 238 N.W.2d 114 (1976) 69

Oneida County v. Converse, 180 Wis. 2d 120, 508 N.W.2d 416 (1993) 48

Otte v. DNR, 142 Wis. 2d 222, 418 N.W.2d 16 (Ct. App. 1987) 82

Perpignani v. Vonasek, 139 Wis. 2d 695, 408 N.W.2d 1 (1987) 8

*Prahl v. Brosamle,* 98 Wis. 2d 130, 295 N.W.2d 768 (Ct. App. 1980) 150

Priewe v. Wisconsin State Land & Improvement Co., 93 Wis. 534, 67 N.W. 918 (1896) 18, 20, 21, 150

R. W. Docks and Slips v. Department of Natural Resources, 145 Wis. 2d 854, 429 N.W.2d 86 (Ct. App. 1988) 69

Reuter v. Dep't of Natural Resources, 43 Wis. 2d 272, 168 N.W.2d 860 (1969) 47

Rondesvedt v. Running, 19 Wis. 2d 614, 121 N.W.2d 1 (1963) 67

Save Our Community v. U.S. Environmental Protection Agency, 971 F.2d 1155 (5th Cir. 1992) 66

Scheuber v. Held, 47 Wis. 340, 2 N.W. 779 (1879) 81

Schroeder v. City of Clintonville, 90 Wis. 2d 457, 280 N.W.2d 166 (1979) 30

Sheldon v. Rockwell, 9 Wis. 166 (1859) 151

Slauson v. Goodrich Transportation Co., 94 Wis. 642, 69 N.W. 990 (1897) 8

Smith v. Youmans, 96 Wis. 103, 70 N.W. 1115 (1897) 149

Snyder v. Waukesha County Zoning Board of Adjustment, 74 Wis. 2d 468, 247 N.W. 2d 98 (1976) 153

Sohns v. Jensen, 11 Wis. 2d 449, 105 N.W.2d 818 (1960) 149

Sokaogon Chippewa Community v. Exxon Corp., 2F.3d 219 (7th Cir. 1993) 33

Soo Line R. Co. v. Office of Comm. of Transp., 170 Wis. 2d 543, 489 N.W.2d 672 (Ct. App. 1992) 150

St. Francis Savings & Loan Association v. Hearthside Homes, Inc., 65 Wis. 2d 74, 221 N.W.2d 840 (1974) 149

State ex rel. Brookside Poultry Farms, Inc. v. Jefferson County Board of Adjustment, 131 Wis. 2d 101, 388 N.W.2d 593 (1986) 153

State ex rel. Chain O'Lakes Protective Ass'n v. Moses 53 Wis. 2d 579, 193 N.W.2d 708 (1972) 18, 19, 69

State ex rel. LaFollette v. Reuter, 33 Wis. 2d 384, 147 N.W.2d 304 (1967) 29

State ex rel. Martin v. City of Juneau, 238 Wis. 564, 300 N.W. 187 (1941) 29

State ex rel. Priegel v. Northern States Power Co., 242 Wis. 345, 8 N.W.2d 350 (1943) 83

State ex rel Town of Delavan v. Circuit Court for Walworth County, 167 Wis. 2d 719, 482 N.W. 899 (1992) State of Utah By & Through Div. of Parks v. Marsh, 740 F.2d 799 (10th Cir. 1984) State v. Bleck, 114 Wis. 2d 454, 338 N.W.2d 492 (1983) 7, 8, 18, 68 State v. Deetz, 66 Wis. 2d 1, 224 N.W.2d 407 (1974) 85, 90, 149 State v. Dwyer, 91 Wis. 2d 440, 283 N.W.2d 448 (Ct. App. 1979) 68,91 State v. Halverson, 130 Wis. 2d 300, 387 N.W.2d 124 (1986) 105 State v. Interstate Blood Bank, Inc., 65 Wis. 2d 482, 222 N.W.2d 912 (1974) 29 State v. Lamping, 36 Wis. 2d 328, 153 N.W.2d 23 (1967) 7 State v. Mauthe, 123 Wis. 2d 288, 366 N.W.2d 871 (1985) 116, 121 State v. McFarren, 62 Wis. 2d 492, 215 N.W.2d 459 (1974) 8 State v. Michels Pipeline Construction, Inc., 63 Wis. 2d 278, 217 N.W.2d 339 (1974) 7, 90, 118, 110, 149 State v. Ozaukee County Board of Adjustment, 152 Wis. 2d 552, 449 N.W.2d 47 (Ct. App. 1989) 48 State v. PSC, 275 Wis. 112, 81 N.W.2d 71 (1957) 21 State v. Sensenbrenner, 262 Wis. 118, 53 N.W.2d 773 (1952) 91 State v. Trudeau, 139 Wis. 2d 91, 408 N.W.2d 337 (1987) 48, 17, 20, 21, 48 State v. Village of Lake Delton, 93 Wis. 2d 78, 286 N.W.2d 622 (Ct. App. 1979) State v. Zawistowski, 95 Wis. 2d 250, 290 N.W.2d 303 (1980) Steiger v. Nowakowski, 67 Wis. 2d 355, 227 N.W.2d 104 (1975) 150 Stoesser v. Shore Drive Partnership, 172 Wis. 2d 660, 494 N.W.2d 204 (1993) 19, 47, 67 Swanson v. United States, 789 F.2d 1368 (9th Cir. 1986) 66, 134 Tenpas v. DNR, 148 Wis. 2d 579, 436 N.W.2d 297 (1989) 80 Thomas v. Ashland, Siskiwit & Iron River Logging Railway,

67

122 Wis. 519, 100 N.W. 993 (1904)

Thomson v. Public Service Commission, 241 Wis. 243, 5 N.W.2d 769 (1942) 6, 90

Thurs Box Co. v. Marathon Co., 233 Wis. 387, 289 N.W. 691 (1940)

Tiedeman v. Middleton, 25 Wis. 2d 443, 130 N.W.2d 783 (1964) 82

Town of Ashwaubenon v. Public Service Commission, 22 Wis. 2d 38, 126 N.W.2d 567 (1964) 8

*Town of Delavan v. City of Delavan,* 160 Wis. 2d 403, 466 N.W.2d 227 (Ct. App. 1991) 152

*Town of Hudson v. Board of Adjustment*, 158 Wis. 2d 263, 461 N.W.2d 827 (Ct. App. 1990) 47, 153

Town of Salem v. Kenosha County, 57 Wis. 2d 432, 204 N.W.2d 467 (1973) 46

*Union Falls Power Co. v. Marinette Co.,* 238 Wis. 134, 298 N.W. 598 (1941) 81

United States v. Bouchard, 464 F.Supp. 1316 (W.D. Wis. 1978) 27

United States v. Butler, 297 U.S. 1 (1936) 32

*United States v. Gerlach Live Stock Company,* 339 U.S. 725 (1950) 32

*United States v. Riverside Bayview Homes,* 474 U.S. 121, 88 L. Ed. 2d 419, 106 S. Ct. 455 (1985) 66, 136

Village of Menomonee Falls v. DNR, 140 Wis. 2d 579, 412 N.W.2d 505 (Ct. App. 1987) 7, 8, 31

Village of Oconomowoc Lake v. Dayton Hudson Corp., 24 F. 3rd, 962 (7th Cir 1994) 104, 153

Village of Pewaukee v. Savoy, 103 Wis. 271, 79 N.W. 436 (1899), 81

Virginia v. Tennessee, 148 U.S. 537 (1893) 32

W.H. Pugh Coal Co. v. State, 105 Wis. 2d 123, 312 N.W.2d 856 (Ct. App. 1981) 16, 21, 149

Waste Management v. DNR, 128 Wis. 2d 59, 381 N.W.2d 318 (1986)

Waste Management v. DNR, 144 Wis. 2d 499, 424 N.W.2d 685 (1988) 151, 152

*Watters v. National Drive-In,* 266 Wis. 432, 63 N.W.2d 708 (1954) 90

Weaver v. Knudson, 23 Wis. 2d 426, 127 N.W.2d 217 (1964)	18
West Bend Educ. Ass'n. v. WERC, 121 Wis. 2d 1, 357 N.W. 2d 534 (1984) 152	
Whipp v. Iverson, 43 Wis. 2d 166, 168 N.W.2d 201 (1969)	150
White v. Benkowski, 37 Wis. 2d 285, 155 N.W.2d 74 (1967)	151
Willow River Club v. Wade, 100 Wis. 86, 76 N.W. 273 (1898)	18
Wisconsin Power & Light Co. v. Public Service Commission, 5 Wis. 2d 167, 92 N.W.2d 241 (1958) 83	
Wisconsin's Environmental Decade, Inc. v. DNR, 85 Wis. 2d 518, 271 N.W.2d 69 (1978) 29, 30, 31, 71, 152	
Wisconsin's Environmental Decade, Inc. v. Public Service Commission, 69 Wis. 2d 1, 230 N.W. 2d 243 (1975) 152	
Zinn v. State, 112 Wis. 2d 417, 334 N.W.2d 67 (1983) 8	

# Index of Statutes and Regulations

#### **Wisconsin Statutes**

Wis. Stat. ch. 26 146 Wis. Stat. ch. 27 146 Wis. Stat. ch. 28 146 Wis. Stat. ch. 29 146

Wis. Stat. ch. 30 24, 29, 36, 38, 39, 51, 52, 53, 58, 61, 62, 68, 72, 126, 132, 140, 147

Wis. Stat. ch. 31 29, 74, 78, 80, 132, 146

Wis. Stat. ch. 33 25, 50

Wis. Stat. ch. 60 25, 31

Wis. Stat. ch. 61 31

Wis. Stat. ch. 62 31

Wis. Stat. ch. 66 25

Wis. Stat. ch. 68 145

Wis. Stat. ch. 88 25, 29, 84, 86, 87, 88

Wis. Stat. ch. 92 108

Wis. Stat. ch. 144 29, 126, 132

Wis. Stat. ch. 147 29, 93, 104, 126, 132, 147

Wis. Stat. ch. 160 118, 112, 119

Wis. Stat. ch. 162 119

Wis. Stat. ch. 227 143, 145,

Wis. Stat. ch. 709 149

Wis. Stat. ch. 841 149

Wis. Stat. ch. 893 149

Wis. Stat. §13.097 21

Wis. Stat. §14.78 32

Wis. Stat. §14.84 32

Wis. Stat. §23.09 18

Wis. Stat. §23.32(1) 7, 134

Wis. Stat. §23.50 154

Wis. Stat. §29.01 68

Wis. Stat. §29.29 154

Wis. Stat. §29.33 70

Wis. Stat. §29.34 71

Wis. Stat. §29.415 70

Wis. Stat. §29.51 70

Wis. Stat. §29.513 70

Wis. Stat. §29.52 70

Wis. Stat. §29.535 70

Wis. Stat. §29.536 64

Wis. Stat. §30.01 48, 66, 68

Wis. Stat. §30.02 47

Wis. Stat. §30.10 3, 20

Wis. Stat. §30.11 5, 8

Wis. Stat. §30.12 40, 47, 48, 53, 54, 56, 57, 58, 68

Wis. Stat. §30.121 48

Wis. Stat. §30.123 58

Wis. Stat. §30.124 71

Wis. Stat. §30.125 71

Wis. Stat. §30.126 57, 68

Wis. Stat. §30.13 47, 57, 66

Wis. Stat. §30.131 13, 67

Wis. Stat. §30.133 12, 19, 47, 67

Wis. Stat. §30.14 149

Wis. Stat. §30.15

Wis. Stat. §30.18 61, 62, 69, 70, 76

Wis. Stat. §30.19 14, 39, 40, 47, 60, 69, 76, 86, 91

Wis. Stat. §30.195	59	Wis. Stat. §33.457	119
Wis. Stat. §30.20 40, 59, 60, 68,	01	Wis. Stat. §59.92	119
Wis. Stat. §30.206	47	Wis. Stat. §59.97 31, 47, 152, 15	53
Wis. Stat. §30.294	150	Wis. Stat. §59.971	,,,
Wis. Stat. §30.77	65, 70	8, 46, 137, 152	2
Wis. Stat. §30.78	65, 70	Wis. Stat. §59.99 47, 92, 152, 15	53
Wis. Stat. §30.81	65, 70	Wis. Stat. §60.10	31, 153
Wis. Stat. §31.01	79	Wis. Stat. §60.22	31, 153
Wis. Stat. §31.02		Wis. Stat. §60.61	119, 153
79, 82, 83		Wis. Stat. §60.62	31. 153
Wis. Stat. §31.05	79, 81	Wis. Stat. §60.625	137
Wis. Stat. §31.06	79, 83	Wis. Stat. §60.77	65, 90
Wis. Stat. §31.07	79	Wis. Stat. §61.35	31, 152
Wis. Stat. §31.08	79	Wis. Stat. §61.351	137
Wis. Stat. §31.12	79	Wis. Stat. §62.23	
Wis. Stat. §31.13	80	31, 119, 152, 1	153
Wis. Stat. §31.14	80	Wis. Stat. §62.231	137
Wis. Stat. §31.18	80	Wis. Stat. §66.119	65
Wis. Stat. §31.185	80, 82	Wis. Stat. §66.12	65
Wis. Stat. §31.187	87	Wis. Stat. §66.24	106
Wis. Stat. §31.19	83	Wis. Stat. § 68.02	153
Wis. Stat. §31.21	80, 81	Wis. Stat. § 68.03	153
Wis. Stat. §31.253	81	Wis. Stat. § 68.13	153
Wis. Stat. §31.26		Wis. Stat. §84.01(2	3) 80
Wis. Stat. §31.31	79	Wis. Stat. §87.30	48, 137
Wis. Stat. §31.33	80	Wis. Stat. §88.09	92
Wis. Stat. §31.385	82	Wis. Stat. §88.17	92
Wis. Stat. §33.03	65	Wis. Stat. §88.21	92
Wis. Stat. §33.11	65	Wis. Stat. §88.23	92
Wis. Stat. §33.22	65	Wis. Stat. §88.31	69, 91
Wis. Stat. §33.23	65	Wis. Stat. §88.35	92
Wis. Stat. §33.24	65	Wis. Stat. §88.54	92
Wis. Stat. §33.31	65	Wis. Stat. §88.87	91
Wis. Stat. §33.32	65	Wis. Stat. §88.90	91

Wis. Stat. §88.92	90, 91	Wis. Stat. §160.21	120
Wis. Stat. §88.94	90	Wis. Stat. §227.42	143
Wis. Stat. §92.105	108	Wis. Stat. §227.44	151
Wis. Stat. §94.26		Wis. Stat. §227.45	151
69, 80, 87	ρn	Wis. Stat. §227.46	151
U	80	Wis. Stat. §227.49	151
	71	Wis. Stat. §227.51	105, 151
Wis. Stat. §144.025 23. 69, 71, 118		Wis. Stat. §227.52	151
Wis. Stat. §144.026	62, 70	Wis. Stat. §227.53	151
Wis. Stat. §144.027	121	Wis. Stat. §227.57	152
Wis. Stat. §144.028		Wis. Stat. §227.58	152
Wis. Stat. §144.04 99, 106		Wis. Stat. §236.16 1, 18, 46	
Wis. Stat. §144.25		Wis. Stat. §893.28	81
107, 108		Wis. Stat. §893.29	81
Wis. Stat. §144.26 24, 30, 46, 65, 7	70, 107	Wis. Stat. §§23.50-	23.85
Wis. Stat. §144.43	120	Wis. Stat. §§29.14-	29.174
Wis. Stat. §144.76	116, 121	Wis. Stat. §§33.28-	33.305
Wis. Stat. §144.975	154	Wis. Stat. §§66.20-	66.26
Wis. Stat. §147.01	104	Wis. Stat. §§66.88-	66.98
Wis. Stat. §147.015	104	Wis. Stat. §§66.955	5-66.97
Wis. Stat. §147.021	107		
Wis. Stat. §147.025	105		
Wis. Stat. §147.03	105		
Wis. Stat. §147.07	105		
Wis. Stat. §147.09	105		
Wis. Stat. §147.13	105		
Wis. Stat. §147.14	105		
Wis. Stat. §147.20	105, 151		
Wis. Stat. §147.23	154		
Wis. Stat. §147.26	106		
Wis. Stat. §160.05	119		
Wis. Stat. §160.13	119		
Wis. Stat. §160.15	119		

### Wisconsin Administrative Codes

IIIIIStiative			
les		Wis. Admin. Code ch. NR 216	107
Wis. Admin. Code ch. 116 48		Wis. Admin. Code ch. NR 220297	104, 106
Wis. Admin. Code ch. Ag 29	71	Wis. Admin. Code ch. NR 243	120
Wis. Admin. Code ch. ATCP 31	120	Wis. Admin. Code ch. NR 320	68
Wis. Admin. Code ch. ATCP 48	91, 92	Wis. Admin. Code ch. NR 324	68
Wis. Admin. Code ch. NR 2	151	Wis. Admin. Code ch. NR 326	48
Wis. Admin. Code ch. NR 5	70	Wis. Admin. Code ch. NR 333	79
Wis. Admin. Code ch. NR 20	70	Wis. Admin. Code ch. NR 335	82
Wis. Admin. Code ch. NR 21	70	Wis. Admin. Code ch. NR 340	68, 67
Wis. Admin. Code ch. NR 22	70	Wis. Admin. Code ch. NR 346	68
Wis. Admin. Code ch. NR 23	70	Wis. Admin. Code ch. NR 347	68
Wis. Admin. Code ch. NR 25	70	Wis. Admin. Code ch. NR 500	120
Wis. Admin. Code ch. NR 60	65	Wis. Admin. Code ch. NR 700	121
Wis. Admin. Code ch. NR 80	71	Wis. Admin. Code ch. NR 809	119
Wis. Admin. Code ch. NR 103	131–133	Wis. Admin. Code ch. NR 811	118, 119
Wis. Admin. Code ch. NR 105	104	Wis. Admin. Code ch.	110, 113
Wis. Admin. Code ch. NR 106	104	TRANS 401	107
Wis. Admin. Code ch. NR 108	106	Wis. Admin. Code §NR 1.01	70
Wis. Admin. Code ch. NR 109	119	Wis. Admin. Code §NR 1.02	6
Wis. Admin. Code ch. NR 110	106	Wis. Admin. Code §NR 1.95	136, 137
Wis. Admin. Code ch. NR 112	119	Wis. Admin. Code §NR 102.04	6
Wis. Admin. Code ch. NR 115	36,	Wis. Admin. Code §NR 102.11	105
37, 131	121	Wis. Admin. Code §NR 102.12	105
Wis. Admin. Code ch. NR 117	131	Wis. Admin. Code §NR 102.13	105
Wis. Admin. Code ch. NR 120	107	Wis. Admin. Code §NR 103.03	134
Wis. Admin. Code ch. NR 121	107	Wis. Admin. Code §NR 103.05	137
Wis. Admin. Code ch. NR 123	121	Wis. Admin. Code §NR 103.07	138
Wis. Admin. Code ch. NR 140 114, 116	113,	Wis. Admin. Code §NR 107.01	71
Wis. Admin. Code ch. NR 142	70	Wis. Admin. Code §NR 107.02	71
Wis. Admin. Code ch. NR 146	118	Wis. Admin. Code §NR 112.26	118
Wis. Admin. Code ch. NR 207	104	Wis. Admin. Code §NR 115.03	46, 134
		Wis. Admin. Code §NR 115.05	46, 49, 137

Wis. Admin. Code ch. NR 211

Wis. Admin. Code ch. NR 213

105

120

Wis. Admin. Code §NR 115.06	47	Wis. Admin. Code §NR 325.06	48
Wis. Admin. Code §NR 116.01	48	Wis. Admin. Code § NR 325.065	48
Wis. Admin. Code §NR 116.03	49	Wis. Admin. Code §NR 325.09	49
Wis. Admin. Code §NR 116.09	49	_	48
Wis. Admin. Code §NR 116.12	49	Wis. Admin. Code §NR 325.11	
Wis. Admin. Code §NR 116.13	49	Wis. Admin. Code §NR 325.12	48
Wis. Admin. Code §NR 116.15	49	Wis. Admin. Code §NR 326.04	67
Wis. Admin. Code §NR 116.16	49	Wis. Admin. Code §NR 326.05	67
Wis. Admin. Code §NR 116.22	48	Wis. Admin. Code § NR 326.055	48
Wis. Admin. Code §NR 117.03	134	Wis. Admin. Code §NR 326.06	149
Wis. Admin. Code §NR 117.05	137	Wis. Admin. Code §NR 326.07	67
Wis. Admin. Code §NR 120.08	107	Wis. Admin. Code §NR 340.02	47
Wis. Admin. Code §NR 120.10	107	Wis. Admin. Code §NR 809.03	119
Wis. Admin. Code §NR 132.06	137	Wis. Admin. Code §NR 809.04	119
Wis. Admin. Code §NR 140.10	119	Wis. Admin. Code §NR 811.02	119
Wis. Admin. Code §NR 140.22	121	Wis. Admin. Code §NR 811.16	119
Wis. Admin. Code §NR 140.24	121		
Wis. Admin. Code §NR 140.26	121		
Wis. Admin. Code §NR 140.28	119		
Wis. Admin. Code §NR 207.03	105		
Wis. Admin. Code §NR 211.20	106		
Wis. Admin. Code §NR 214.03	120		
Wis. Admin. Code §NR 214.08	120		
Wis. Admin. Code §NR 214.10	120		
Wis. Admin. Code §NR 214.11	120		
Wis. Admin. Code §NR 216.21	106		
Wis. Admin. Code §NR 299			
Wis. Admin. Code §NR 299.03	136		
Wis. Admin. Code §NR 299.04	136		
Wis. Admin. Code §NR 299.05	136		
Wis. Admin. Code §NR 322.04	47		
Wis. Admin. Code §NR 322.05	47		
Wis. Admin. Code §NR 322.06	68		
Wis. Admin. Code §NR 322.08	47		

#### Federal authorities

6 U.S.C. §715

16 U.S.C. § 791 81

16 U.S.C. § 797

16 U.S.C. § 3821 137

16 U.S.C. § 3822 137

33 C.F.R. pt. 321 80

33 C.F.R. pt. 322 65, 80

33 C.F.R. pt. 330 136, 137

33 C.F.R. §320.1 135

33 C.F.R. §320.4. 135

33 C.F.R. §323.2 134

33 C.F.R. §323.4 134, 136

33 C.F.R. §325.1 135

33 C.F.R. §325.2 135

33 C.F.R. §328.3 66, 134

33 C.F.R. §329.4 7

33 C.F.R. §330.2 136

33 U.S.C. §401 65, 80

33 U.S.C. §403 65, 80

33 U.S.C. §1251 32, 104

33 U.S.C. §1268 32

33 U.S.C. §1317 105

33 U.S.C. §1318 105

33 U.S.C. §1342 104, 105, 106

33 U.S.C. §1344 32, 66, 80, 134, 135, 136

33 U.S.C. §1362 104

33 U.S.C §1365, 153

40 C.F.R. pt. 141 119

40 C.F.R. pt. 403 32, 105

40 C.F.R. pts. 400-471

104, 106

40 C.F.R. §122.2 104

40 C.F.R. §122.26 106

40 C.F.R. §123.44 105

40 C.F.R. §230.10

134, 135

40 C.F.R. §230.3

42 U.S.C. §300 32, 119

42 U.S.C. §4001 48

42 U.S.C. §4012 49

42 U.S.C. §4022 49

 $\begin{tabular}{ll} \textbf{Author:} & Paul G. Kent is an attorney with the law firm of Dewitt, Ross and Stevens, S.C. in Madison, Wisconsin. \end{tabular}$ 

Issued in furtherance of Cooperative Extension work, Acts of May 8 and June 30, 1914, in cooperation with the U.S. Department of Agriculture, University of Wisconsin–Extension, Cooperative Extension. University of Wisconsin–Extension provides equal opportunities in employment and programming, including Title IX and ADA requirements. If you need this information in an alternative format, contact the UWEX Affirmative Action Office or call Extension Publications at (608)262-2655.

Cover illustration by Carol Watkins.

This publication is available from your Wisconsin county Extension office or from Cooperative Extension Publications, Rm. 245, 30 N. Murray St., Madison, WI 53715. Phone: (608)262-3346.

G3622 Wisconsin Water Law: A Guide to Water Rights and Regulations

I-06-95-2M-1500-E